# Declaration made under The Highways Act 1980 Section 31 (6)

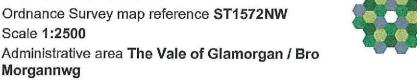
File Reference	S017
Description	Land known as Cottage Field, Michaelston-le-Pit
	315050 173020
(general location)	
Nearest Town/Village	Michaelston-le-Pit
Town/Community	Michaelston-le-Pit with Leckwith
Council	
Date of Statement and	01.07.2019
Мар	
Receipt of Statutory	28.06.2019
Declaration	

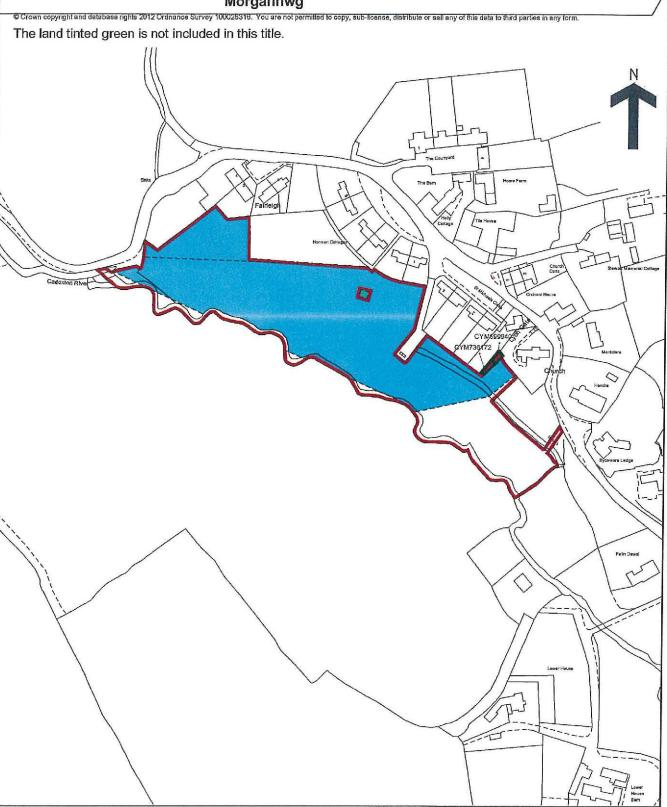
HM Land Registry Official copy of title plan

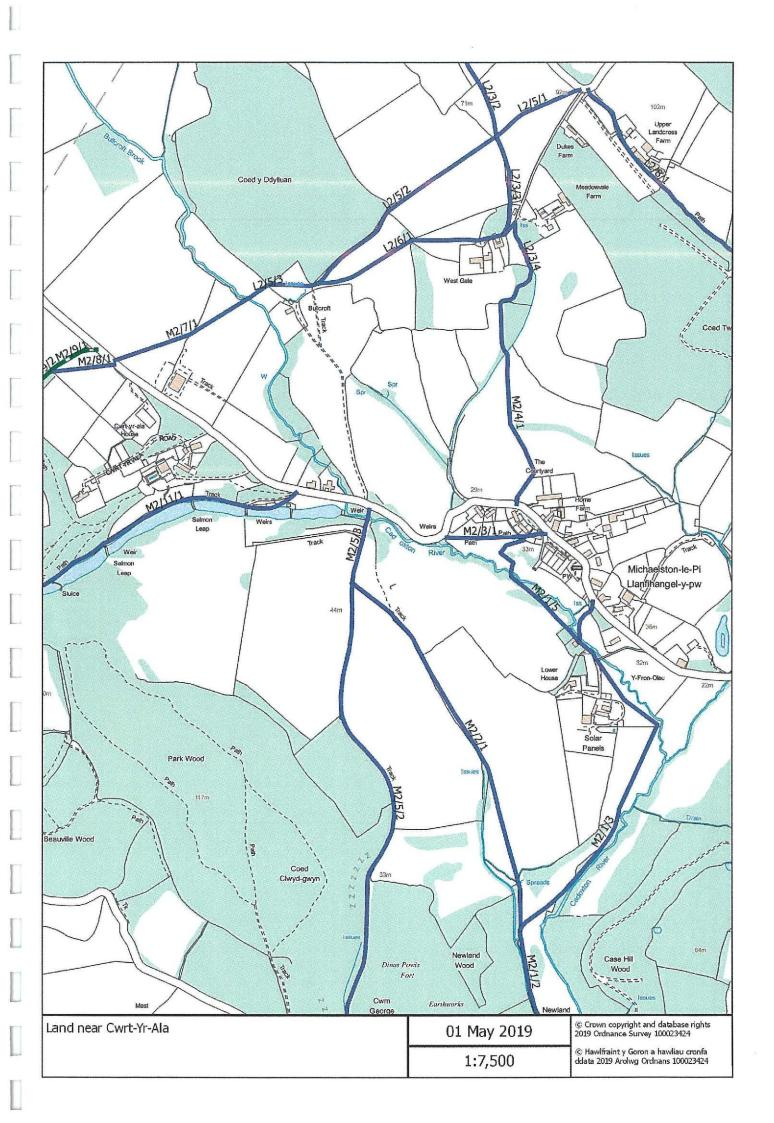
Title number CYM550176

Scale 1:2500

Morgannwg







### **DEPOSIT OF STATEMENT AND MAP**

### SECTION 31(6) OF THE HIGHWAYS ACT 1980

To Vale of Glamorgan Council

- Sandusky Remills Limited is and has been since 30 January 2012 the owner within the meaning of the above section of Highways Act 1980 of the land known as the Cottage Field Michaelston Le Pit Dinas Powys Vale of Glamorgan more particularly delineated on the map lettered A accompanying this statement and thereon edged red and registered under title number CYM550176.
- 2. The aforementioned land lies in the parish of Michaelston-le-Pit
- 3. Ways coloured green on the map numbered 1 accompanying this statement are public bridleways.
- 4. Ways coloured purple on the said map numbered 1 are public footpaths.
- 5. No other ways over the land have been dedicated as highways.
- 6. The deposit shall comprise this statement and accompanying maps.
- 7. I as a shareholder and director of SANDUSKY REMILLS LIMITED give this statement for and on behalf of Sandusky Remills Limited.

Signed (for and on behalf of	Landowner)	N.
Name (of Landowner)	SANDUSKY REMILLS LIMITED	)
Address		
Date 26/06/2019.	2019	
Signed (Witness)		

Name (of Witness)

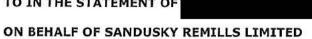
Address

Occupation

Self employed book keeper.

## THIS IS THE MAP LETTERED 'A' REFERRED

TO IN THE STATEMENT OF



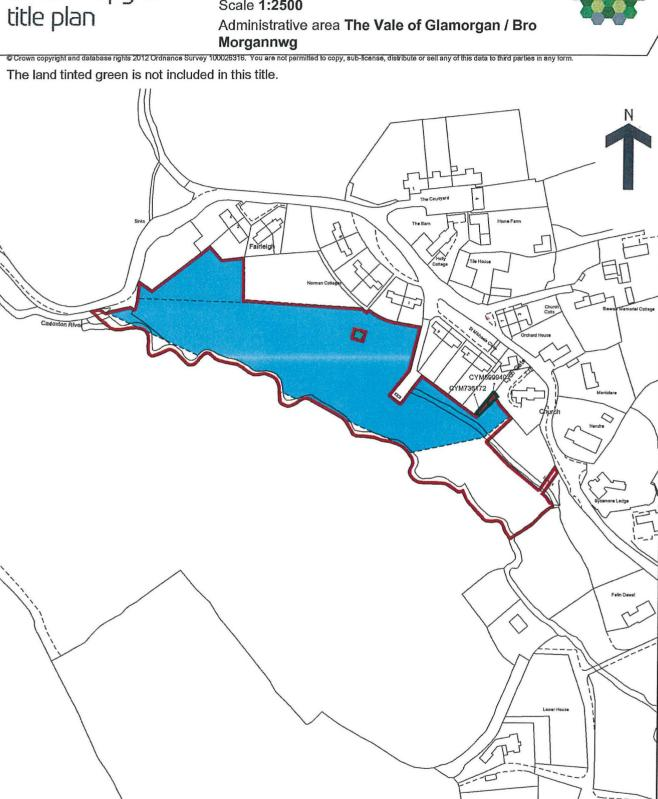


HM Land Registry Official copy of

Title number CYM550176

Ordnance Survey map reference ST1572NW

Scale 1:2500

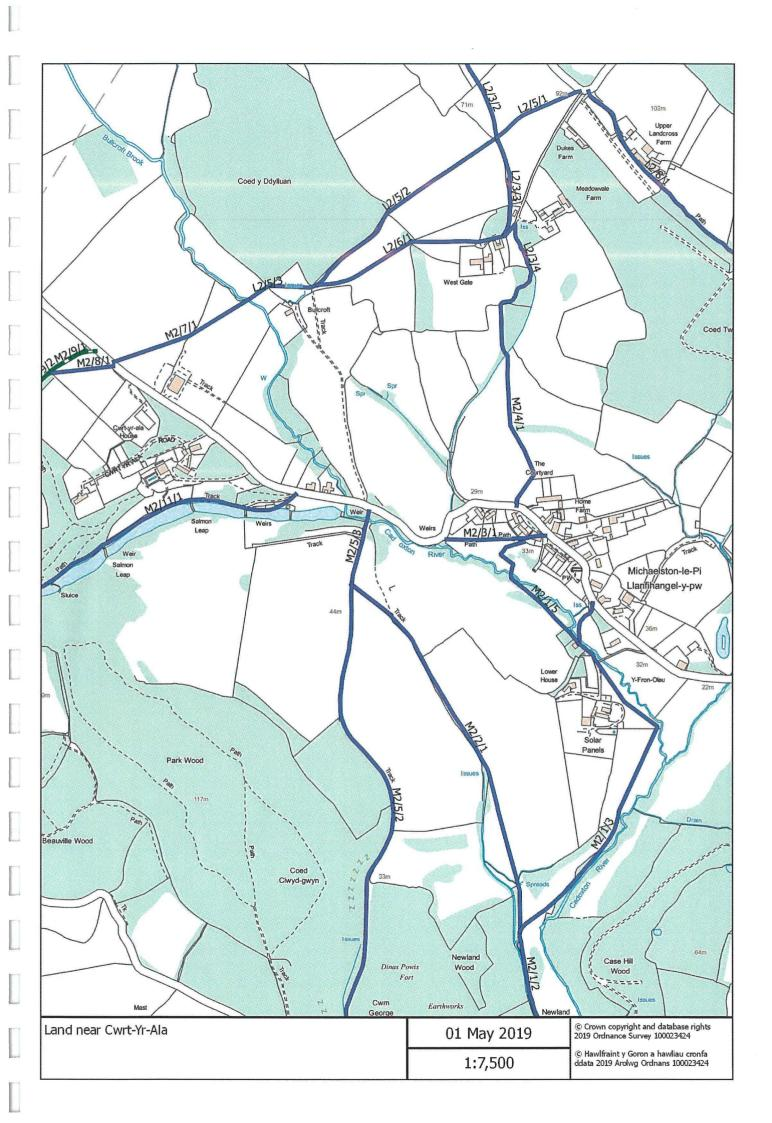


# THIS IS THE MAP NUMBERED 1 REFERRED TO IN THE

STATEMENT OF

ON BEHALF OF SANDUSKY REMILLS LIMITED





#### **DEPOSIT OF STATEMENT AND MAP**

### SECTION 31(6) OF THE HIGHWAYS ACT 1980

To Vale of Glamorgan Council

- 1. Sandusky Remills Limited is and has been since 30 January 2012 the owner within the meaning of the above section of Highways Act 1980 of the land known as the Cottage Field Michaelston Le Pit Dinas Powys Vale of Glamorgan more particularly delineated on the map lettered A accompanying this statement and thereon edged red and registered under title number CYM550176.
- 2. The aforementioned land lies in the parish of Michaelston-le-Pit
- Ways coloured green on the map numbered 1 accompanying this statement are public bridleways.
- 4. Ways coloured purple on the said map numbered 1 are public footpaths.
- 5. No other ways over the land have been dedicated as highways.
- 6. The deposit shall comprise this statement and accompanying maps.
- 7. I as a shareholder and director of SANDUSKY REMILLS LIMITED give this statement for and on behalf of Sandusky Remills Limited.

Signed (for and on behalf of L	andowner)	
		l
Name (of Landowner)	SANDUSKY REMILLS LIMITED	
Address		

Date 26/06/2019.

2019

Signed (Witness)



Occupation

Self employed book keeper.

THIS IS THE MAP LETTERED 'A' REFERRED

TO IN THE STATEMENT OF

ON BEHALF OF SANDUSKY REMILLS LIMITED



HM Land Registry Official copy of title plan

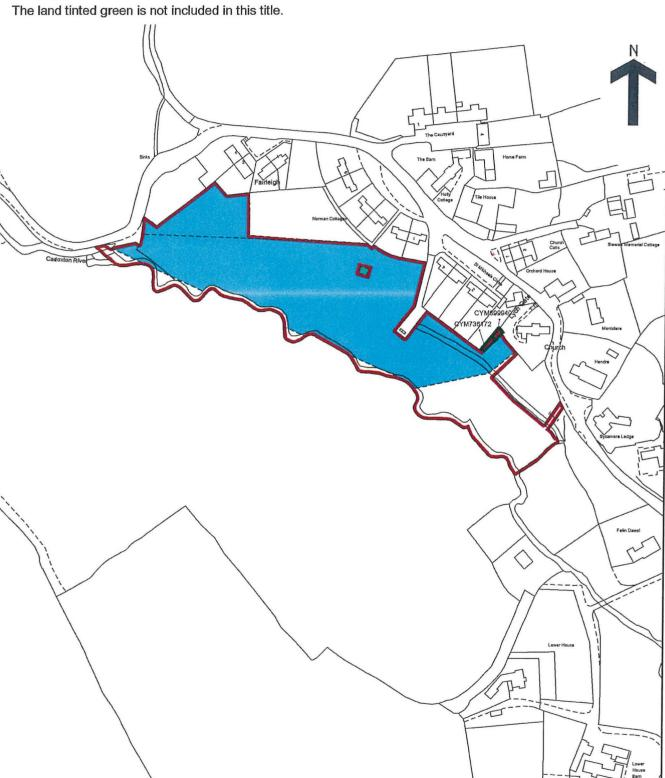
Title number CYM550176

Ordnance Survey map reference ST1572NW

Scale 1:2500

Administrative area The Vale of Glamorgan / Bro





### THIS IS THE MAP NUMBERED 1 REFERRED TO IN THE

### STATEMENT OF

ON BEHALF OF SANDUSKY REMILLS LIMITED



