

Vale of Glamorgan County Treasures

Barry



Heritage Lottery Fund Suite 5A, Hodge House, Guildhall Place, Cardiff, CF10 1DY



Directorate of Economic and Environmental Regeneration, Docks Office, Barry Dock, Vale of Glamorgan, CF63 4RT



Conservation and Design Team, Docks Office, Barry Dock, Vale of Glamorgan, CF63 4RT



CADW
Welsh Assembly Government
Plas Carew
Unit 5/7 Cefn Coed
Parc Nantgarw
Cardiff
CF15 7QQ



Barry Community Enterprise Centre Skomer Road, Barry CF62 9DA

Civic Trust for Wales

Civic Trust for Wales 3rd Floor, Empire House, Mount Stuart Square Cardiff CF10 5FN



The Penarth Society 3 Clive Place, Penarth, CF64 1AU

Vale of Glamorgan County Treasures

Foreword

For many years now the recording and protection afforded to the historic environment has been bound within the provisions of a number legislative Acts of Parliament. Indeed, the Vale of Glamorgan has over 100 Scheduled Ancient Monuments, over 700 Listed Buildings and 38 Conservation Areas that are afforded statutory protection by legislation.

However, this system of statutory recognition, by its nature, only takes account of items of exceptional significance. Often there are locally important buildings that although acknowledged not to be of 'national' or 'exceptional' importance, are considered key examples of vernacular architecture or buildings, which have an important local history. It is these buildings which are often the main contributors to local distinctiveness, but which have to date, remained un-surveyed and afforded little recognition or protection.

The original County Treasures project was published by the then South Glamorgan County Council in the late 1970's. It was conceived as a locally adopted inventory of 'special features' in the former County area.

However, as a result of local government restructuring, the changes to local authority boundaries, as well as changes in responsibilities and funding mechanisms the survey was never completed, and as a consequence was not comprehensive in its coverage.

In the three decades that have passed since the original survey was attempted, the loss of a number of local buildings and landmarks, and the redevelopment of unprotected sites make the County Treasures project as relevant today as it was then. This publication is the culmination of the efforts of many individuals and groups who have been generously giving of their knowledge, time and commitment over a nearly ten year period, and without whom the County Treasures project would never have been possible. To all those involved, I extend my heart felt thanks in recognition of a job well done.

We should be proud, therefore, that this version of the County Treasures survey is complete, robust and comprehensive. It is in another respect even more valuable than its predecessor, in that this Inventory has not been compiled by the local authority, but by the communities of the Vale themselves.

Each of the 27 community areas within the Vale were surveyed by a volunteer workforce of local people, teachers, history society members, local Councillors and other interested individuals, who gave willingly and freely of their time to reveal and record the very many items that could conceivably be of architectural and historic interest; and which, further to detailed scrutiny, research and qualification, were considered worthy of inclusion. This inventory, therefore, more than any other provides an account of what is considered of local importance by local people.

The complete Treasures Inventory contains some 1200 entries. It contains a schedule giving the name of each treasure, its description, its current means of statutory protection (where relevant), a grid reference, map and photograph.

This 2007 Inventory should not however be seen as a 'final product', and although it indeed provides an excellent account and record at a fixed point in time, it also provides a framework for future additions and amendments, as more or new buildings become apparent, new information or change occurs.

It is hoped that the Vale of Glamorgan County Treasures Inventory will serve several purposes:

- It will stimulate local, and wider interest, and promote care and maintenance of identified treasures.
- It will act as a valuable educational resource, perhaps allowing local schoolchildren to research locally as well as nationally significant events and buildings.
- It will ensure that treasures are fully regarded in the planning process where they are threatened by development pressures.
- It will stimulate protectionist policies within forthcoming development plans and perhaps the recognition of further areas for statutory designation.

The Vale of Glamorgan Council, Cadw, The Civic Trust for Wales, The Penarth Society, and The Vale Council for Voluntary Services have supported this project.

Every attempt has been made to ensure that this document is as accurate as possible. The survey was undertaken between 2002 and 2007.

All content is © copyright of the Vale of Glamorgan Council and all rights are reserved.

All maps are © Crown copyright and all rights are reserved. Published by the Vale of Glamorgan Council under Licence No. 100023424 2007.

Rhagair

Ers llawer o flynyddoedd bellach, mae'r gwaith o gofnodi ac amddiffyn yr amgylchedd hanesyddol yn cael ei reoli o dan amodau nifer o ddeddfau seneddol. Mae dros 100 o Henebion Rhestredig, dros 700 o Adeiladau Rhestredig a 38 o Ardaloedd Cadwraeth ym Mro Morgannwg sy'n cael eu hamddiffyn o dan y gyfraith yn y modd yma.

Serch hynny, mae'n anochel bod system fel hon sydd wedi'i seilio ar gydnabyddiaeth statudol, yn rhoi ystyriaeth i eitemau o bwysigrwydd eithriadol yn unig. Mae hynny'n golygu bod llawer o adeiladau lleol sydd, er nad oes ganddynt unrhyw statws cenedlaethol nac eithriadol, yn dal yn nodedig am eu pensaernïaeth frodorol neu'n bwysig i hanes yr ardal. Yn amlach na pheidio, dyma'r union adeiladau sy'n rhoi cymeriad i ardal er na ddaeth neb i'w hadolygu erioed ac nad oes ganddynt fawr o statws na chynlluniau ar gyfer eu gwarchod.

Hen Gyngor Sir De Morgannwg oedd yn gyfrifol am brosiect gwreiddiol Trysorau'r Sir a gyhoeddwyd ar ddiwedd y 1970au. Bwriad y prosiect oedd llunio rhestr leol o'r holl nodweddion arbennig rhwng ffiniau'r hen sir.

Serch hynny, bu ad-drefnu llywodraeth leol, newid ffiniau awdurdodau lleol a newid cyfrifoldebau staff a threfniadau nawdd yn rhwystr i'r gwaith, ac am na chafodd yr arolwg ei gwblhau erioed, mae'r rhestr yn bell o fod yn gyflawn.

Yn ystod y tri degawd ers cynnal yr arolwg gwreiddiol, mae nifer o adeiladau a nodweddion lleol amlwg wedi diflannu, a safleoedd diamddiffyn wedi'u datblygu, sy'n golygu bod y prosiect yn fwy perthnasol heddiw nag erioed. Ffrwyth ymdrech nifer o unigolion a grwpiau ymroddgar a fu'n rhoi'n hael o'u hamser a'u gwybodaeth am bron i ddeng mlynedd, yw'r cyhoeddiad hwn. Heb eu cymorth, ni fuasai'n bosibl cynnal prosiect Trysorau'r Sir o gwbl, a hoffwn ddiolch o galon i bawb am ddod i ben â'r gwaith mor dda.

Mae pob rheswm i ni fod yn falch o'r fersiwn cyflawn, cadarn a chynhwysfawr hwn o'r arolwg ar Drysorau'r Sir. Mae'n fwy gwerthfawr fyth na'r un flaenorol hefyd am mai cymunedau'r Fro eu hunain a fu'n ei lunio'n hytrach na'r awdurdod lleol.

Cafodd pob un o'r 27 cymuned yn y Fro ei hadolygu gan dîm gwirfoddol o bobl leol, athrawon, aelodau cymdeithasau hanesyddol, Cynghorwyr lleol a rhai eraill â diddordeb yn y maes. Rhoesant yn hael o'u hamser heb dâl er mwyn dod o hyd i'r holl eitemau a allai fod o ddiddordeb pensaernïol neu hanesyddol, a'u cofnodi. Cafodd y rhai teilwng eu hychwanegu at y rhestr ar ôl llawer o waith ymchwil ac archwilio manwl. Dyma'r rhestr felly sy'n adlewyrchu orau'r eitemau sydd o bwys gan bobl yn eu hardaloedd eu hunain.

Mae 1200 o eitemau i gyd ar y rhestr drysorau gyflawn. Mae pob cofnod yn cynnwys enw'r eitem, disgrifiad ohoni, y ddarpariaeth sydd ar gael o dan y gyfraith ar gyfer ei gwarchod (pan fo hynny'n berthnasol), cyfeirnod grid, map a llun.

Serch hynny, ni ddylid ystyried rhestr 2007 yn rhestr gyflawn o bell ffordd. Er ei bod yn adroddiad ardderchog ar y sefyllfa ar adeg benodol, mae'n bwysig ei gweld hefyd fel fframwaith ar gyfer addasu'r rhestr wrth i'r sefyllfa newid neu i adeiladau neu wybodaeth newydd ddod i'r golwg.

Rydym yn gobeithio y bydd rhestr Trysorau Sir Bro Morgannwg yn:

- ennyn diddordeb y gymuned leol a'r gymuned ehangach yn y trysorau hyn ac yn annog pobl i ofalu amdanynt a'u cadw mewn cyflwr da.
- helpu'n sylweddol gydag addysg plant ysgol drwy roi cyfle iddynt ymchwilio i ddigwyddiadau ac adeiladau sydd o bwys lleol yn ogystal â chenedlaethol.
- sicrhau bod pob ystyriaeth yn cael ei rhoi i'r trysorau wrth gynllunio pan fo perygl i waith datblygu amharu arnynt.
- atgyfnerthu'r polisïau gwarchod yn y cynlluniau datblygu nesaf a helpu i sicrhau bod mwy o ardaloedd yn cael eu dynodi'n statudol.

Mae Cyngor Bro Morgannwg, Cadw, Ymddiriedolaeth Ddinesig Cymru, Cymdeithas Penarth a Chyngor Gwasanaethau Gwirfoddol y Fro i gyd wedi cefnogi'r prosiect hwn..

Gwnaethpwyd pob ymgais i sicrhau bod y ddogfen hon yn fanwl gywir.

Mae pob map yn cael ei ddiogelu gan hawlfraint y Goron (H) a chedwir pob hawl. Cyhoeddwyd y ddogfen gan Gyngor Bro Morgannwg o dan Rif Trwyddedu 100023424 2007.

List of Contributors

Steering Group Ray Caple (Chairman)

Audrey Poole

Graham Robertson

Richard Cole Nick Lloyd Gareth Kiddie

Community Volunteer Correspondent

Barry Alun Thomas

Gerald Gracey-Cox

Peta Goodwin
Paul Goodwin

Colwinston Robert Gwyn Thomas

Cowbridge Stan Lane

Dinas Powys Dr.Peter Elmes

Betti Digby

Robin Digby

Ewenny Cllr.Guy Shackell

Cllr.Lyn Ware

Llancarfan John Gunson

Llandough Cllr.Michael Edwards

Cllr.Brian Hill

Llandow Robert Gwyn Thomas

LlanfairHilary ThomasLlanganRay CapleLlanmaesNigel WilliamsLlantwit MajorVivian Kelly

Lyn Rees

Michaelston-le-Pit Joanne Powell
Penarth Dr.Sam Romaya

Audrey Poole
Bill Simpson
Diana Mead
Mike Evans

Pendoylan Dr.Edward Coles

Dr.Lisa Coles

Penllyn Ray Caple

Brian Gillard Cathie Brooks

Ann Jarvis

Peterston-super-Ely Dennis Nottage

Mike Ponting

Rhoose Barry Atkinson St.Athan Barry Atkinson

St.Brides Major Cllr.Pat Bevan Morgan

Cllr.Kathleen Mepham
Cllr.Peter Mepham

St.Donats John Morgan
St.Georges & St.Brides Maureen Glover
St.Nicholas Wendy Lowe

Suzanne Palmer

Sully Cllr.Raymond Cox

Cllr.Janice Bolland

Welsh St.Donats Liam Ginn

Vicky Pearce

Wenvoe Stephen Jones

Wick Cllr.Philip Thomas

Pauline Thomas

Other contributors Lindsay Cuddy

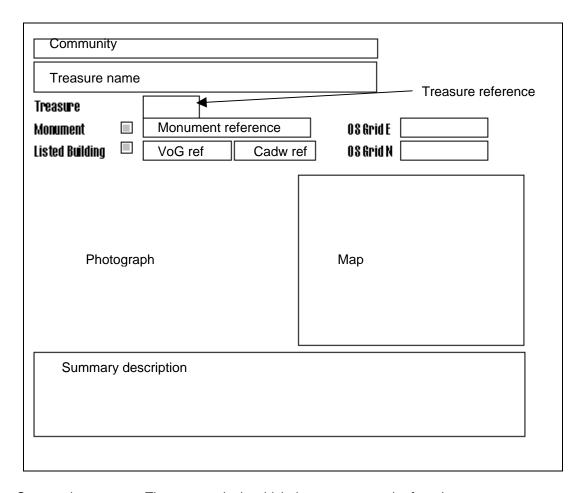
Sue Gell

Oliver Leonard Gareth Scott Bev Searle

Peter D J Thomas

Janet West Chris Williams

Explanation of entries



Community The community in which the treasure can be found

Treasure Name The name of the treasure. This is broken down to include the locality,

the street and the individual building where applicable.

Treasure Unique reference number for each treasure.

Reference

Monument Reference number given to scheduled monuments by Cadw.

Listed Building Reference numbers given to listed buildings by the Vale of Glamorgan

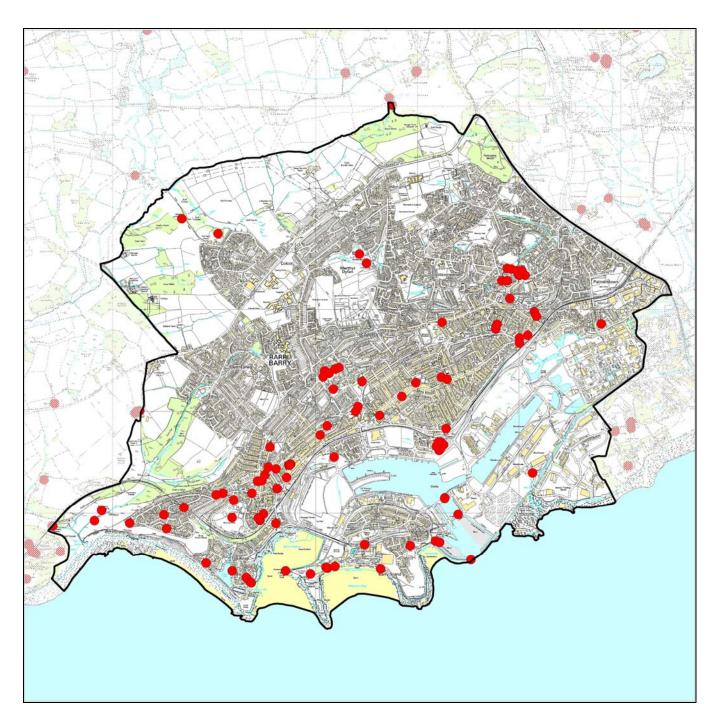
Council and Cadw.

OS Grid The eastings and northings of each treasure.

Photograph A photograph of each treasure.

Map A map of each treasure.

Summary A brief description of each treasure. Description

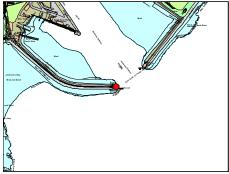


Barry



Barry						
Barry Dock - E	3reak	water and Lightho	ouse			
Treasure		1020				
Monument					OS Grid E	312524
Listed Building	✓	01.39.00		16838	OS Grid N	166540
		E				





Lighthouse dated 1889 of iron plate construction by Chance Bros of Birmingham. The gallery is supported on cast-iron brackets and features a trellis walkway with iron posts and tubular rails. A polygonal light stage has a domed roof with a weathervane over.

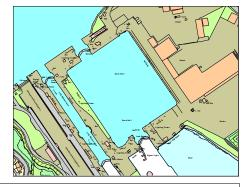
Barry	
Barry Dock - I Basin)	Oock Basin Walls (Also Known as Number 3
_	075

 Treasure
 975

 Monument
 □
 OS Grid E
 312299

 Listed Building
 ✓
 01.36.00
 3212
 OS Grid N
 166999

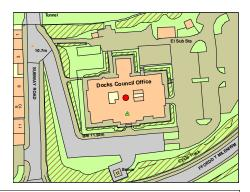




Covering approximately 7 acres the Basin (later No. 3 Dock) was opened in 1894 as the tidal entrance to No. 1 Dock. Walls are constructed of large snecked blocks of squared reddish stone; granite coping, dressings, and treads to steps down to water.

Barry								
Barry Dock - I Offices)	Dock (Office (Now	Vale of (Glamorgan	Council			
Treasure		992						
Monument					OS Gr	id E	312217	
Listed Ruilding	✓	01.27.00		13443	0S Gr	id N	167665	





The former Dock Offices is the truly iconic building of Barry and a powerful symbol of the town's inextricable link with its maritime past. Designed by Cardiff architect Arthur E. Bell it was built in 1898, the construction being supervised by the architect's father, James Bell the resident engineer of the Barry Railway Co. for use as their offices. Designed in a grand Neo-Baroque/Wrenaissance style the building has many fine external and internal features of note including; the well proportioned symmetrical elevations and tall stone clock tower. There are reported to be exactly 365 windows, one for each day of the year. Damaged by fire in 1984 much of the clock tower and upper storey roofs has to be rebuilt. It is a testimony to the restoration work that the building has lost none of its original grandeur.

Barry Dock - I	Dock	Office - Lamp St	andard 1		
Treasure		2176			
Monument				OS Grid E	312206
Listed Building	✓	01.28.01	13444	OS Grid N	167639



Barry



Six cast iron lamp standards manufactured by David King & Sons of Glasgow circa 1898. Design features art nouveau leaf-like detail to the top of the circular stem where the curved lamp brackets project.

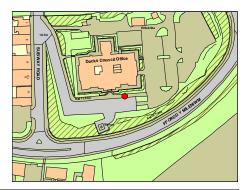
Barry	
Barry Dock - Dock Office - Lamp Standard 2	

2175 **Treasure Monument ✓**

01.28.02 15896 **OS Grid E** 312232 OS Grid N 167641



Listed Building



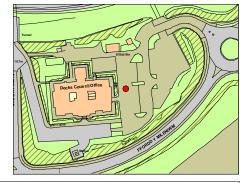
Six cast iron lamp standards manufactured by David King & Sons of Glasgow circa 1898. Design features art nouveau leaf-like detail to the top of the circular stem where the curved lamp brackets project.

Barry Barry Dock - Dock Office - Lamp Standard 3

2174 **Treasure Monument ~** 01.28.03 15897 **Listed Building**

312254 OS Grid E OS Grid N 167672





Six cast iron lamp standards manufactured by David King & Sons of Glasgow circa 1898. Design features art nouveau leaf-like detail to the top of the circular stem where the curved lamp brackets project.

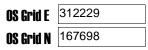
Barry					
Barry Dock - Dock Office - Lamp Standard 4					
Treasure	2173				

 Treasure
 2173

 Monument
 □

 Listed Building
 ✓

 01.28.04
 15898







Six cast iron lamp standards manufactured by David King & Sons of Glasgow circa 1898. Design features art nouveau leaf-like detail to the top of the circular stem where the curved lamp brackets project.

Barry Dock - Dock Office - Lamp Standard 5

 Treasure
 993

 Monument
 □
 OS Grid E
 312201

 Listed Building
 ✓
 01.28.05
 15899
 OS Grid N
 167695





Six cast iron lamp standards manufactured by David King & Sons of Glasgow circa 1898. Design features art nouveau leaf-like detail to the top of the circular stem where the curved lamp brackets project.

Barry	
Barry Dock - Dock Office - Lamp Standard 6	

Treasure 2177
Monument

 OS Grid E 312184 **OS Grid N** 167656





Six cast iron lamp standards manufactured by David King & Sons of Glasgow circa 1898. Design features art nouveau leaf-like detail to the top of the circular stem where the curved lamp brackets project.

Barry Dock - Dock Office - Pedestal and Statue of David

Davies

Trassure 994

 Treasure
 994

 Monument
 □

 Listed Building
 ✓

 01.29.00
 13445

OS Grid E 312211 **OS Grid N** 167613





Designed by Alfred Gilbert, sculptor, of London who was one of most important sculptors of his day (e.g. Eros, Piccadilly Circus, Duke of Clarence Tomb, Windsor). Standing figure of David Davies founded by George Broad and Sons, London. Figure is composed with left foot forward and studying plans of his dock and railway developments. Statue is sited on a square granite pedestal that is stepped out to a high base and broad cornice. Inscribed panels commemorate David Davies as the "Chief Promoter of the Barry Dock and Railway Company".

Barry	
Barry Dock - Forme Office	r Customs House and Mercantile Marine
Treasure	995





Large commercial building built between 1901 and 1910 in a Neo-Baroque style, architect unknown. Of two storeys with an attic and basement to the Dock View Road side. The building is constructed of red brick with Portland stone dressings a slate roof and brick chimney stacks.

Barry Dock - Lifeboat House

 Treasure
 1009

 Monument
 □

 Listed Building
 ✓

 01.35.00
 15894

 OS Grid E
 312175

 OS Grid N
 166725





Lifeboat house constructed circa 1901 of brick construction with brick features. Slipway of steel girders supported on groups of four iron columns with horizontal and diagonal cross ties.

Barry			
Barry Dock - Lifebo	at House Slipway		
Treasure	1010		
Monument		OS Grid E	312217
Listed Building 🔽	01.35.01	15895 OS Grid N	166714
		Life Brown & S	Shingle Bary Bary Acht Club
Slipway of steel gird cross ties.	lers supported on groups	of 4 iron columns with	horizontal and diagonal
Barry			
Barry Dock - North	Hydraulic Pumping Hous	е	
Treasure	1530		
Monument		OS Grid E	311100
Listed Building 🔽	01.34.00	13468 OS Grid N	167559

Built by Barry Docks and Railway Co. in the 1880's. Chimney in dark-blue engineering brick, this pumping station was one of a series used to provide hydraulic power for the Dock's lock gates.

Barry						
Barry Dock -	Sliding	Bridge - C	perators Ca	bin		
Treasure		1019				
Monument		L			OS Grid E	312266

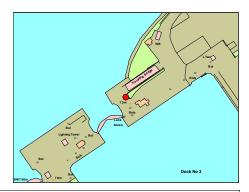
16837



~

Listed Building

01.38.00



OS Grid N 167146

Operators hut probably contemporary with bridge (1889). In form of standard pattern wooden Barry Railway signal box.

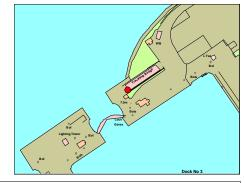
Barry Dock - Sliding Bridge at North Entrance to Basin

 Treasure
 1018

 Monument
 □
 OS Grid E
 312267

 Listed Building
 ✓
 01.37.00
 16562
 OS Grid N
 167153





Bridge constructed of riveted metal plates believed to be the only major example in Wales of a hydraulic powered sliding bridge still in working order.

Barry						
Barry Garden S	ıburb Tunnel					
Treasure	19	1				
Monument				OS Grid E	309700	
Listed Building				OS Grid N	167055	
	A Company of the Comp			BOON AND AND AND AND AND AND AND AND AND AN	AVE. CO. SUP	3
	diameter of th	ne tunnel is just	over 8m. Tv	vo standaro	ca, is approximat d gauge railway tr	
Barry						
Barry Island - Fr	iars Point Ho	use				
Treasure	996	6				
Monument				OS Grid E	310944	
Lietod Ruilding	01.31.00		13455	N Crid N	166399	





In 1858 Francis Crawshay built the 'Marine Hotel', now Friars Point House, 'for the more select Victorian visitor'. The building was bought 1873 by J D Traherne who enlarged the house, and renamed it the Pier Hotel. The Traherne's additions were later demolished by Lord Windsor who took over house in 1894, and renamed it Friars Point House. The house was remodelled in an Arts & Crafts Jacobethan style circa 1900 by Sir William Graham, especially the interior. In 1911 he made further improvements to grounds.

Barry						
Barry Island -	Friars	Point House - 0	Gates and	d Gate Piers	3	
Treasure		997				
Monument					OS Grid E	311115
Listed Building	✓	01.32.00		13456	OS Grid N	166458
Tall rusticated	stone	e gate piers with	cornices	and plinth. I	Probably en	rected 1890.
Barry						
Barry Island -	Friars	Point House - I	odge			
Treasure		998				
Monument					OS Grid E	311097
Listed Building	✓	01.33.00		13457	OS Grid N	166464
				+ 8.0m	gran Te	neis Courts





Single-storey lodge with pebbledash elevations, painted quoins and rubble plinth. Hipped slate roof. Probably erected by Lord Windsor at the time when he laid out the grounds and carried out alterations to Friars Point House.

Barry					
Barry Island F	Railwa	y Heritage Centre			
Treasure		199			
Monument				OS Grid E	311477
Listed Building				OS Grid N	166691
	to the	railway that is certified to a Hood Road freight shed had.			
Barry Barry Island S	Shelter	- Eastern			
Treasure Monument Listed Building		2475		OS Grid E OS Grid N	311635 166449
Early C20 she	lter bu	ilt at the same time as the	e sea wall and	d promen	ade.

Barry			
Barry Island Shelter -	Western		
Treasure	2474		
Monument \Box		OS Grid E	311184
Listed Building $\ \Box$		OS Grid N	166474

Early C20 shelter built at the same time as the sea wall and promenade.

Barry					
Barry Road	Jenne	r Park Scho	ol		
Treasure		1513			
Monument				OS Grid E	312240
Listed Building				OS Grid N	168872





Built as Hannah Street Board School. Dated 1899. by Jones, Richards & Budgen. An enterprising design, in an early C17 Netherlands-esque style, executed in red brick with bath stone bands and voussoirs. North facing range of two storeys. Across the playground the single-storey infants' school, yet more playful in design.

Barry						
Broad Street - Barry Hotel						
Treasure		1000				
Monument				OS Grid E	310710	
Listed Buildina	✓	01.08.00	15509	OS Grid N	167349	





Located near to the Barry Railway Station, this was once a thriving hotel built circa 1890. Constructed of brick with bathstone dressings the building dominates in the streetscape with its three storeys plus an attic and basement. The imposing nature of the building is further enhanced by a high polygonal corner bay featuring panelled piers and floral capitals. A good example of late C19 hotel architecture.

Barry						
Cadoc Cresce	ent - P	almerston	Learning	Community	Centre	
Treasure		1484				
Monument					OS Grid	E 313807
Listed Building					OS Grid	N 168857





Symmetrical red brick former school building featuring three gables to fron elevation. Swept head windows with brick voussoirs and keystones. Substantial chimney stacks. Freestone banding and detailing.

Barry						
Cadoxton - Church of St. Cadoc						
Treasure		976				
Monument				OS Grid E	312990	
Listed Buildina	✓	01.21.00	1317	5 OS Grid I	169345	





There has been a church here since C12. The present building has C13 chancel, C15 nave and tower. Extensive Victorian restoration, including rebuilding of nave walls, 1885, by John Price Jones, architect, of Cardiff.

Barry

Cadoxton - Church of St. Cadoc - Cross in Churchyard

 Treasure
 1016

 Monument
 □
 OS Grid E
 312997

 Listed Building
 ✓
 01.22.00
 15901
 OS Grid N
 169337





Base of medieval cross restored as war memorial in1922 to a design by John Payne, sculptor, of Barry, supervised by Alfred Vivien architect.

Barry				
Cadoxton - Coldbr House	ook Road East - N	Number 1 - The	e Old School	
Treasure	986			
Monument \Box			OS Grid	1E 313057
Listed Building 🔽	01.25.00	1341	os Grid	j N 169335
			St Cador's Church St Cador's C	Cassy HII

Formerly the National School 'for the education of poor children in the parishes of Cadoxton and Merthyrdovan. Now a dwelling.

Cadoxton - Coldbrook Road West - Double Cottage

Treasure

Monument

OS Grid E

313026

Usted Building

OS Grid N

169383





Two-storey rendered cottage with slate roof dating from c. 1800

Barry	
Cadoxton - Coldi	brook Road West - Golden Grove
Tracouna	1413
Treasure Monument	
Monument Lighted Pullding	OS Grid E 312921 OS Grid N 169397
Listed Building	US GITH N 100007
	St Cader's Church
Barry	ing house of five windows, slate roof, end gables. Central door with portico.
Cadoxton - Coldi	brook Road West - The Bowers
Treasure Monument Listed Building	1412 OS Grid E 312874 OS Grid N 169395
Two storay come	ent rendered house, slate roof, modern windows, gabled porch, and
northern wing.	nt rendered house, state root, modern windows, gabled porch, and

Dorne		
Barry Cadoxton - Coldbr	rook Road West - Yew Tree	House
	1414	
Treasure Monument	1414	OS Grid E 312979
Monument Lioted Building		
Listed Building		OS Grid N 169385
		Casay HIII St Cador's Church William Brown Casay HIII Casay HIII Casay HIII
Barry Cadoxton - Cowbr	idge Street - Hatch Cottage	
Oudomor.		
Treasure	1420	
Monument Listed Building		OS Grid E 312829 OS Grid N 169283
		PADDOCK PLACE LITTLE HIII Ring William IV Now House Court New House Court
Two-storey pebble porch.	-dashed cottage, partly crea	m washed. Slate roof, three stacks, and

porch.

Barry	
Cadoxton - Cowbridge Street - Rock Cottages	
Treasure 1421	OS Grid E 312884
Monument	JO di la L
Listed Building U	OS Grid N 169283
	Little Hill COMBINION STREET COMBINION STREET
Two-storey cottage, rendered with slate roof. Of	C18 origin.
Barry	
Cadoxton School	
Treasure 1511	
Monument \Box	OS Grid E 312907
	JO GI IG E
Listed Building U	OS Grid N 169110





Built of coursed grey lias limestone walls, with red brick and bath stone the school dominates the skyline. The first school was built on the site in 1879 and accommodated 72 children. By 1887 it was enlarged to cater for 240 pupils, and by 1895 it was further enlarged to take in the influx of children of people engaged on the construction of the docks and the town.

Barry					
Cold Knap - C	Cold K	nap Park			
T		2454			
Treasure		2454			040404
Monument				OS Grid E	310121
Listed Building				OS Grid N	166411
		an park of the 1920s with			
promenade fro	om wh	advantage of its seasid ich there are fine views dscapes, Parks and Gar	of the shore a	nd Bristol	Channel. Listed Grade
Barry					
Cold Knap - C	Old Ro	cket Station			
Treasure Monument Listed Building	□	01.03.00	13402	OS Grid E OS Grid N	310354 166309
				Foat Shing Shing	A Cid Watch House Proof
Probably 1860	s. On	e storey; walls in snecke	ed stone. Slate	e gabled ro	oof.

Barry				
Cold Knap - R	Romar	n Ruins		
Treasure		1518		
Monument	✓	21/3483/GM419 (GLA)	OS Grid E	309918
Listed Building			OS Grid N	166507





Footings of a substantial Roman building constructed of local limestone and originally roofed with ceramic tiles, on a point overlooking the Bristol Channel and incongruously set amongst modern seaside development. Up to nineteen rooms surrounded a central courtyard. It is unknown whether the building was of more than one storey. An external veranda ran the length of the South West side. Construction began towards the end of the C3 but seems not to have been completed. This and other evidence for Roman activity suggests that the building may have been intended as a storehouse or as an official guesthouse, as part of maritime link between South Wales and South West England. It is thought that the building, if it was ever completed, was only in use for a short time before being stripped and demolished.

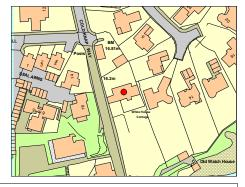
Barry			
Cold Knap - Whiteh	ouse Cottage (Cole	Farm)	
Treasure	983		
Monument	1	OS Crid F 310320	_

13400



01.01.00


Listed Building



166356

Cold Knap farmhouse (Cole Farm) originated in the late 16th century as a house well-built out of local stone, with a fireplace and chimney, but only a single room. It was enlarged by 1600, and is now the oldest surviving house in Barry.

Cold Knap Way - Watch Tower at Watch House Bay Treasure Monument Listed Building O1.02.00 13401 OS Grid N 166314 Towers house Sand						
Treasure Monument Listed Building O1.02.00 13401 OS Grid F 310363 OS Grid N 166314	Barry					
Monument Listed Building □ 01.02.00 □ 13401 □ S Grid E □ 310363 □ OS Grid N □ 166314 □ □ □ □ □ □ □ □ □ □ □ □ □ □ □ □ □ □ □	Cold Knap Way - W	/atch Tower at Wa	atch House Bay	У		
Listed Building 01.02.00 13401 0S Grid N 166314	Treasure	984				
Later Building Control of Match House Pool Shingle Shingle				OS Grid	310363	
Post post post post post post post post p	Listed Building 🔽	01.02.00	13401	OS Grid	166314	
Circa 1860. Built as a coastguard station. Two storey tower of lias rubble, battered at bacorbelled parapet.		a coastguard stat	tion. Two storey	s.3/houss Shingle	Rock	







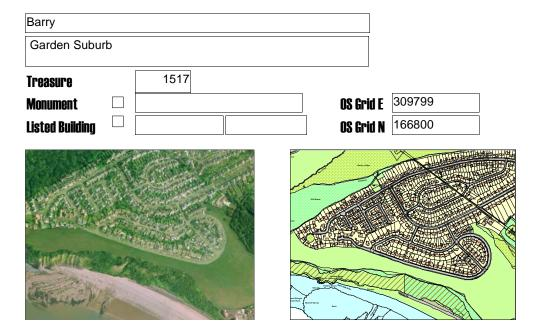
Welsh language school - formerly the Girls Grammar School, opened 16 September 1913 by Maj-Gen H.H. Lee. Red brick dressed with sandstone.

Barry							
Friars Road -	Rema	ains of St. Ba	aruch's Ch	napel			
Treasure		1408					
Monument	✓	21/06/11/G	M120 (GL	A)	OS Grid E	311927	
Listed Ruildina					NS Grid N	166679	





Ruins of small pilgrimage chapel of C12 - C14 origin. Said to be the site of the grave of a Celtic saint, thought to be an itinerant Irishman, Barruc alias Finbar, the patron saint of Cork. The remains consist of the chancel, nave and south porch. Priest's house or oratory adjoining chapel to the immediate North. Excavation shows that the building was built on the site of an older burial ground. The chapel was abandoned in the early 16th century and the ruins were gradually engulfed by sand dunes.



Garden suburb West of Romilly Park. Laid out in 1914 by T. Alwyn Lloyd in conjunction with Sir Raymond Unwin for Barry Garden Suburb Ltd, under the aegis of the Welsh Town Planning and Housing Trust. The houses were mostly planned in semi-detached pairs in a roughly concentric layout.

Barry						
Gladstone Ro	ad - C	Bladstone Pri	mary Scho	ool		
Treasure		1512				
Monument					OS Grid E	311453
Listed Buildina					OS Grid N	168290

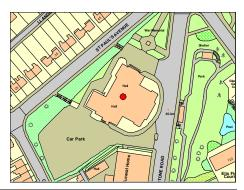




School designed by G.A. Birkenhead of Cardiff, opened in 1906. A symmetrical façade with a central domed lantern. Constructed of red Staffordshire brick with Forest of Dean stone dressing to windows & doors. The school was designed to accommodate 1204 boys & girls and cost £17,850.

Barry				
Gladstone Ro	ad - N	Memorial Hall		
Treasure		1510		
Monument			OS Grid E	311390
Listed Building			OS Grid N	167999





Severe cubic block in a Wren style, completed in 1932 to the designs of Major E.R. Hinchcliffe. Red brick and reconstituted Portland stone. The single storey annex is of 1966 by Alex Gordon & Partners.

Barry	
Gladstone Roa	d - Memorial Hall - Cenotaph
Tnooguno	1524

 Treasure
 1524

 Monument
 □

 Listed Building
 ✓

 01.10.00
 15887

OS Grid E 311413 **OS Grid N** 168047





War Memorial, located in front of the Memorial Hall. Unveiled November, 1932, design probably by E R Hinchcliff - Borough Surveyor. Reconstituted stone war memorial with inscriptions "In Proud Memory of the Men of Barry who Fell in the Great War, 1914-1918, 1939-1945", "For freedom".

Barry	
Harbour Road - Harbour Cottage	

Treasure 186

Monument OS Grid E 310617

Listed Building OS Grid N 167241





Cottage built by the Romilly Estate as the home for their harbour master. The building contained a horse stable and carriage house with living accommodation over them at the northern end. The original dwelling was also built with a well in the kitchen and a cellar. Constructed of local lias limestone with yellow brick quoins to all external corners. The windows and doorways all have yellow brick soldier headers and quoins. Said to be the last house built in Old Barry before the construction of the Barry Docks and the new town.

Barry			
High Street - High	Street School		
Treasure Monument Listed Building	1532	OS Grid	
Early C20 School.			
Barry			
High Street - Numb	per 69		
Treasure	1003		
Monument		OS Grid	
Listed Building 🔽	01.09.04	15888 OS Gri	167472
			Receipt to the state of the sta
Group of four shops	circa 1891. Three storey	, red brick with dres	sings in terracotta.

Barry					
High Street - Nu	mber 70				
Treasure	1004				
Monument			OS Grid E	310742	
Listed Building	01.09.03	15889	OS Grid N	167472	
				Recordly but the state of the s	an and an and an
Barry High Street - Nu	ps circa 1891. Three sto				
riigir otreet iva	11001 7 1				
Treasure	1005				
Monument			OS Grid E	310746	
Listed Building	01.09.03	15890	OS Grid N	167475	
	ALLOW: NO		Change B	oculty of the state of the stat	
Group of four sho	ps circa 1891. Three sto	orey, red brick v	with dressing	gs in terracotta.	

Barry						
High Street - I	Numb	oer 72				
Tnocouno		1006				
Treasure		1000		1		2750
Monument				OS Gri	OF 310	0750
Listed Building	✓	01.09.04	1589	¹ OS Gri	d N 167	7480





Group of four shops circa 1891. Three storey, red brick with dressings in terracotta.

Barry						
Holton Road	- Merc	hant Seama	ın Memoria	I		
Treasure		2476				
Monument					OS Grid E	311626
Listed Ruilding					NS Grid N	167961

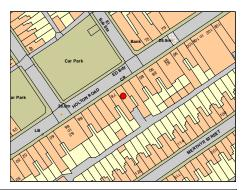




Commissioned in 1995 to commemorate local seamen who lost their lives during the two World Wars. The Monument Designed by Phillip Chatfield depicts a globe, capstone and shaft, with a plinth. The base illustrates the Merchant Navy Badge and records the names of men who lost their lives.

Barry								
Holton Road	- Num	bers 74 to	82 (ev	en numbers)			
Treasure		1445						
Monument					08	Grid E	311845	
Listed Buildina					08	Grid N	168147	

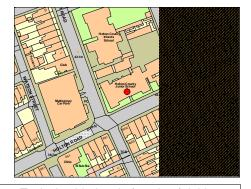




Shop fronts with offices over built 1891-2. Complete original shop front at No 80 (Howell) with curved double fronts, recessed doorway under timber fascia and end pilasters. Shop fronts retain slender colonnettes with art nouveau brackets and original coloured glazing.

Barry					
Holton Road -	Scho	ools			
Treasure		1514			
Monument				OS Grid E	312291
Listed Building				OS Grid N	168313





School built 1890-2 designed by Seward Thomas. Typical gabled main façade of rigid symmetry, the pilaster strips on the upper storey an unusually clear reminiscence of the London school idiom. Red brick sparingly dressed with red sand stone. The two-storey range for boys and girls faces the major road, the infants around the corner in Court Road. The School was reputed to be the largest school in Wales at that time, with a capacity for over 2,000 pupils.

Barry								
King Square - Town Hall"	Barr	y Municipal I	Building	s and Library	r "The			
Treasure		985						
Monument					OS Gri	dE 311	982	
Lietod Ruilding	✓	01.17.00		13404	Ne Cri	d N 168	280	





Former town hall and library constructed of red brick with bathstone dressings. Former library has bathstone frontispiece with entrance features including giant ionic columns. The clock tower has a copper dome with louvres. The entrance to the former public offices comprises a bathstone frontispiece with giant paired ionic columns, a cartouche in full relief with flanking female figures personifying Justice and a seated stone lion. The building follows a prize winning design by Charles E Hutchinson and E Harding Payne of 1902-03. The library was completed in 1906. Fully refurbished and extended 2005/06 as new library and offices for Vale of Glamorgan Council.

Barry						
Merthyr Dyfar	- Ch	urch of St. D	yfan a	nd St. Teilo		
Treasure		978				
Monument					OS Grid	E 311497
Listed Building	✓	01.30.00		1317	7 OS Grid	N 169456





Late medieval church with C13 nave and chancel, C16 West tower. Restoration work in 1857 added a porch and altered windows. Further restoration of tower was undertaken in 1909 and other parts of church in 1970s.

Barry						
Mount Pleasa	nt - B	aptist Churc	h			
Treasure		1534				
Monument					OS Grid E	312783
Listed Building					OS Grid N	168852





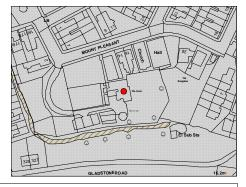
Mount Pleasant Baptist Church opened on 3rd March 1889. Prior to this the members had met in a room at Cadoxton Board School.

Barry			
Mount Pleasant - 0	Cadoxton Court		
Treasure	1017		
• • • • • • • • • • • • • • • • • • •		00 0!-4 5	212

 Monument
 □
 0S Grid E
 312769

 Listed Building
 ✓
 01.23.00
 15902
 OS Grid N
 168828





Two-storey house of circa 1873, for Rev John Hughes built on or near site of a late medieval manor house. Brown rubble with contrasting bathstone ashlars, slate roof and stone chimneys.

Barry		
Mount Pleasant -	Cadoxton Court - Dovecote	
Treasure	977	
Monument \Box	,	OS Grid E 312769

13176

01.24.00



Listed Building

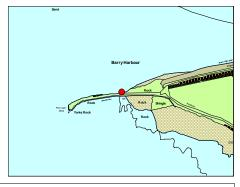


OS Grid N 168807

This is the largest and best preserved of the remaining medieval dovecotes in Glamorgan. Originating in the C13 it is constructed of stone rubble walls with a corbelled vaulted roof. The interior walls are lined with the remains of some 700 nesting holes.

Barry					
Old Harbour -	York	Breakwater			
Treasure		1562			
Monument				OS Grid E	310700
Listed Building				OS Grid N	166429





The breakwater from the "little island" was built in the late 19th century, and provides shelter for small vessels, many of which were displaced from the graving docks during the waterfront redevelopment.

Barry	
Old Village Road - Number 10 - Rose Cottage	

 Treasure
 979

 Monument
 □

 Listed Building
 ✓

 01.04.00
 13179

OS Grid E 310369 **OS Grid N** 167196





Built circa 1860 as estate cottage for workers on the Romilly Estate. Built as attempt to copy style of adjacent Jordan's Cottage an older house on village site (demolished circa 1971). The building was originally thatched with thatched porch.

Park Road - All Saints Church

 Treasure
 1007

 Monument
 □

 Listed Building
 ✓

 01.06.00
 15892

 OS Grid N
 167314





Large church designed by the prominent Cardiff architect Col E M Bruce Vaughan (1865-1919) in an eclectic gothic style. Built in two stages, the nave in 1908, chancel and tower in 1915. Imposing church tower is a feature with polygonal stair turret at its north east corner, castellated parapet, large louvered windows to the bell stage and a clock facing north. The church is listed as a notable large-scale example in a late Gothic Revival style.

Barry	
Park Road - Barry Castle	

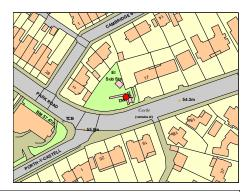
Treasure 980

 Monument
 ✓
 21/0610/GM135 (GLA)

 Listed Building
 ✓
 01.05.00
 13180

OS Grid E 310082 **OS Grid N** 167195





Known locally as 'Barry Castle' the building was in fact a fortified manor house originally established on the site in C12. The upstanding remains date from circa 1300 - 1350 and compromise a vaulted entrance gateway with provision for drawbridge and portcullis. The manor house would have consisted of three blocks arranged around a courtyard area. There is also evidence to suggest a first floor hall existed over a basement.

Park Road - St. Francis Millennium Centre

 Treasure
 195

 Monument
 OS Grid E
 310004

 Listed Building
 OS Grid N
 167162





Originally built as a church and known as St. Francis-on-the-Hill, Barry. The church was designed by architect Mr T. Alwyn Lloyd. The building became disused and fell into disrepair but was recently refurbished and extended as 'The Millennium Centre'. It is now used for community activities of all kinds.

Barry			
Polytechnic of W	ales (Former) - Caretaker's	s Cottage (Former)	
Treasure Monument	990	OS Gri	1F 311224
Listed Building	01.15.00	13417 OS Gri	4 L
	her and Wilson, architects nne style to street, offset r		f former Women's Training
Barry			
Polytechnic of W	ales (Former) - Chapel (Fo	ormer)	
Treasure Monument Listed Building	991	0 S Gri	
Chapel built circa	1930 in a Wrenaissance s	etyle with Art Deco de	Coll Dobgu Byu El Sub Sta Vale Resource Contre or People with a payical disability Attailling.

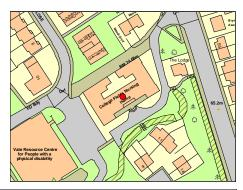
Barry
Polytechnic of Wales (Former) - College Fields Nursing Home

 Treasure
 988

 Monument
 OS Grid E
 311188

 Listed Building
 ✓
 01.13.00
 13415
 OS Grid N
 168412





Designed by Teather and Wilson, architects, of Cardiff in a Queen Anne style and built in 1913-14 as the eastern hostel of the Women's Training College. The building is three-storey of red brick construction with panelled brick pilasters, bathstone block features and hipped slate roofs.

Barry
Polytechnic of Wales (Former) - Springbank Nursing Home

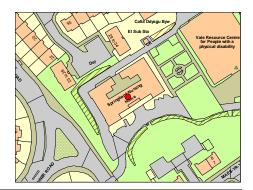
Polytechnic of wales (Former) - Springbank Nursing Home

 Treasure
 989

 Monument
 □
 OS Grid E
 311069

 Listed Building
 ✓
 01.14.00
 13416
 OS Grid N
 168337






Designed by Teather and Wilson, architects of Cardiff as residential block of Women's Training College in a Queen Anne style. Constructed 1913-14, the building comprises three storeys and is of red brick and bathstone block with outer wings, panelled brick pilasters and hipped slate roofs.

Barry			
Polytechnic of W	ales (Former) - Vale Reso	ource Centre	
Treasure	987		
Monument	7	OS Grid E	311128
	01.12.00		
Listed Building ✓	01.12.00	13414 OS Grid N	100373
teacher training c	e at the top of The Buttrills ollege for women (subsequence) aggering Wren style with F	uently Polytechnic of Wa	ales) on an expansive
Barry Porthkerry Park -	· Cwmciddy Sawmill		
Treasure	1529		
Monument _		OS Grid E	0
Listed Building		OS Grid N	0
	e Cwmciddy sawmill, built	Position Pro	red in 1994.

Barry						
Porthkerry Road - F	Porthkerry Metho	dist Church				
Treasure	1008					
Monument \Box			OS Grid	JE 31052	29	
Listed Building	01.07.00	15893	OS Grid	16744	19	
		Subset		THE PROPERTY AND ADDRESS OF THE PROPERTY ADDRESS OF THE PROPERTY AND ADDRESS OF THE PROPERTY AND ADDRESS OF THE PROPERTY ADDRESS OF THE PROPERTY AND ADDRESS OF THE PROPERTY ADDRESS OF TH	House P P Research P R	Course of the co
Originally worshipping Methodists purchase a hall until the presendent in a Gothic stardiff.	ed land on the co ent church was b	orner of Romilly uilt and dedicate	Road and Poed in 1898. A	orthkerry F fine exan	Road, and raple of a la	met in te C19
			1			







Mail Box bearing the letters VR indicating its Victorian origins.

Barry					
Porthkerry Viad	uct (partly in Rhoose	Community)			
Treasure	187				
M onument [OS Grid E	308410	
Listed Building	01.41.00	13620	OS Grid N	166873	
			3700	750 Mick-market	SSIOD OWN WOOD ON THE PROPERTY OF THE PROPERTY
in rock-faced sto parapets. The vi- collieries in Mid (1st December 18 piers slipped and the north and thi	tructure carrying two representations and comprising site aduct spans Porthker Glamorgan and to the B97, but disaster structed that part of the line was used while repart 1900, and passentations.	xteen semi-circula ry Country Park a agricultural region ck on 10th Januar was closed at onc airs were made. It	ar headed around was built in of the Vale by the following e. A loop line was passed	ches with imposts an to connect Barry with The line opened or g year when one of was made 2½ miles	nd h n the s to
Barry					
	- West - Royal Mail P	ost Box			
Treasure	190				
Monument (OS Grid E	309504	
Listed Building			OS Grid N	166979	
	the letters VR indicates	ting its Victorian o			

Romilly Park						
Treasure	2455					
Monument				OS Grid E	310160	
Listed Building				OS Grid N	166905	
			THE STATE OF THE S			
			A PARTIE			
		1		1983		
				-		
Barry's most import	ant public pa	rk of the Edwa	ardian peric	od, which re	etains most of it	S
original framework						
Crade II in Degister						
Grade II in Register						
Grade II in Register						
Grade II in Register						
	of Landscap	es, Parks and				
Barry Romilly Park Road	of Landscap	es, Parks and				
Barry Romilly Park Road Treasure	of Landscap	es, Parks and		of Special I	nterest in Wale	
Barry Romilly Park Road Treasure Monument	of Landscap	es, Parks and		of Special I	nterest in Wales	
Barry Romilly Park Road Treasure Monument	of Landscap	es, Parks and		of Special I	nterest in Wales	
Barry Romilly Park Road Treasure Monument	of Landscap	es, Parks and		of Special I	nterest in Wales	
Barry Romilly Park Road Treasure Monument	of Landscap	es, Parks and		of Special I	nterest in Wales	
Barry Romilly Park Road Treasure Monument	of Landscap	es, Parks and		of Special I	nterest in Wales	
Barry Romilly Park Road Treasure Monument	of Landscap	es, Parks and		of Special I	nterest in Wales	
Barry Romilly Park Road Treasure Monument	of Landscap	es, Parks and		of Special I	nterest in Wales	S.
Barry Romilly Park Road Treasure Monument	of Landscap	es, Parks and		of Special I	nterest in Wales	
Barry Romilly Park Road Treasure Monument	of Landscap	es, Parks and		of Special I	nterest in Wales	S.
Barry Romilly Park Road	of Landscap	es, Parks and		of Special I	nterest in Wales	S.

Barry			
,			
Romilly Road - F	Romilly School		
Treasure	1515		04.05.40
Monument		OS Grid E	310548
Listed Building		OS Grid N	167648
			Romity Infant and Nursery School
Thomas and is de	orey parts. The range at the to omestic-looking. The middle r rest built for boys was built 19	ange dated 1896 was	designed by George
Barry			
	ad - St. Nicholas Community I	Hall	
		Idii	
Treasure	197		
Treasure Monument	197		310483
Treasure Monument Listed Building	197	OS Grid E	310483 166990

Built of red brick with grey slate roof in 1892.

Barry			
St. Nicholas Roa	ad - Bethel Baptist Church		
Treasure	1525		
Monument		OS Grid E	310468
Listed Building		OS Grid N	167318
The newer stone	rch, a temporary building of we chapel replaced it later at the scent and St. Nicholas Road	ood and corrugated ire a same location, at the	on, was built in 1893.
Barry			
St. Nicholas Roa	ad - Church of St. Nicholas - 0	Churchyard Wall	
Treasure	981		
Monument [OS Grid E	310431
	V 01.20.00	13393 OS Grid N	166949
		SROVE 22.11 By 21. By 77E Go	DE 25.79 LB SUD SUB SUD SUB
Wall of regularly	cut blocks of limestone laid to	courses, stone copin	n

Barry				
St. Nicholas Road	- Church of St. Nich	nolas - Cross		
Treasure	982			
Monument \Box			OS Grid I	E 310449



V

01.19.00

Listed Building



166928

An octagonal C15 cross base set on a stepped platform and restored in 1894 with the addition of a cross. The C19 cross has tapering octagonal shaft and head with fleur-de-lys reliefs. An inscription plate bears the message "To the glory of God and in loving memory of Frederick and Elizabeth Romilly this ancient cross is restored by their surviving sons and daughters 1894". Further substantially repaired in recent years.

13394

Barry					
St. Nicholas F	Road -	- Church of St. Ni	cholas (Former)	1	
Treasure		196			
Monument				OS Grid I	310444
Listed Building	~	01.18.00	13395	OS Grid I	166940





The original church on this site appeared on C14 navigation charts as 'S. Niccola' or 'Sannicola'. It was known to have been completely whitewashed and used as a 'sea-mark'. The church was dismantled in C19 and built on new alignment. The architect was John Romilly Allen who was related to the late Samuel Romilly 1757-1818. The churchyard has remained relatively unaltered since the C19, except for the addition of several C20 graves. Here are buried the C19 explorer Hugh Hastings Romilly as well as a victim of the bombing raids on Barry during the Second World War.

Barry					
St. Nicholas R	oad -	Ship Hotel			
Treasure		1536			
Monument		l l		OS Grid E	310605
Listed Building				OS Grid N	166897
Imposing inter-	-war p	bublic house recently e	xtensively refu	urbished.	Danies Grand
Barry Trinity Street -	Holy	Trinity Church			
Monument		1000		OS Grid E	311034
Listed Building				OS Grid N	167764
	Tmark	as of Barry, located at t	he junction of	Want of the state	High Street County Junior School Thing Street County Junior School Garage
One of the land	umark	is of Daffy, located at t	ne junction of	riigii Street	and Tilling Street.

Barry					
Vere Street -	The A	dmiral			
Treasure		1486			
Monument				OS Grid E	313174
Listed Building				OS Grid N	168940





Formerly the Old Wenvoe Arms, The Admiral was built in the boom time of Barry docks at a time when the Barry Temperance Society was strong. It was able to obtain a license by transferring it from an existing licensed premises and demolishing the older building. Council meetings, coroner inquest and magistrate courts sessions were held here.

Barry					
Victoria Park	Road	- Old Mill Farm	1		
Treasure		1426			
Monument				OS Grid E	313148
Listed Building				OS Grid N	168980

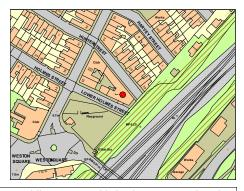




Single-unit, gable-end entry house of the late C17, with C19 addition. Two-storey rendered whitewashed house with slate roof. Lower western part with dormer view.

Barry					
Weston Squa	re - A	urora Court			
Treasure		1490			
Monument				OS Grid E	313066
Listed Buildina				OS Grid N	168751

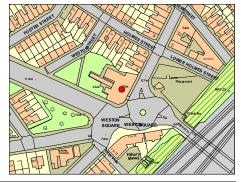




Former Cadoxton Hotel, built speculatively of coursed lias stone with bath stone quoins. It was used as a barracks by troops during the First World War. After the Second World War, a laboratory was set up and NCR (No Carbon Required) paper was invented here. Group value in Weston Square.

Barry						
Weston Squa	re - Ca	adoxton Cor	servative	Club		
Treasure		1491				
Monument		1			OS Grid E	313003
Listed Building					OS Grid N	168721

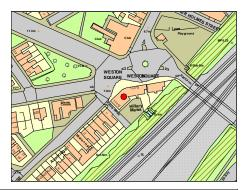




Built of red brick and bath stone it occupies an important site on the junction of Vere Street and Gladstone Road. Built speculatively as the Osbourne Hotel, it failed to gain a licence and had multiple uses, including a factory until it became the home to the Conservative Club. Group value in Weston Square.

Barry						
Weston Squa	re - H	ilary Mews				
Treasure		1492				
Monument				OS Grid E	313011	
Listed Building				OS Grid N	168655	





Formerly the Queens Hotel, and subsequently the South Wales Bible College. Group value within Weston Square.

Barry
Westward Corner Round Barrow

 Treasure
 2228

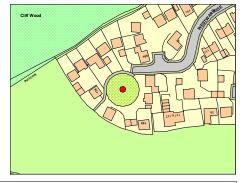
 Monument
 ✓
 21/3123/GN

Listed Building

21/3123/GM360/(GLA)

OS Grid E 309166 **OS Grid N** 166900





A mound 9m in diameter and 1.8m high surrounded by a ditch (filled in on the N). The mound may be no more than a limekiln platform modified by later quarrying.

Barry					
Windsor Road	d Con	gregational (Church		
Treasure		1561			
Monument				OS Grid E	310606
Listed Building				OS Grid N	167433





Designed by W. Knapman and opened in 1904, this substantial church was erected on the corner of Windsor Road and Porthkerry Road. Large school rooms, a hall with stage and kitchens and other buildings were built in1900 to the rear of the site.

Barry
Court Road - Fire Station (Former)

Treasure		1001			
Monument				OS Grid E	312233
Listed Building	✓	01.11.00	15886	OS Grid N	168334





Custom designed fire station built in 1901. No record of the appointment of an architect has been found, but all references to the project suggest that the design was the work of J C Pardoe, Surveyor to the Council. The former fire station is a detached building comprising of a main three storey block fronting Court Road with a five storey look-out tower to the rear. The well proportioned and distinctively detailed elevations are of yellow facing brickwork enlivened with red brick string courses and arches with dressed stone springers and keystones. The look-out tower has a lead lined pavilion roof with a railed look-out platform.

Barry		
Outlying - Grotto at	Wenvoe Castle Park	
Treasure	1661	
Monument	OS Grid E 311	750
Listed Building 🔽	01.40.00 26997 0S Grid N 1710	010
The weeks of steep		O marine
consists of a chamb	rubble with roughly dressed quoins, partly covered by per with a rusticated roughly rendered interior, entered t front and back; stone vault.	
Outlying - Highlight	Church (Remains)	
Treasure	2227	
Monument 💆	21/3178/GM344 (GLA) OS Grid E 309	682
Listed Building	OS Grid N 169	892
	Golf Course Cood y Capel	
Highlight (or Uchelo during the reign of E	lau) Church was constructed in the late C12 or C13 a Elizabeth I.	and was closed

Barry						
Outlying - High	light	Medieval House Site				
Treasure		2225				
Monument	✓	21/2794/GM301 (GLA)	OS Grid E	310040	
Listed Building				OS Grid N	169750	
and tracks, cor	mpon	s, a moat, church, prie ents of a settlement de lohn family. It was dem	serted by th	enclosures, manage early C16.	The manor was fo	ormerly
Barry						
Outlying - Rou	nd Ba	errow 612m North of Be	endrick Rock	(
Treasure		2226				
Monument	✓	21/2914/GM310 (GLA)	OS Grid E	313132	
Listed Building				OS Grid N	167393	

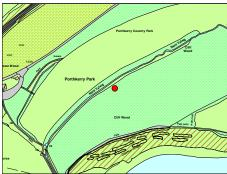




A disturbed circular mound, 10m in diameter and 0.4m high, thought to be that opened in c.1942, when three/four encisted inhumations and a drystone and corbelled passage were observed, but not recorded.

Barry				
Outlying - Site	of Me	edieval Mill and Mill Leat, Cliffw	rood	
Treasure		2229		
Monument	✓	21/6407/GM466 (GLA)	OS Grid E	308810
Listed Building			OS Grid N	166919
	The State of			





Remains of mill and leat, probably medieval, visible as a depression in ground adjacent to embanked pond. The earthwork remains of Cliffwood medieval mill, partially excavated, are much as described in the Glamorgan Inventory, vol III (ii), p.372. Excavation of the mill site, in 1978, revealed a stone building, 11m NW-SE by 7.0m, with a wheel pit on the NE side, in association with C13-14 pottery. Thought to have been disused by 1622.