

Vale of Glamorgan County Treasures

Dinas Powys




Heritage Lottery Fund Suite 5A, Hodge House, Guildhall Place, Cardiff, CF10 1DY



Directorate of Economic and Environmental Regeneration, Docks Office, Barry Dock, Vale of Glamorgan, CF63 4RT



Conservation and Design Team, Docks Office, Barry Dock, Vale of Glamorgan, CF63 4RT



CADW
Welsh Assembly Government
Plas Carew
Unit 5/7 Cefn Coed
Parc Nantgarw
Cardiff
CF15 7QQ



Barry Community Enterprise Centre Skomer Road, Barry CF62 9DA

Civic Trust for Wales

Civic Trust for Wales 3rd Floor, Empire House, Mount Stuart Square Cardiff CF10 5FN



The Penarth Society 3 Clive Place, Penarth, CF64 1AU

Vale of Glamorgan County Treasures

Foreword

For many years now the recording and protection afforded to the historic environment has been bound within the provisions of a number legislative Acts of Parliament. Indeed, the Vale of Glamorgan has over 100 Scheduled Ancient Monuments, over 700 Listed Buildings and 38 Conservation Areas that are afforded statutory protection by legislation.

However, this system of statutory recognition, by its nature, only takes account of items of exceptional significance. Often there are locally important buildings that although acknowledged not to be of 'national' or 'exceptional' importance, are considered key examples of vernacular architecture or buildings, which have an important local history. It is these buildings which are often the main contributors to local distinctiveness, but which have to date, remained un-surveyed and afforded little recognition or protection.

The original County Treasures project was published by the then South Glamorgan County Council in the late 1970's. It was conceived as a locally adopted inventory of 'special features' in the former County area.

However, as a result of local government restructuring, the changes to local authority boundaries, as well as changes in responsibilities and funding mechanisms the survey was never completed, and as a consequence was not comprehensive in its coverage.

In the three decades that have passed since the original survey was attempted, the loss of a number of local buildings and landmarks, and the redevelopment of unprotected sites make the County Treasures project as relevant today as it was then. This publication is the culmination of the efforts of many individuals and groups who have been generously giving of their knowledge, time and commitment over a nearly ten year period, and without whom the County Treasures project would never have been possible. To all those involved, I extend my heart felt thanks in recognition of a job well done.

We should be proud, therefore, that this version of the County Treasures survey is complete, robust and comprehensive. It is in another respect even more valuable than its predecessor, in that this Inventory has not been compiled by the local authority, but by the communities of the Vale themselves.

Each of the 27 community areas within the Vale were surveyed by a volunteer workforce of local people, teachers, history society members, local Councillors and other interested individuals, who gave willingly and freely of their time to reveal and record the very many items that could conceivably be of architectural and historic interest; and which, further to detailed scrutiny, research and qualification, were considered worthy of inclusion. This inventory, therefore, more than any other provides an account of what is considered of local importance by local people.

The complete Treasures Inventory contains some 1200 entries. It contains a schedule giving the name of each treasure, its description, its current means of statutory protection (where relevant), a grid reference, map and photograph.

This 2007 Inventory should not however be seen as a 'final product', and although it indeed provides an excellent account and record at a fixed point in time, it also provides a framework for future additions and amendments, as more or new buildings become apparent, new information or change occurs.

It is hoped that the Vale of Glamorgan County Treasures Inventory will serve several purposes:

- It will stimulate local, and wider interest, and promote care and maintenance of identified treasures.
- It will act as a valuable educational resource, perhaps allowing local schoolchildren to research locally as well as nationally significant events and buildings.
- It will ensure that treasures are fully regarded in the planning process where they are threatened by development pressures.
- It will stimulate protectionist policies within forthcoming development plans and perhaps the recognition of further areas for statutory designation.

The Vale of Glamorgan Council, Cadw, The Civic Trust for Wales, The Penarth Society, and The Vale Council for Voluntary Services have supported this project.

Every attempt has been made to ensure that this document is as accurate as possible. The survey was undertaken between 2002 and 2007.

All content is © copyright of the Vale of Glamorgan Council and all rights are reserved.

All maps are © Crown copyright and all rights are reserved. Published by the Vale of Glamorgan Council under Licence No. 100023424 2007.

Rhagair

Ers llawer o flynyddoedd bellach, mae'r gwaith o gofnodi ac amddiffyn yr amgylchedd hanesyddol yn cael ei reoli o dan amodau nifer o ddeddfau seneddol. Mae dros 100 o Henebion Rhestredig, dros 700 o Adeiladau Rhestredig a 38 o Ardaloedd Cadwraeth ym Mro Morgannwg sy'n cael eu hamddiffyn o dan y gyfraith yn y modd yma.

Serch hynny, mae'n anochel bod system fel hon sydd wedi'i seilio ar gydnabyddiaeth statudol, yn rhoi ystyriaeth i eitemau o bwysigrwydd eithriadol yn unig. Mae hynny'n golygu bod llawer o adeiladau lleol sydd, er nad oes ganddynt unrhyw statws cenedlaethol nac eithriadol, yn dal yn nodedig am eu pensaernïaeth frodorol neu'n bwysig i hanes yr ardal. Yn amlach na pheidio, dyma'r union adeiladau sy'n rhoi cymeriad i ardal er na ddaeth neb i'w hadolygu erioed ac nad oes ganddynt fawr o statws na chynlluniau ar gyfer eu gwarchod.

Hen Gyngor Sir De Morgannwg oedd yn gyfrifol am brosiect gwreiddiol Trysorau'r Sir a gyhoeddwyd ar ddiwedd y 1970au. Bwriad y prosiect oedd llunio rhestr leol o'r holl nodweddion arbennig rhwng ffiniau'r hen sir.

Serch hynny, bu ad-drefnu llywodraeth leol, newid ffiniau awdurdodau lleol a newid cyfrifoldebau staff a threfniadau nawdd yn rhwystr i'r gwaith, ac am na chafodd yr arolwg ei gwblhau erioed, mae'r rhestr yn bell o fod yn gyflawn.

Yn ystod y tri degawd ers cynnal yr arolwg gwreiddiol, mae nifer o adeiladau a nodweddion lleol amlwg wedi diflannu, a safleoedd diamddiffyn wedi'u datblygu, sy'n golygu bod y prosiect yn fwy perthnasol heddiw nag erioed. Ffrwyth ymdrech nifer o unigolion a grwpiau ymroddgar a fu'n rhoi'n hael o'u hamser a'u gwybodaeth am bron i ddeng mlynedd, yw'r cyhoeddiad hwn. Heb eu cymorth, ni fuasai'n bosibl cynnal prosiect Trysorau'r Sir o gwbl, a hoffwn ddiolch o galon i bawb am ddod i ben â'r gwaith mor dda.

Mae pob rheswm i ni fod yn falch o'r fersiwn cyflawn, cadarn a chynhwysfawr hwn o'r arolwg ar Drysorau'r Sir. Mae'n fwy gwerthfawr fyth na'r un flaenorol hefyd am mai cymunedau'r Fro eu hunain a fu'n ei lunio'n hytrach na'r awdurdod lleol.

Cafodd pob un o'r 27 cymuned yn y Fro ei hadolygu gan dîm gwirfoddol o bobl leol, athrawon, aelodau cymdeithasau hanesyddol, Cynghorwyr lleol a rhai eraill â diddordeb yn y maes. Rhoesant yn hael o'u hamser heb dâl er mwyn dod o hyd i'r holl eitemau a allai fod o ddiddordeb pensaernïol neu hanesyddol, a'u cofnodi. Cafodd y rhai teilwng eu hychwanegu at y rhestr ar ôl llawer o waith ymchwil ac archwilio manwl. Dyma'r rhestr felly sy'n adlewyrchu orau'r eitemau sydd o bwys gan bobl yn eu hardaloedd eu hunain.

Mae 1200 o eitemau i gyd ar y rhestr drysorau gyflawn. Mae pob cofnod yn cynnwys enw'r eitem, disgrifiad ohoni, y ddarpariaeth sydd ar gael o dan y gyfraith ar gyfer ei gwarchod (pan fo hynny'n berthnasol), cyfeirnod grid, map a llun.

Serch hynny, ni ddylid ystyried rhestr 2007 yn rhestr gyflawn o bell ffordd. Er ei bod yn adroddiad ardderchog ar y sefyllfa ar adeg benodol, mae'n bwysig ei gweld hefyd fel fframwaith ar gyfer addasu'r rhestr wrth i'r sefyllfa newid neu i adeiladau neu wybodaeth newydd ddod i'r golwg.

Rydym yn gobeithio y bydd rhestr Trysorau Sir Bro Morgannwg yn:

- ennyn diddordeb y gymuned leol a'r gymuned ehangach yn y trysorau hyn ac yn annog pobl i ofalu amdanynt a'u cadw mewn cyflwr da.
- helpu'n sylweddol gydag addysg plant ysgol drwy roi cyfle iddynt ymchwilio i ddigwyddiadau ac adeiladau sydd o bwys lleol yn ogystal â chenedlaethol.
- sicrhau bod pob ystyriaeth yn cael ei rhoi i'r trysorau wrth gynllunio pan fo perygl i waith datblygu amharu arnynt.
- atgyfnerthu'r polisïau gwarchod yn y cynlluniau datblygu nesaf a helpu i sicrhau bod mwy o ardaloedd yn cael eu dynodi'n statudol.

Mae Cyngor Bro Morgannwg, Cadw, Ymddiriedolaeth Ddinesig Cymru, Cymdeithas Penarth a Chyngor Gwasanaethau Gwirfoddol y Fro i gyd wedi cefnogi'r prosiect hwn..

Gwnaethpwyd pob ymgais i sicrhau bod y ddogfen hon yn fanwl gywir.

Mae pob map yn cael ei ddiogelu gan hawlfraint y Goron (H) a chedwir pob hawl. Cyhoeddwyd y ddogfen gan Gyngor Bro Morgannwg o dan Rif Trwyddedu 100023424 2007.

List of Contributors

Steering Group Ray Caple (Chairman)

Audrey Poole

Graham Robertson

Richard Cole Nick Lloyd Gareth Kiddie

Community Volunteer Correspondent

Barry Alun Thomas

Gerald Gracey-Cox

Peta Goodwin
Paul Goodwin

Colwinston Robert Gwyn Thomas

Cowbridge Stan Lane

Dinas Powys Dr.Peter Elmes

Betti Digby

Robin Digby

Ewenny Cllr.Guy Shackell

Cllr.Lyn Ware

Llancarfan John Gunson

Llandough Cllr.Michael Edwards

Cllr.Brian Hill

Llandow Robert Gwyn Thomas

LlanfairHilary ThomasLlanganRay CapleLlanmaesNigel WilliamsLlantwit MajorVivian Kelly

Lyn Rees

Michaelston-le-Pit Joanne Powell
Penarth Dr.Sam Romaya

Audrey Poole
Bill Simpson
Diana Mead
Mike Evans

Pendoylan Dr.Edward Coles

Dr.Lisa Coles

Penllyn Ray Caple

Brian Gillard Cathie Brooks

Ann Jarvis

Peterston-super-Ely Dennis Nottage

Mike Ponting

Rhoose Barry Atkinson St.Athan Barry Atkinson

St.Brides Major Cllr.Pat Bevan Morgan

Cllr.Kathleen Mepham
Cllr.Peter Mepham

St.Donats John Morgan
St.Georges & St.Brides Maureen Glover
St.Nicholas Wendy Lowe

Suzanne Palmer

Sully Cllr.Raymond Cox

Cllr.Janice Bolland

Welsh St.Donats Liam Ginn

Vicky Pearce

Wenvoe Stephen Jones

Wick Cllr.Philip Thomas

Pauline Thomas

Other contributors Lindsay Cuddy

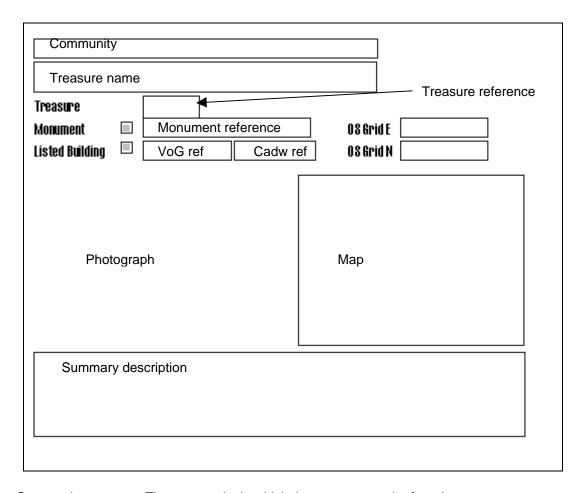
Sue Gell

Oliver Leonard Gareth Scott Bev Searle

Peter D J Thomas

Janet West Chris Williams

Explanation of entries



Community The community in which the treasure can be found

Treasure Name The name of the treasure. This is broken down to include the locality,

the street and the individual building where applicable.

Treasure Unique reference number for each treasure.

Reference

Monument Reference number given to scheduled monuments by Cadw.

Listed Building Reference numbers given to listed buildings by the Vale of Glamorgan

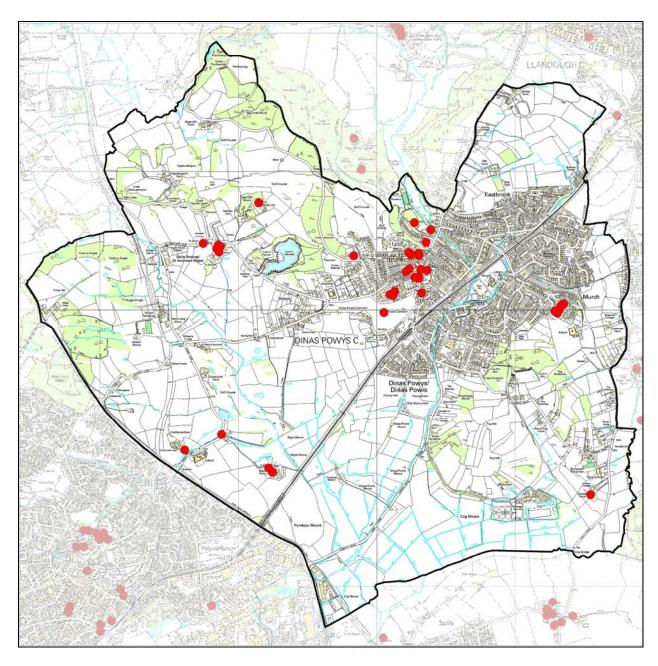
Council and Cadw.

OS Grid The eastings and northings of each treasure.

Photograph A photograph of each treasure.

Map A map of each treasure.

Summary A brief description of each treasure. Description



Dinas Powys



Dinas Powys					
Dinas Powys					
Treasure		2181			
Monument				OS Grid E	315230
Listed Building	~	04.05.00	26504	OS Grid N	171290





Village hall in Arts and Crafts style. Built 1907 and opened by Mrs Jenner of Wenvoe Castle, the result of an application by the Parish Council for a loan of £1500 for the erection of a Parish Hall. Designed by Cardiff based architects, Teather and Wilson. The original plans show the design very much as built and as surviving, with minor extensions. The external walls are painted roughcast render with some applied half timbering. A notable feature is the deeply overhanging boarded sprocketed eaves. Slate roof and tall rendered lateral stack.

Dinas Powys					
Dinas Powys	- Britv	vay Road - Holly	Cottage		
Treasure		4			
Monument				OS Grid E	315230
Listed Building				OS Grid N	171260

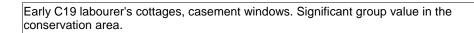




C19 semi-detached cottage. Note the stone stile leading off the main footpath in Britway Road

Dinas Powys					
	- Con	nmon [and Romar	no British Fa	rmstead]	
Treasure		482			
Monument	✓	21/3564/GM431	(GLA)	OS Grid E	315113
Listed Building				OS Grid N	170936
	A.				
Cropmarks of limestone digg British sherds.	gings.	ures, enclosures Trial excavations	& land divising have produ	ion features, in an ced 3rd Century A	area much disturbed by D & generic Romano-
Dinas Powys					
Dinas Powys	- Elm	Grove Road - Cr	oss Keys Pu	ıblic House	
Treasure		505			
Monument				OS Grid E	315371
Listed Building				OS Grid N	171286
	Miles and the state of the stat			The Star Phil	Bank Same Same Same Same Same Same Same Same
C18. Small up	per w	indows. Only outl	ine and plar	preserved.	

Dinas Powys			
Dinas Powys - He	ol y Cawl - Hill Croft		
Treasure	485		
Monument		OS Grid E	315315
Listed Building		OS Grid N	171393
Early C10 gettage	Significant group value in t	The second secon	Nhite Lodge Stone House Fill Con
Dinas Powys			
Dinas Powys - He	ol y Cawl - North Cottages		
Treasure	486		
Monument		OS Grid E	315302
Listed Building $\ \Box$		OS Grid N	171407
		Dingle View Springer	White Lodge Stone House Stone House Ashings Hill Croft Radiage Radiag



Dinas Powys		
	walls Road - Terraced Cot	tages
_	400	
Treasure	490	NS Grid F 315228
Monument Listed Duilding		
Listed Building \square		OS Grid N 171413
	buildings occupying a cent ge front gardens and a stor	tral location in the "old" village of Dinas ne stile.
Dinas Powys Dinas Powys - High	walsl Road - Ebenezer Ch	apel
Treasure	489	
Monument		OS Grid E 315246
Listed Building		OS Grid N 171394
		Store House Store House Store House Store House Store House High Man H
Chapel constructed	of coursed limestone with I	bathstone dressing.

Dinas Powys Dinas Powys - Lettons Way - Remains of Castle

483 **Treasure**

21/1014/GM021 (GLA) **V Monument**

OS Grid E 315270 **✓** 04.01.00 **Listed Building** 13624 OS Grid N 171630





One of the earlier Norman Castles built in the district, of late C12 or early C13 origin. Rectangular area, enclosed by crenellated curtain wall with entrance gap to the South. Remains of large square keep on rocky knoll to the North. Both keep and curtain wall are contemporary.

Dinas Powys Dinas Powys - Little Orchard - Number 1

2384 Treasure

316348 **Monument** OS Grid E **~** 04.14.01 87496 **Listed Building** 171039





Award winning development completed in 1968 with influences including Le Corbusier and Frank Lloyd Wright. Simple rectilinear form later modified with addition of a roofbox. Roof terrace features glass panelled balustrade.

Dinas Powys							
Dinas Powys	- Little	e Orchard - No	umb	er 2			
Treasure		2385					
Monument						OS Grid	E 316329
Listed Building	\checkmark	04.14.02			87496	OS Grid	N 171030





First phase of an award winning development completed in 1968 with influences including Le Corbusier and Frank Lloyd Wright. Remains virtually as built. A simple rectangular block with cast glass porch.

Dinas Powys						
Dinas Powys	- Little	Orchard -	Number 3			
Treasure		2386				
Monument					OS Grid E	316320
Listed Building	✓	04.14.03		87496	OS Grid N	171012





First phase of an award winning development completed in 1968 with influences including Le Corbusier and Frank Lloyd Wright. L plan with long rectilinear block facing the street, later modified by the addition of a roof box.

Dinas Powys							
Dinas Powys	- Little	e Orchard - N	lumb	er 4			
Treasure		2387					
Monument						OS Grid I	316316
Listed Buildina	✓	04.14.04			87496	OS Grid I	170996





First phase of an award winning development completed in 1968 with influences including Le Corbusier and Frank Lloyd Wright. Retains its original shape but has lost some detailing. L plan with long rectilinear block facing the street.

Dinas Powys				
Dinas Powys - Little Orchard - Number 5				
Treasure	2388			

Monument ☐ OS Grid E 316304

Listed Building ✓ 04.14.05 87496 OS Grid N 170977





Final phase of an award winning development completed in 1973 with influences including Le Corbusier and Frank Lloyd Wright. The house forms a long rectangular block. with a roofbox designed from the outset, although it has been subsequently extended.

Dinas Powys					
Dinas Powys	- Little	e Orchard - Numb	per 6		
Treasure		2389			
Monument				OS Gric	1E 316286
Listed Building	✓	04.14.06	8749	os Gric	N 170990





Final phase of an award winning development completed in 1973 with influences including Le Corbusier and Frank Lloyd Wright. Remaining virtually as built, the house forms a long rectangular block. with a roofbox designed from the outset, although it has been subsequently extended.

Dinas Powys					
Dinas Powys					
Treasure Monument		2180		OS Grid E	315350
Listed Building	✓	04.06.00	26502	OS Grid N	171480



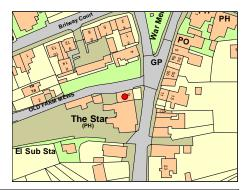


Designed by J Coates Carter, the notable Glamorgan architect, and built after his death in 1929-30, omitting the originally planned tower and North aisle. Much of the masonry was reused from the Cyfarthfa ironworks. Built to serve the growing community of Dinas Powys whose earlier parish church is in the separate hamlet of St Andrew's Major, its immediate predecessor being an 'iron church' in Highwalls Road.

Dinas Powys			
Dinas Powys - Mill F	Road - Mill (House)		
•	404		
Treasure	491		0.45000
Monument \square		OS Grid E	315389
Listed Building		OS Grid N	171581
	built in the 1930's. A mill r.s. A mill on the same site		
Dinas Powys Dinas Powys - Stati	on Road - Methodist Char	pe e	
Treasure	496		
Monument _		OS Grid E	315322
Listed Building		OS Grid N	171119
		Avika /28.0m Avika /28.0m Leigh Cott Cott Langholm Christo Cottage	Hall hurch Murch Farm Manse
C19 lancet doorway	arch, buttressed, main ga	able end roof.	

Dinas Powys									
Dinas Powys	- Stat	ion Road - 0	Old Co	ourt					
Treasure		2182							
Monument						OS Gri	d E	315300	
Listed Building	✓	04.08.00			26505	OS Gri	d N	171240	





C16 part former courthouse and the earliest surviving building in the village centre retaining much of its historic fabric. Built of roughcast-rendered stone with slate roof and yellow brick end stack.

Dinas Powys	
Dinas Powys - Station Road - Star Public House	

 Treasure
 500

 Monument
 □

 Listed Building
 ✓

 04.08.00
 26505

 OS Grid E
 315299

 05 Grid N
 171225

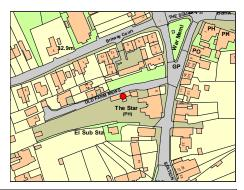




Substantial C19/C20 public house, incorporating elements of earlier house (See 2182).

Dinas Powys						
Dinas Powys rear	- Stati	on Road -	Star Pu	blic House -	Barn at the	
Treasure		501				
Monument					OS Grid	E 315273
Listed Building					OS Grid	N 171236

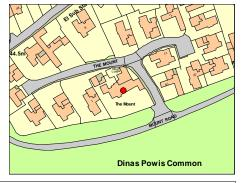




Late C18 barn. Opposed doors. Cross-inlet ventilation slits. Slate roof. Segmentally headed arched openings. Once used as a local smithy now converted for use as "The Huntsman" restaurant.

Dinas Powys							
Dinas Powys	- The	Mount					
Treasure		1354					
Monument					OS	Grid E	315119
Listed Building	✓	04.07.00		26507	OS	Grid N	171087





Originally a farm house called Mount Pleasant. Extended early C19 when the name was changed. A late Georgian villa retaining much of its architectural character.

Dinas Powys					
_	- The	Mount - Modern Ho	nusina		
Dillas i owys	1110	Would Woden IN	Justing		
Treasure		2436			
Monument		,		OS Grid E	315091
Listed Building				OS Grid N	171807
		÷			

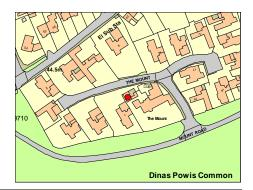




Integrated, well designed layout of modern housing units; white painted brick elevations and stacks, projecting fin walls and enclosures. Deeply cantilevered flat roofs producing pronounced overhangs. Group value within the conservation area.

Dinas Powys						
Dinas Powys	- The	Mount - Mou	ınt Co	ottage		
Treasure		1339				
Monument		1			OS Grid E	315091
Listed Building					OS Grid N	171087



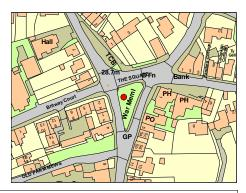


C19 semi-detached cottage. The name suggests a link with "The Mount" which it backs on to.

Dinas Powys				
	Mount - The Mount Lodge			
Treasure Monument Listed Building	503		315109 3 Grid N 171116	
Farly to mid C19. R	endered, slate roof, hipped	d one end brice	R stacks. Two-store	m nob
Dinas Powys				
Dinas Powys - The	Square - Three Horse Sh	oes Public Hou	se	
Treasure Monument Listed Building	499		315347 3 Grid N 171288	
	TAXED BOXES OF THE PARTY OF THE	28.70	PH PH	N N N N N N N N N N N N N N N N N N N
Modernised exterior	of much older C16 buildir	ng.		

Dinas Powys					
Dinas Powys	- The	Square - War Me	emorial		
Treasure		2183			
Monument				OS Grid E	315320
Listed Building	~	04.09.00	26506	OS Grid N	171290





Plain tapered pier of coursed rock-faced stone on a wide plinth with an upper surface of random-set stone. Cast metal plaques record the names of the dead, surmounted by a metal wreath on the main S elevation.

Dinas Powys					
Dinas Powys	- Twy	ncyn - Lon Twyn			
Treasure		2186			
Monument				OS Grid E	314830
Listed Building	✓	04.10.00	26512	OS Grid N	171390

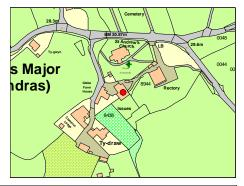




Large Arts and Crafts house set in a terraced garden designed by architects Ivor Jones and Percy Thomas. Built for Sir Joseph Davies, Secretary of State in the government of Lloyd George, who reputedly spent many weekends here. Walls are roughcast rendered, dressings of Portland stone, rock-faced plinth; steep-pitched roof of Westmoreland slates in diminishing courses with slightly swept overhanging eaves, large moulded kneelers, and narrow rendered stacks.

Dinas Powys					
St. Andrew's I	Major	- The Old Recto	ry		
Treasure		526			
Monument				OS Grid	E 313859
Listed Building	~	04.03.00	13626	OS Grid	N 171417





Circa 1500 origin. Later reduced in size. Rubble with slate roof. Original windows in Northeast elevation, stone mullions, single transoms, trefoiled lights, drip moulds.

Dinas Powys

St. Andrews Major - Church of St. Andrew - Churchyard Cross

 Treasure
 2179

 Monument
 □

 Listed Building
 ✓

 04.02.01
 26501

 OS Grid E
 313860

 05 Grid N
 171460

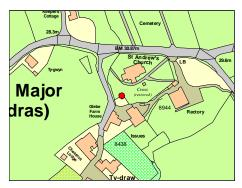




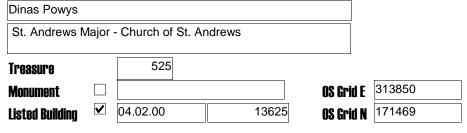
Churchyard cross with a high base of five square steps of mortared rubble. Features the original square socket on a plinth, a shaft with broached spurs (which was displaced but recovered) and a cross head that has been restored.

Dinas Powys					
St. Andrew's	Major	- Church of St. /	Andrew Bier Hous	е	
Treasure		2184			
Monument				OS Grid E	313840
Listed Building	✓	04.02.02	26508	OS Grid N	171440





An unusual example of previously more common type of churchyard building, contains the bier on which coffins are carried for funerals. Small single storey rubble stone building with ashlar dressings and a deep pitched slate roof. Gable end facade has a chamfered and decoratively stopped Tudor-arched doorway with a small rectangular 2-light chamfered mullioned window above; similar window in opposite gable end.







Church with C13-C14 nave and chancel. North aisle and tower late C15 to early C16. Square un-buttressed West tower, with embattled parapet.

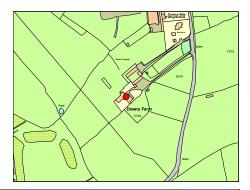
Dinas Powys		
Outlying - Arga	e Lane - Coldbrook Fawr	
Treasure	523	
Monument		OS Grid E 313611
Listed Building		OS Grid N 169985
C17 house. Ce chamfered bear	entral entry and central stair. Formans.	Coldbrook-fawr Coldbrook-fawr Interior winding stair by the fireplace. Stop
Dinas Powys		
Outlying - Biglis	s Farm	
, , ,		
Treasure	524	
Monument		OS Grid E 314199
Listed Building	04.11.00	6509 OS Grid N 169850



Dinas Powys			
Outlying - Biglis Far	m - Barn		
Treasure Monument Listed Building	04.12.00	OS Grid E 26510 OS Grid N	
		light Fam	Bigin Moon
C19 long barn of recorrugated sheeted	gional character. Built of roof.	stone rubble with toole	ed dressings and
Dinas Powys			
Outlying - Cadoxton	Road - Pont y Rhydyll		
Treasure	522		
Monument		OS Grid E	
Listed Building		OS Grid N	170095
		Post y	Rhidaya OCC CICC
Stone built bridge o	ver brook. Formerly white	ewashed.	

Dinas Powys					
Outlying - Dov	vns F	armhouse			
Treasure		1169			
Monument				OS Grid E	316542
Listed Building	✓	04.04.00	13392	OS Grid N	169663





Two-storey stone built house probably of mid C17 origin. Lobby entry onto central back to back fireplace dividing hall and parlour. Symmetrical frontage.

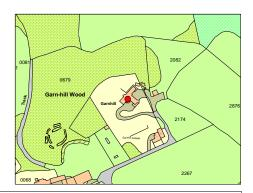
Dinas Powys
Outlying - Garnhill and Attached Garden

 Treasure
 428

 Monument
 □
 OS Grid E
 314146

 Listed Building
 ✓
 04.13.00
 26503
 OS Grid N
 171772





An imaginatively designed house in Arts and Crafts style by a prominent Glamorgan architect J Coates Carter. Built of rustic style random stone rubble with rock-faced dressings, tile hanging to gables and some applied half-timbering. Tiled roofs with deeply overhanging eaves and tall, narrow brick corniced chimneys set in clusters and at an angle to the narrow stone stacks set astride the ridges and within the roof pitch. Central entry, gable chimney with winding stair. Chamfered ogee stopped beams. Extremely fine building set in attractive gardens and grounds.