


Vale of Glamorgan



Heritage Treftadaeth LOTTERY FUNDED ARIENNIR GAN Y LOTERI

VALE of GLAMORGAN







CADW



Civic Trust for Wales



Heritage Lottery Fund Suite 5A, Hodge House, Guildhall Place, Cardiff, CF10 1DY

Directorate of Economic and Environmental Regeneration, Docks Office, Barry Dock, Vale of Glamorgan, CF63 4RT

Conservation and Design Team, Docks Office, Barry Dock, Vale of Glamorgan, CF63 4RT

CADW Welsh Assembly Government Plas Carew Unit 5/7 Cefn Coed Parc Nantgarw Cardiff CF15 7QQ

Barry Community Enterprise Centre Skomer Road, Barry CF62 9DA

Civic Trust for Wales 3rd Floor, Empire House, Mount Stuart Square Cardiff CF10 5FN

The Penarth Society 3 Clive Place, Penarth, CF64 1AU

Vale of Glamorgan County Treasures

Foreword

For many years now the recording and protection afforded to the historic environment has been bound within the provisions of a number legislative Acts of Parliament. Indeed, the Vale of Glamorgan has over 100 Scheduled Ancient Monuments, over 700 Listed Buildings and 38 Conservation Areas that are afforded statutory protection by legislation.

However, this system of statutory recognition, by its nature, only takes account of items of exceptional significance. Often there are locally important buildings that although acknowledged not to be of 'national' or 'exceptional' importance, are considered key examples of vernacular architecture or buildings, which have an important local history. It is these buildings which are often the main contributors to local distinctiveness, but which have to date, remained un-surveyed and afforded little recognition or protection.

The original County Treasures project was published by the then South Glamorgan County Council in the late 1970's. It was conceived as a locally adopted inventory of 'special features' in the former County area.

However, as a result of local government restructuring, the changes to local authority boundaries, as well as changes in responsibilities and funding mechanisms the survey was never completed, and as a consequence was not comprehensive in its coverage.

In the three decades that have passed since the original survey was attempted, the loss of a number of local buildings and landmarks, and the redevelopment of unprotected sites make the County Treasures project as relevant today as it was then. This publication is the culmination of the efforts of many individuals and groups who have been generously giving of their knowledge, time and commitment over a nearly ten year period, and without whom the County Treasures project would never have been possible. To all those involved, I extend my heart felt thanks in recognition of a job well done.

We should be proud, therefore, that this version of the County Treasures survey is complete, robust and comprehensive. It is in another respect even more valuable than its predecessor, in that this Inventory has not been compiled by the local authority, but by the communities of the Vale themselves.

Each of the 27 community areas within the Vale were surveyed by a volunteer workforce of local people, teachers, history society members, local Councillors and other interested individuals, who gave willingly and freely of their time to reveal and record the very many items that could conceivably be of architectural and historic interest; and which, further to detailed scrutiny, research and qualification, were considered worthy of inclusion. This inventory, therefore, more than any other provides an account of what is considered of local importance by local people.

The complete Treasures Inventory contains some 1200 entries. It contains a schedule giving the name of each treasure, its description, its current means of statutory protection (where relevant), a grid reference, map and photograph.

This 2007 Inventory should not however be seen as a 'final product', and although it indeed provides an excellent account and record at a fixed point in time, it also provides a framework for future additions and amendments, as more or new buildings become apparent, new information or change occurs.

It is hoped that the Vale of Glamorgan County Treasures Inventory will serve several purposes:

- It will stimulate local, and wider interest, and promote care and maintenance of identified treasures.
- It will act as a valuable educational resource, perhaps allowing local schoolchildren to research locally as well as nationally significant events and buildings.
- It will ensure that treasures are fully regarded in the planning process where they are threatened by development pressures.
- It will stimulate protectionist policies within forthcoming development plans and perhaps the recognition of further areas for statutory designation.

The Vale of Glamorgan Council, Cadw, The Civic Trust for Wales, The Penarth Society, and The Vale Council for Voluntary Services have supported this project.

Every attempt has been made to ensure that this document is as accurate as possible. The survey was undertaken between 2002 and 2007.

All content is © copyright of the Vale of Glamorgan Council and all rights are reserved.

All maps are © Crown copyright and all rights are reserved. Published by the Vale of Glamorgan Council under Licence No. 100023424 2007.

Rhagair

Ers llawer o flynyddoedd bellach, mae'r gwaith o gofnodi ac amddiffyn yr amgylchedd hanesyddol yn cael ei reoli o dan amodau nifer o ddeddfau seneddol. Mae dros 100 o Henebion Rhestredig, dros 700 o Adeiladau Rhestredig a 38 o Ardaloedd Cadwraeth ym Mro Morgannwg sy'n cael eu hamddiffyn o dan y gyfraith yn y modd yma.

Serch hynny, mae'n anochel bod system fel hon sydd wedi'i seilio ar gydnabyddiaeth statudol, yn rhoi ystyriaeth i eitemau o bwysigrwydd eithriadol yn unig. Mae hynny'n golygu bod llawer o adeiladau lleol sydd, er nad oes ganddynt unrhyw statws cenedlaethol nac eithriadol, yn dal yn nodedig am eu pensaernïaeth frodorol neu'n bwysig i hanes yr ardal. Yn amlach na pheidio, dyma'r union adeiladau sy'n rhoi cymeriad i ardal er na ddaeth neb i'w hadolygu erioed ac nad oes ganddynt fawr o statws na chynlluniau ar gyfer eu gwarchod.

Hen Gyngor Sir De Morgannwg oedd yn gyfrifol am brosiect gwreiddiol Trysorau'r Sir a gyhoeddwyd ar ddiwedd y 1970au. Bwriad y prosiect oedd llunio rhestr leol o'r holl nodweddion arbennig rhwng ffiniau'r hen sir.

Serch hynny, bu ad-drefnu llywodraeth leol, newid ffiniau awdurdodau lleol a newid cyfrifoldebau staff a threfniadau nawdd yn rhwystr i'r gwaith, ac am na chafodd yr arolwg ei gwblhau erioed, mae'r rhestr yn bell o fod yn gyflawn.

Yn ystod y tri degawd ers cynnal yr arolwg gwreiddiol, mae nifer o adeiladau a nodweddion lleol amlwg wedi diflannu, a safleoedd diamddiffyn wedi'u datblygu, sy'n golygu bod y prosiect yn fwy perthnasol heddiw nag erioed. Ffrwyth ymdrech nifer o unigolion a grwpiau ymroddgar a fu'n rhoi'n hael o'u hamser a'u gwybodaeth am bron i ddeng mlynedd, yw'r cyhoeddiad hwn. Heb eu cymorth, ni fuasai'n bosibl cynnal prosiect Trysorau'r Sir o gwbl, a hoffwn ddiolch o galon i bawb am ddod i ben â'r gwaith mor dda.

Mae pob rheswm i ni fod yn falch o'r fersiwn cyflawn, cadarn a chynhwysfawr hwn o'r arolwg ar Drysorau'r Sir. Mae'n fwy gwerthfawr fyth na'r un flaenorol hefyd am mai cymunedau'r Fro eu hunain a fu'n ei lunio'n hytrach na'r awdurdod lleol.

Cafodd pob un o'r 27 cymuned yn y Fro ei hadolygu gan dîm gwirfoddol o bobl leol, athrawon, aelodau cymdeithasau hanesyddol, Cynghorwyr lleol a rhai eraill â diddordeb yn y maes. Rhoesant yn hael o'u hamser heb dâl er mwyn dod o hyd i'r holl eitemau a allai fod o ddiddordeb pensaernïol neu hanesyddol, a'u cofnodi. Cafodd y rhai teilwng eu hychwanegu at y rhestr ar ôl llawer o waith ymchwil ac archwilio manwl. Dyma'r rhestr felly sy'n adlewyrchu orau'r eitemau sydd o bwys gan bobl yn eu hardaloedd eu hunain.

Mae 1200 o eitemau i gyd ar y rhestr drysorau gyflawn. Mae pob cofnod yn cynnwys enw'r eitem, disgrifiad ohoni, y ddarpariaeth sydd ar gael o dan y gyfraith ar gyfer ei gwarchod (pan fo hynny'n berthnasol), cyfeirnod grid, map a llun.

Serch hynny, ni ddylid ystyried rhestr 2007 yn rhestr gyflawn o bell ffordd. Er ei bod yn adroddiad ardderchog ar y sefyllfa ar adeg benodol, mae'n bwysig ei gweld hefyd fel fframwaith ar gyfer addasu'r rhestr wrth i'r sefyllfa newid neu i adeiladau neu wybodaeth newydd ddod i'r golwg.

Rydym yn gobeithio y bydd rhestr Trysorau Sir Bro Morgannwg yn:

- ennyn diddordeb y gymuned leol a'r gymuned ehangach yn y trysorau hyn ac yn annog pobl i ofalu amdanynt a'u cadw mewn cyflwr da.
- helpu'n sylweddol gydag addysg plant ysgol drwy roi cyfle iddynt ymchwilio i ddigwyddiadau ac adeiladau sydd o bwys lleol yn ogystal â chenedlaethol.
- sicrhau bod pob ystyriaeth yn cael ei rhoi i'r trysorau wrth gynllunio pan fo perygl i waith datblygu amharu arnynt.
- atgyfnerthu'r polisïau gwarchod yn y cynlluniau datblygu nesaf a helpu i sicrhau bod mwy o ardaloedd yn cael eu dynodi'n statudol.

Mae Cyngor Bro Morgannwg, Cadw, Ymddiriedolaeth Ddinesig Cymru, Cymdeithas Penarth a Chyngor Gwasanaethau Gwirfoddol y Fro i gyd wedi cefnogi'r prosiect hwn..

Gwnaethpwyd pob ymgais i sicrhau bod y ddogfen hon yn fanwl gywir.

Mae pob map yn cael ei ddiogelu gan hawlfraint y Goron (H) a chedwir pob hawl. Cyhoeddwyd y ddogfen gan Gyngor Bro Morgannwg o dan Rif Trwyddedu 100023424 2007.

List of Contributors

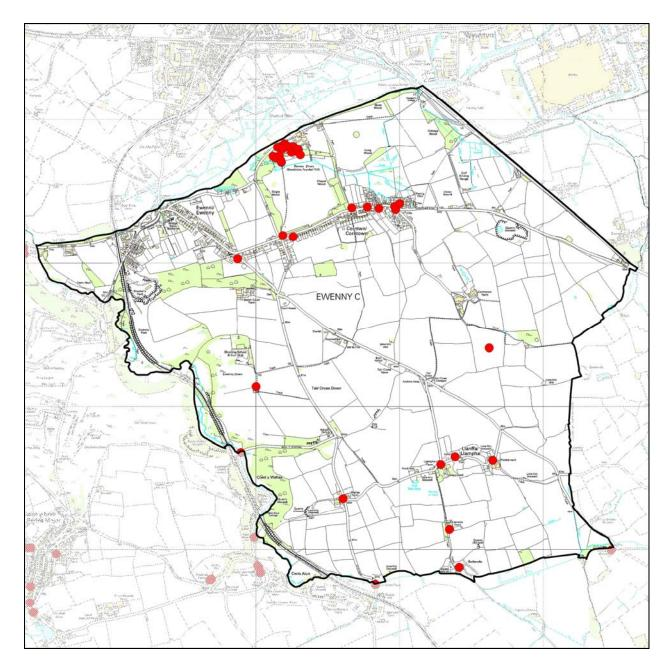
Steering Group	Ray Caple (Chairman) Audrey Poole Graham Robertson Richard Cole Nick Lloyd Gareth Kiddie
Community	Volunteer Correspondent
Barry	Alun Thomas
	Gerald Gracey-Cox
	Peta Goodwin
	Paul Goodwin
Colwinston	Robert Gwyn Thomas
Cowbridge	Stan Lane
Dinas Powys	Dr.Peter Elmes
	Betti Digby
	Robin Digby
Ewenny	Cllr.Guy Shackell
	Cllr.Lyn Ware
Llancarfan	John Gunson
Llandough	Cllr.Michael Edwards
	Cllr.Brian Hill
Llandow	Robert Gwyn Thomas
Llanfair	Hilary Thomas
Llangan	Ray Caple
Llanmaes	Nigel Williams
Llantwit Major	Vivian Kelly
	Lyn Rees
Michaelston-le-Pit	Joanne Powell
Penarth	Dr.Sam Romaya
	Audrey Poole
	Bill Simpson
	Diana Mead
	Mike Evans
Pendoylan	Dr.Edward Coles
	Dr.Lisa Coles

Penllyn	Ray Caple
	Brian Gillard
	Cathie Brooks
	Ann Jarvis
Peterston-super-Ely	Dennis Nottage
	Mike Ponting
Rhoose	Barry Atkinson
St.Athan	Barry Atkinson
St.Brides Major	Cllr.Pat Bevan Morgan
	Cllr.Kathleen Mepham
	Cllr.Peter Mepham
St.Donats	John Morgan
St.Georges & St.Brides	Maureen Glover
St.Nicholas	Wendy Lowe
	Suzanne Palmer
Sully	Cllr.Raymond Cox
	Cllr.Janice Bolland
Welsh St.Donats	Liam Ginn
	Vicky Pearce
Wenvoe	Stephen Jones
Wick	Cllr.Philip Thomas
	Pauline Thomas
Other contributors	Lindsay Cuddy
	Sue Gell
	Oliver Leonard
	Gareth Scott
	Bev Searle
	Peter D J Thomas
	Janet West
	Chris Williams

Explanation of entries

Community	
Treasure name	Treasure reference
Treasure Monument Monument Monument reference Listed Building VoG ref Cadwing	OS Grid E
Photograph	Мар
Summary description	

Community	The community in which the treasure can be found
Treasure Name	The name of the treasure. This is broken down to include the locality,
	the street and the individual building where applicable.
Treasure	Unique reference number for each treasure.
Reference	
Monument	Reference number given to scheduled monuments by Cadw.
Listed Building	Reference numbers given to listed buildings by the Vale of Glamorgan
	Council and Cadw.
OS Grid	The eastings and northings of each treasure.
Photograph	A photograph of each treasure.
Мар	A map of each treasure.
Summary Description	A brief description of each treasure.



Ewenny



Ewenny			
Corntown - Corntown Cau	sewayed Enclosure		
	2237 35 (GLA)	OS Grid E 2926 OS Grid N 1764	
	enclosure, dating to the Ne vation and compromises mu		

Ewenny			
Corntown - Corr	ntown Court		
Treasure	806		
Monument		OS Grid E	292005
Listed Building	25.01.02	11363 OS Grid N	177409
		Note: Verified Point Point Verified Point Verified Point Point Verified Point Verified Point Point Verified Point Verified Po	


House of C17 or C18 origins constructed of limewashed rubble, rendered to side and rear and with a Welsh slate roof. Said to have once been a dowager house to St Donats. At time of tithe apportionment 1842 owned by Lady Harriet Clive (1797 - 1869) who in 1855 gained additional name of Baroness Windsor by Royal Licence. Remodelled in mid C19 to form double pile and with some further later alterations.

Ewenny	
Corntown - Corntown Road - Baptismal Pool	
Treasure 1660 Monument	OS Grid E 291971 OS Grid N 177371
	Line of the second seco
Baptismal pool opposite Corntown well (See 815).
Ewenny	
Corntown - Corntown Road - Corntown Farmhou Associated Farm Buildings	ise and

Associated I alli Du	nungs		
Treasure	807		
Monument		OS Grid E	291855
Listed Building 🛛 🔽	25.01.05	19455 OS Grid N	177377
		S Howen Arcedos S Week Howen Arcedos S Howen Arcedos S S Howen Arcedos S S Howen Arcedos S S Howen Arcedos S S S S S S S S S S S S S	With the second

Apparently of C14 origins, a residential house with associated outbuildings. Constructed of stone mostly lime rendered with a Welsh slate roof. Probable connections with Corntown Farm built South-east of the village in the mid C19, possibly as a replacement for this village farmhouse. Possible connections with Windsor-Clive Estates who owned the former property, and nearby Corntown Court.

Ewenny			
Corntown - Corntow	n Road - Corntown Well		
Treasure	815		
Monument		OS Grid E	291968
Listed Building		OS Grid N	177399
		Pond the second se	Odd1 Corntown Court Well Pymon-fair 8 4524 Pond 9 9 9 9 9 9 9 9 9 9 9 9 9 9 9 9 9 9 9
into "The Nant" (See "Grove". The site is a	d within stone structure v 1660). The well site is w adjacent to the pavemen The villagers used the we	rithin the boundary of th t on Corntown Road ar	ne dwelling known as nd is readily visible by
Ewenny			
Corntown - Corntow	n Road - Well		
Treasure Monument 🛛 Listed Building	816	OS Grid E OS Grid N	291774 177388
		nue ase as a second sec	Haven Tree B By B Haven Tree B Haven T
Roadside well within entrance. Was used	curtilage of "Watergate" by villagers until mains v	dwelling. Covered wel vater was introduced.	I with step down to



Chapel built 1841with Sunday School extension of 1925. Pool in Corntown village at The Nant formerly used for mass baptisms (See 1660). Simple rectangular building with side wall façade extended to right. Of painted and rendered stone, deeply horizontally channelled to front. Now converted to a residential building.

Ewenny			
Ewenny - Ewenny	/ Down - Barn		
Treasure	808		
Monument 🗌		OS Gri	d E 291000
Listed Building \checkmark	25.02.19	19456 OS Gr i	d N 176100
C18 disused barn of	owned by the Merthyr	Mawr Estates. Believed	to have been built as a

C18 disused barn owned by the Merthyr Mawr Estates. Believed to have been built as a corn barn and formerly thatched. North / South alignment characteristic of Vale of Glamorgan. Converted to feed store probably in C19 and some openings blocked. Currently used as animal shelter.

Ewenny	
Ewenny - Ewenny Priory Park	
Treasure 2460	
Monument	OS Grid E 291326
Listed Building	OS Grid N 177545

Ewenny Priory Park consists of an historic house, built within the precint of a medieval Benedictine priory, and incorporating parts of its claustral buildings (see 1044). The garden occupies the monastic precint, utilizing some of its massive walling as walls for the kitchen garden. The walled C16 deer park belonging to the Tudor house survives to the South. Listed Grade II in Register of Landscapes, Parks and Gardens of Special Interest in Wales.

Ewenny					
Ewenny - Church of	St. Michael				
Treasure	801				
Monument			OS Grid E	291237	
Listed Building 🔽	25.02.01	11251	OS Grid N	177805	
				ut 69 13.1m State 1 2.1m State 1 2.1m Sta	The Pointer of the

The Church of St. Michael is an outstanding example of Romanesque Norman architecture in Wales. Of stone rubble, formerly lime rendered with ashlar dressings and Welsh slate roof. William de Londres (d 1126) of Ogmore Castle built a church at Ewenny which was consecrated by Bishop Urban of Llandaff (1107-34). 1141 William's son Maurice de Londres confirmed the gift to St Peter's Abbey, Gloucester (now the Cathedral) of the churches of Ewenny, St Brides Major and Ogmore Chapel with all their possessions 'in order that a convent of monks might be formed'. Church now divided into two, with 'Priory Church' at East end of plan (See 1045).



Original school building now used as a community centre, mainly unaltered. Design possibly by John Prichard who produced plans for alterations to South Gatehouse at Ewenny Priory. Rectangular schoolroom with entrances to front and side and attached former schoolmaster's house wing to left. Inscription reads 'Erected and endowed by Elizabeth Margaret Turbervill 1866'.

Ewenny		
Ewenny - Priory (House)		
Treasure 1044		
Monument 🗆	OS Grid E	291246
Listed Building 25.02.03	11249 OS Grid N	177772
		Selection and the selection of the selec

Following dissolution of the adjacent Priory, its conventional buildings were purchased by Sir Edward Carne, and adapted as a large house which survived until rebuilt for Richard Picton Turbervill circa 1803. John Nash, who returned to Wales in 1806, has been suggested as the architect as correspondence of the time refers to a famous architect from London staying at the house. The East bay was added 1872 and the top floor of the West range in 1893. The house incorporates South and West sides of the monastic cloister, and some medieval and C16 windows survive, particularly to courtyard. The house has a particularly fine and well-preserved early C19 interior with rich plasterwork, and retains its original doors, door frames, and fireplaces. Georgian style façade of grey stone rendered, exposed stone dressings and slate roofs.

Ewenny				
Ewenny - Priory (I	House) - East Precinct Wal	I		
Treasure	1051			
Monument 🗸	21/1060/GM190 (GLA)G	OS G	rid E	291294
Listed Building \checkmark	25.02.10	19465 OS G	rid N	177791
		UN ON SI SUCCESSION SI SUCCESI		Pond Rond Benedictine. Founded 114
Probably the earlie	est stretch of precinct wall o	constructed of stor	ne rut	ble with two rows of

Probably the earliest stretch of precinct wall constructed of stone rubble with two rows of putlogs. Features include stretches of battlements incorporating arrow loops, wall walk and original C12 West doorway of Priory Church re-set as garden gate in early C19.

Ewenny			
Ewenny - Priory (H	ouse) - Former South Eas	st Tower	
Treasure	1053		
Monument 🔽	21/1060/GM190 (GLA)G	OS Grid	E 291308
Listed Building 🔽	25.02.18	19467 OS Grid	177753
		State	Pond Benedictine. Founded 114 Pond
	f the earliest precinct encl	, E	


An important part of the earliest precinct enclosure of Ewenny Priory. After the Dissolution the rectangular tower was used as a dovecote. The interior has a complete set of stone nesting boxes to battlement level, which is partly corbelled.



Priory House and landscaping of grounds circa 1806. Gateway comprises tall ashlar piers with shallow pyramidal caps surmounted by large stone orb finials, swept metal gates with curved braces, decorative rail and spear finials.

Ewenny							
Ewenny - Prio South Gatehou		ouse) - Garden	Wall Link	ing North a	nd		
Treasure		1050					
Monument	✓				OS Grid E	291160	
Listed Building	✓	25.02.07		19464	OS Grid N	177710	
				0779 0675 1999		Pond	
A straight stret	ch of	wall aligned No	rth / Sout	h which tog	ether with th	ne medieval pred	sinct

A straight stretch of wall aligned North / South which together with the medieval precinct walls creates a roughly rectangular walled enclosure. Rubble wall with overhanging slab coping and two segmental arched doorways. Built circa 1812, part of the remodelling of house and grounds in the early C19.



A rare example of a medieval fish pool used for storing fish caught in the Ewenny River. The circular pool is constructed of dressed stone, the kerb standing a little above ground surface, with a ramped channel to the North. Past exploration has identified a stone basin below the visible courses.

Ewenny					
Ewenny - Priory	(House) - North Ea	ast Precinct Wall			
Treasure	1047				
Monument]		OS Grid E	291222	
Listed Building	25.02.11	19461	OS Grid N	177820	
					Pora Renditivité. Faird
Section of rubble	wall lower than ma	ain defensive pre	cinct wall. Poss	ibly medieval.	

use) - North Gateho	ouse			
1048				
21/1060/GM190 (GI	LA)G	OS Grid E	291149	
25.02.08	19462	OS Grid N	177807	
f late C12 origin, refessings.		779 b.m 0676 p		vertited's over
	1048 21/1060/GM190 (GI 25.02.08	21/1060/GM190 (GLA)G 25.02.08 19462	1048 21/1060/GM190 (GLA)G OS Grid E 25.02.08 19462 OS Grid N Image: State of the state	1048 21/1060/GM190 (GLA)G OS Grid E 291149 25.02.08 19462 OS Grid N 177807 Image: Solution of the

Ewenny								
Ewenny - Prio of Precinct Wa		ouse) - North Tow	er and A	Attached	Stretch			
Treasure		1056						
Monument	\checkmark	21/1060/GM190	(GLA)G		OS Gria	I E	291198	
Listed Building	\checkmark	25.02.17		19470	OS Gria	i N	177831	
Tower of stone		le with some ash		34m	or and the second secon		BULLER ON ALL AND ALL	
		rt of the defensive						ieigni,


Ewenny						
Ewenny - Priory (H	ouse) - Priory B	arn				
Treasure	1049					
Monument				OS Grid E	291172	
Listed Building 🛛 🔽	25.02.04		19463	OS Grid N	177813	
Substantial barn of Welsh slate roof. A				ndered with	ever Monter	Structure of the second

Ewenny			
Ewenny - Priory (He East Precinct Wall	ouse) - Romanesque Ga	ateway in Former	
Treasure	1052		
Monument		OS Grid E	291290
Listed Building 🛛 🗹	25.02.13	19466 OS Grid N	177790
		Provide the middle with	Benédicina Fólindea 1141
	of three orders: the inner ed; stepped imposts, ha		

Ewenny					
Ewenny - Prior	ry (H	ouse) - South Gatehouse			
Treasure		1057			
Monument	✓	21/1060/GM190 (GLA)G	0	S Grid E	291173
Listed Building	✓	25.02.09	19471 0	S Grid N	177712
			73 0676	Poor Bridge	
		constructed of coursed sto ensive enclosure of C12 b			

Ewenny			
Ewenny - Priory (Hous	se) - Stable Court East	Range	
Treasure	1059		
Monument 🗌	<u> </u>	OS Grid E	291216
Listed Building 🔽 25	5.02.14	19473 OS Grid N	177811
			Normal Single Si

Probably built early C19 following remodelling of house in 1806. A symmetrical single storey rectangular building of five equal height round arched carriage bays. Built of rubble with ashlar dressings and hipped Welsh slate roof. Lime plastered interior with floors of flags, cobbles and stone setts.




Ewenny		
Ewenny - Priory (House) - Stable Court Wes	t Range	
Treasure 1060		
Monument 🗆	OS Grid E	291187
Listed Building 25.02.16	19474 OS Grid N	177796
	Euronny R Pan Derfe	Dir And Dir An

Built in 1871 for Thomas Picton Turbervill and modelled on the earlier coach house opposite. This together with the already existing barn, the North stable range, coach house to the East and the entrance gateway to Ewenny Priory House completed the stable court. A symmetrical rectangular building. Of snecked rock faced stone with ashlar dressings and hipped Welsh slate roof with stone bracketed overhanging eaves. Comprises two loose boxes right, a paint shop and a feed store left, with carriage recess in centre. Lime plastered and limewashed with stable tile floor.

Ewenny			
Ewenny - Priory (H	louse) - Top Lodge		
Treasure	802		
Monument	I	OS Grid E	291186
Listed Building \checkmark	25.01.03	11324 OS Grid N	177191
		Nid Prezentia Prezentia Solutional Prezentia	Tog Logge BM 2511 Cantleno Gwene Hall Nouse Hall

Built 1860s, closely modelled on the Priory South gatehouse which was built C12. This lodge could also be by John Prichard. Of rubble with ashlar dressings. Asymmetrical plan of entrance bay left and hexagonal lodge right.

Ewenny			
Ewenny - Priory (H	louse) - West Precinct Wa	ll	
Treasure	1046		
Monument 🔽	21/1060/GM190 (GLA)G	OS Grid E	291118
Listed Building \checkmark	25.02.12	19460 OS Grid N	177743
		0773 5576 9576	Pord
Three stretches of coursed rubble wall at roughly right angles to each other, standing nearly to full height, formerly with battlements; these are mainly completely to the South.			



Ewenny		
Ewenny - Zoar Chapel		
Treasure 1246		
Monument 🗌	OS Gri	1E 290871
Listed Building	OS Gri	177027
		Arvellan Stone Stone Shelter Cont House 7900 Playground Arvellan Control 1000 Nock Nock Shelter Gendle Playground Playground

A former chapel converted for residential use, occupying a prominent position on Wick Road.

Ewenny				
Llampha - Llampha Court and attached ba	arn range			
Treasure 809				
Monument		OS Grid E	292300	
Listed Building 🗹 25.02.20	19457	OS Grid N	175099	

Early C19 house and barns appearing on Ewenny Tithe map 1842 in ownership of William Chute Hayton Gwinnett. Comprises farmhouse and integral service wing left, and attached large barn at right angles to house. Built of rubble with dressed stone dressings, Welsh slate roof with ridge and end stacks to house. Part of Merthyr Mawr Estate.

Ewenny	
Llampha - Llampha Farm Wall - Roy	al Mail Post Box
Treasure 1244	
Monument 🗆 📃	OS Grid E 292283
Listed Building	OS Grid N 175610
	Liampha Farm BM 73.12m 2253
Post box in excellent condition enscril Llampha Farm.	bed GR (George V - 1910-1936) set in wall at

OS Grid E 292385
OS Grid N 175647
Liampha (Llanffa) 75.57 4050 4050 4050 4050 4050 4050 4050 40

Ewenny		
Llampha - Pentre Hwnt		
Treasure 810		
Monument 🗆	OS Grid E	292688
Listed Building	OS Grid N	175612
	Line Kin Market Provide State Provide State Control State	Pentrehwnt

A C17 regional house with a chimney backing onto the entry and outside cross-passage and fireplace stairs.

Ewenny			
Outlying - Medieval	Site		
Treasure	818		
Monument		OS Grid E	292414
Listed Building		OS Grid N	174875
		Carlor Berton Be	Earthworks
	of a number of ploughed ou r building. The site was onc		

Ewenny			
Outlying - Wallas F	arm - Barn and attached	d ranges	
Treasure	805		
Monument		OS Grid	E 291599
Listed Building 🔽	25.02.21	11359 OS Grid	N 175300

Well preserved Vale of Glamorgan mid C19 Barn. Of rubble with dressed quoins and Welsh slate roof. Converted to residential use.