


# Vale of Glamorgan



#### Heritage Treftadaeth LOTTERY FUNDED ARIENNIR GAN Y LOTERI

VALE of GLAMORGAN







CADW



## **Civic Trust for Wales**



Heritage Lottery Fund Suite 5A, Hodge House, Guildhall Place, Cardiff, CF10 1DY

Directorate of Economic and Environmental Regeneration, Docks Office, Barry Dock, Vale of Glamorgan, CF63 4RT

Conservation and Design Team, Docks Office, Barry Dock, Vale of Glamorgan, CF63 4RT

CADW Welsh Assembly Government Plas Carew Unit 5/7 Cefn Coed Parc Nantgarw Cardiff CF15 7QQ

Barry Community Enterprise Centre Skomer Road, Barry CF62 9DA

Civic Trust for Wales 3rd Floor, Empire House, Mount Stuart Square Cardiff CF10 5FN

The Penarth Society 3 Clive Place, Penarth, CF64 1AU

# Vale of Glamorgan County Treasures

#### Foreword

For many years now the recording and protection afforded to the historic environment has been bound within the provisions of a number legislative Acts of Parliament. Indeed, the Vale of Glamorgan has over 100 Scheduled Ancient Monuments, over 700 Listed Buildings and 38 Conservation Areas that are afforded statutory protection by legislation.

However, this system of statutory recognition, by its nature, only takes account of items of exceptional significance. Often there are locally important buildings that although acknowledged not to be of 'national' or 'exceptional' importance, are considered key examples of vernacular architecture or buildings, which have an important local history. It is these buildings which are often the main contributors to local distinctiveness, but which have to date, remained un-surveyed and afforded little recognition or protection.

The original County Treasures project was published by the then South Glamorgan County Council in the late 1970's. It was conceived as a locally adopted inventory of 'special features' in the former County area.

However, as a result of local government restructuring, the changes to local authority boundaries, as well as changes in responsibilities and funding mechanisms the survey was never completed, and as a consequence was not comprehensive in its coverage.

In the three decades that have passed since the original survey was attempted, the loss of a number of local buildings and landmarks, and the redevelopment of unprotected sites make the County Treasures project as relevant today as it was then. This publication is the culmination of the efforts of many individuals and groups who have been generously giving of their knowledge, time and commitment over a nearly ten year period, and without whom the County Treasures project would never have been possible. To all those involved, I extend my heart felt thanks in recognition of a job well done.

We should be proud, therefore, that this version of the County Treasures survey is complete, robust and comprehensive. It is in another respect even more valuable than its predecessor, in that this Inventory has not been compiled by the local authority, but by the communities of the Vale themselves.

Each of the 27 community areas within the Vale were surveyed by a volunteer workforce of local people, teachers, history society members, local Councillors and other interested individuals, who gave willingly and freely of their time to reveal and record the very many items that could conceivably be of architectural and historic interest; and which, further to detailed scrutiny, research and qualification, were considered worthy of inclusion. This inventory, therefore, more than any other provides an account of what is considered of local importance by local people.

The complete Treasures Inventory contains some 1200 entries. It contains a schedule giving the name of each treasure, its description, its current means of statutory protection (where relevant), a grid reference, map and photograph.

This 2007 Inventory should not however be seen as a 'final product', and although it indeed provides an excellent account and record at a fixed point in time, it also provides a framework for future additions and amendments, as more or new buildings become apparent, new information or change occurs.

It is hoped that the Vale of Glamorgan County Treasures Inventory will serve several purposes:

- It will stimulate local, and wider interest, and promote care and maintenance of identified treasures.
- It will act as a valuable educational resource, perhaps allowing local schoolchildren to research locally as well as nationally significant events and buildings.
- It will ensure that treasures are fully regarded in the planning process where they are threatened by development pressures.
- It will stimulate protectionist policies within forthcoming development plans and perhaps the recognition of further areas for statutory designation.

The Vale of Glamorgan Council, Cadw, The Civic Trust for Wales, The Penarth Society, and The Vale Council for Voluntary Services have supported this project.

Every attempt has been made to ensure that this document is as accurate as possible. The survey was undertaken between 2002 and 2007.

All content is © copyright of the Vale of Glamorgan Council and all rights are reserved.

All maps are © Crown copyright and all rights are reserved. Published by the Vale of Glamorgan Council under Licence No. 100023424 2007.

#### Rhagair

Ers llawer o flynyddoedd bellach, mae'r gwaith o gofnodi ac amddiffyn yr amgylchedd hanesyddol yn cael ei reoli o dan amodau nifer o ddeddfau seneddol. Mae dros 100 o Henebion Rhestredig, dros 700 o Adeiladau Rhestredig a 38 o Ardaloedd Cadwraeth ym Mro Morgannwg sy'n cael eu hamddiffyn o dan y gyfraith yn y modd yma.

Serch hynny, mae'n anochel bod system fel hon sydd wedi'i seilio ar gydnabyddiaeth statudol, yn rhoi ystyriaeth i eitemau o bwysigrwydd eithriadol yn unig. Mae hynny'n golygu bod llawer o adeiladau lleol sydd, er nad oes ganddynt unrhyw statws cenedlaethol nac eithriadol, yn dal yn nodedig am eu pensaernïaeth frodorol neu'n bwysig i hanes yr ardal. Yn amlach na pheidio, dyma'r union adeiladau sy'n rhoi cymeriad i ardal er na ddaeth neb i'w hadolygu erioed ac nad oes ganddynt fawr o statws na chynlluniau ar gyfer eu gwarchod.

Hen Gyngor Sir De Morgannwg oedd yn gyfrifol am brosiect gwreiddiol Trysorau'r Sir a gyhoeddwyd ar ddiwedd y 1970au. Bwriad y prosiect oedd llunio rhestr leol o'r holl nodweddion arbennig rhwng ffiniau'r hen sir.

Serch hynny, bu ad-drefnu llywodraeth leol, newid ffiniau awdurdodau lleol a newid cyfrifoldebau staff a threfniadau nawdd yn rhwystr i'r gwaith, ac am na chafodd yr arolwg ei gwblhau erioed, mae'r rhestr yn bell o fod yn gyflawn.

Yn ystod y tri degawd ers cynnal yr arolwg gwreiddiol, mae nifer o adeiladau a nodweddion lleol amlwg wedi diflannu, a safleoedd diamddiffyn wedi'u datblygu, sy'n golygu bod y prosiect yn fwy perthnasol heddiw nag erioed. Ffrwyth ymdrech nifer o unigolion a grwpiau ymroddgar a fu'n rhoi'n hael o'u hamser a'u gwybodaeth am bron i ddeng mlynedd, yw'r cyhoeddiad hwn. Heb eu cymorth, ni fuasai'n bosibl cynnal prosiect Trysorau'r Sir o gwbl, a hoffwn ddiolch o galon i bawb am ddod i ben â'r gwaith mor dda.

Mae pob rheswm i ni fod yn falch o'r fersiwn cyflawn, cadarn a chynhwysfawr hwn o'r arolwg ar Drysorau'r Sir. Mae'n fwy gwerthfawr fyth na'r un flaenorol hefyd am mai cymunedau'r Fro eu hunain a fu'n ei lunio'n hytrach na'r awdurdod lleol.

Cafodd pob un o'r 27 cymuned yn y Fro ei hadolygu gan dîm gwirfoddol o bobl leol, athrawon, aelodau cymdeithasau hanesyddol, Cynghorwyr lleol a rhai eraill â diddordeb yn y maes. Rhoesant yn hael o'u hamser heb dâl er mwyn dod o hyd i'r holl eitemau a allai fod o ddiddordeb pensaernïol neu hanesyddol, a'u cofnodi. Cafodd y rhai teilwng eu hychwanegu at y rhestr ar ôl llawer o waith ymchwil ac archwilio manwl. Dyma'r rhestr felly sy'n adlewyrchu orau'r eitemau sydd o bwys gan bobl yn eu hardaloedd eu hunain.

Mae 1200 o eitemau i gyd ar y rhestr drysorau gyflawn. Mae pob cofnod yn cynnwys enw'r eitem, disgrifiad ohoni, y ddarpariaeth sydd ar gael o dan y gyfraith ar gyfer ei gwarchod (pan fo hynny'n berthnasol), cyfeirnod grid, map a llun.

Serch hynny, ni ddylid ystyried rhestr 2007 yn rhestr gyflawn o bell ffordd. Er ei bod yn adroddiad ardderchog ar y sefyllfa ar adeg benodol, mae'n bwysig ei gweld hefyd fel fframwaith ar gyfer addasu'r rhestr wrth i'r sefyllfa newid neu i adeiladau neu wybodaeth newydd ddod i'r golwg.

Rydym yn gobeithio y bydd rhestr Trysorau Sir Bro Morgannwg yn:

- ennyn diddordeb y gymuned leol a'r gymuned ehangach yn y trysorau hyn ac yn annog pobl i ofalu amdanynt a'u cadw mewn cyflwr da.
- helpu'n sylweddol gydag addysg plant ysgol drwy roi cyfle iddynt ymchwilio i ddigwyddiadau ac adeiladau sydd o bwys lleol yn ogystal â chenedlaethol.
- sicrhau bod pob ystyriaeth yn cael ei rhoi i'r trysorau wrth gynllunio pan fo perygl i waith datblygu amharu arnynt.
- atgyfnerthu'r polisïau gwarchod yn y cynlluniau datblygu nesaf a helpu i sicrhau bod mwy o ardaloedd yn cael eu dynodi'n statudol.

Mae Cyngor Bro Morgannwg, Cadw, Ymddiriedolaeth Ddinesig Cymru, Cymdeithas Penarth a Chyngor Gwasanaethau Gwirfoddol y Fro i gyd wedi cefnogi'r prosiect hwn..

Gwnaethpwyd pob ymgais i sicrhau bod y ddogfen hon yn fanwl gywir.

Mae pob map yn cael ei ddiogelu gan hawlfraint y Goron (H) a chedwir pob hawl. Cyhoeddwyd y ddogfen gan Gyngor Bro Morgannwg o dan Rif Trwyddedu 100023424 2007.

#### **List of Contributors**

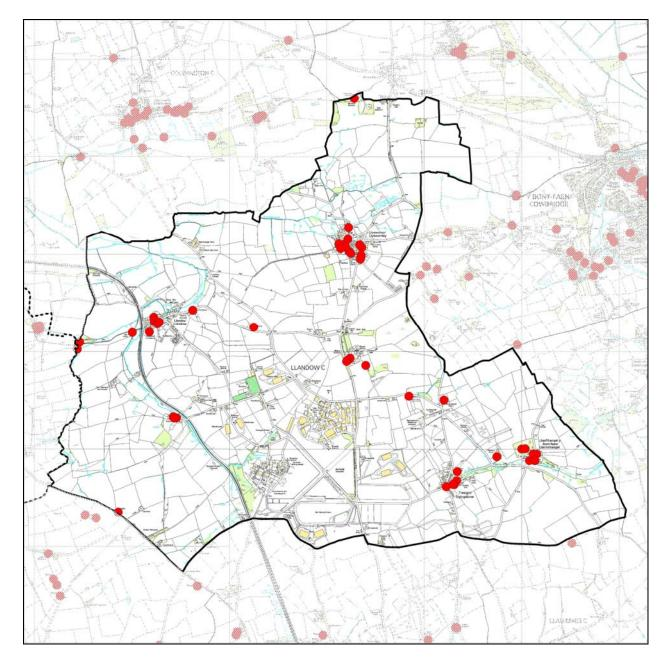
Steering Group	Ray Caple (Chairman) Audrey Poole Graham Robertson Richard Cole Nick Lloyd Gareth Kiddie
Community	Volunteer Correspondent
Barry	Alun Thomas
	Gerald Gracey-Cox
	Peta Goodwin
	Paul Goodwin
Colwinston	Robert Gwyn Thomas
Cowbridge	Stan Lane
Dinas Powys	Dr.Peter Elmes
	Betti Digby
	Robin Digby
Ewenny	Cllr.Guy Shackell
	Cllr.Lyn Ware
Llancarfan	John Gunson
Llandough	Cllr.Michael Edwards
	Cllr.Brian Hill
Llandow	Robert Gwyn Thomas
Llanfair	Hilary Thomas
Llangan	Ray Caple
Llanmaes	Nigel Williams
Llantwit Major	Vivian Kelly
	Lyn Rees
Michaelston-le-Pit	Joanne Powell
Penarth	Dr.Sam Romaya
	Audrey Poole
	Bill Simpson
	Diana Mead
	Mike Evans
Pendoylan	Dr.Edward Coles
	Dr.Lisa Coles

Penllyn	Ray Caple
	Brian Gillard
	Cathie Brooks
	Ann Jarvis
Peterston-super-Ely	Dennis Nottage
	Mike Ponting
Rhoose	Barry Atkinson
St.Athan	Barry Atkinson
St.Brides Major	Cllr.Pat Bevan Morgan
	Cllr.Kathleen Mepham
	Cllr.Peter Mepham
St.Donats	John Morgan
St.Georges & St.Brides	Maureen Glover
St.Nicholas	Wendy Lowe
	Suzanne Palmer
Sully	Cllr.Raymond Cox
	Cllr.Janice Bolland
Welsh St.Donats	Liam Ginn
	Vicky Pearce
Wenvoe	Stephen Jones
Wick	Cllr.Philip Thomas
	Pauline Thomas
Other contributors	Lindsay Cuddy
	Sue Gell
	Oliver Leonard
	Gareth Scott
	Bev Searle
	Peter D J Thomas
	Janet West
	Chris Williams

### **Explanation of entries**

Community	
Treasure name	Treasure reference
Treasure     Monument       Monument     Monument reference       Listed Building     VoG ref     Cadwing	OS Grid E
Photograph	Мар
Summary description	

Community	The community in which the treasure can be found
Treasure Name	The name of the treasure. This is broken down to include the locality,
	the street and the individual building where applicable.
Treasure	Unique reference number for each treasure.
Reference	
Monument	Reference number given to scheduled monuments by Cadw.
Listed Building	Reference numbers given to listed buildings by the Vale of Glamorgan
	Council and Cadw.
OS Grid	The eastings and northings of each treasure.
Photograph	A photograph of each treasure.
Мар	A map of each treasure.
Summary Description	A brief description of each treasure.



#### Llandow



Llandow					
Llandow - Church F	armhouse (The C	Glebe)			
Treasure	408				
Monument 🗌			<b>OS Grid E</b>	292999	
Listed Building 🔽	07.01.02	13149	OS Grid N	173200	
				Tritiny Church 12 5	TCB
A splendid medieva medieval cross pass doorways on the fro	sage (possibly wit	th open hall) with	dressed stone	e, two centred arc	

Llandow	
Llandow - Church of the Holy Trinity	
Treasure 406	
Monument 🗆	<b>OS Grid E</b> 294229
Listed Building 07.01.01	13148 <b>OS Grid N</b> 173323
	Church Farm Hall Cesage Hol Trinity Church & TOB State Hol Trinity Church & TOB State Salos Salos Salos Great House

A church of the C12-C13 origin with some perpendicular features. The distinctive saddleback tower is a feature of many churches of South Glamorgan and they are thought to have doubled as lookout towers in the days when Glamorgan was prone to invasion.

Llandow			
	f the Holy Trinity - Cross	Socket Stone and	
Treasure Monument 🗌 Listed Building	407	OS Grid E OS Grid N	294229 173309
			Hall Cottage Hall Cottage Trinity On the Store of the Sto
	nedieval cross-socket st estroyed during the two i		

Llandow			
Llandow - Franklen Farm			
Treasure 733			
Monument 🗆	OS Grid E	293463	
Listed Building	OS Grid N	173096	
	L L L L L L L L L L L L L L L L L L L	Franklen Farm	5312 65.5m

Was part of the Colonel Franklen Estate who at one time owned all the Clemenstone during the C19.

Llandow			
Llandow - Great Ho	ouse		
Treasure	409		
Monument 🗌		OS Grid E	294200
Listed Building 🔽	07.01.03	13147 <b>OS Grid N</b>	173200
		HOY TINIY CIVIT HOY TINIY CIVIT 3. 1. 1. 1. 1. 1. 1. 1. 1. 1. 1. 1. 1. 1.	h 7CB 10 Ty Gree Durse Great House B

The "Great House" of the village. The building dates from the C17 with some later alterations. Internally some Tudor-arched doorways survive and in the rear, a stone stair at the side of a large fireplace.

Llandow		
Llandow - Great House - Barn to the East		
<b>Treasure</b> 1135		
Monument 🗆	<b>OS Grid E</b> 294280	
Listed Building 🔽 07.01.04	16458 <b>OS Grid N</b> 173303	
C18 three-bay barn with steeply pitched roo	Church Farm Hall Hall Hall Hall Hall Hall Hall Hal	

C18, three-bay barn with steeply pitched roof clad in corrugated asbestos. Listed grade II for group value with the Great House.

Llandow		
Llandow - Llan	dow Castle Ringwork	
Treasure Monument Listed Building	1377       ✓     6907/GM515 (GLA)	OS Grid E 294180 OS Grid N 173192
	Earthwork (remains of)	0626 BM 55.37m Droft BM 55.37m BM 55
	ork, is in a slightly elevated area of Winchester in 1262. No trac	just SSW of church. A knight's fee was held es on ground of ringwork.

Llandow		
Llandow - The Lodge		
Treasure 416		
Monument 🗆	OS Grid E	294004
Listed Building	OS Grid N	173195
		CCCS CC CCS CC CCS
Victorian stone-built lodge at entrance to former Cler pitched slate roof and interesting gable and chimney		

Llandow					
Llandow - Ty-Fi	ry Farm				
Treasure	413				
Monument			OS Grid E	294624	
Listed Building	☑ 07.01.05	16459	OS Grid N	173425	
			naring BM 53.82m Mary	Ty Fry Farm 6538 6236	64. Br
Probably C18. F of Glamorgan.	House, barn and stab	les, representing a	typical farmi	ing complex of the	Vale

Llandow			
Llanmihangel - (Plas) Llanmi	nangel Place		
Treasure64Monument□Listed Building✓07.02.20	13136		8113 1947
Glamorgan mansion. A picture castellated. Slate roofs, stone elevations.	esque, C16, rambling mai	Landidaria di Altaria	rigin, partly

Llandow				
Llanmihangel - to the East	(Plas) Llanmihangel Pla	ace - Barn and Stat	oles	
Treasure	1133			
Monument			<b>OS Grid E</b> 298	152
Listed Building	✔ 07.02.40	13436	OS Grid N 1719	947
Fine multi-baye	d barn associated with		Sice Dran M 52 200	1984
	urrounds. Converted to		CT7 TOOL ITUSS	

Llandow			
Llanmihangel - (Plas)	Llanmihangel Place -	Garden	
Treasure	2463		
Monument 🗌		OS Grid E	298061
Listed Building		OS Grid N	171964
Exceptionally rare surv	vival, intact and largely	unaltered, of a formal	garden and orchard of

Exceptionally rare survival, intact and largely unaltered, of a formal garden and orchard of the C17, probably with earlier C16 elements. It is complete with terraces, steps and yewlined walks. The situation is unspoilt and remarkable, in a hidden valley with adjoining outbuildings, church, stream and former fishpond. Listed Grade II\* in Register of Landscapes, Parks and Gardens of Special Interest in Wales.

Llandow	
Llanmihangel - (Plas) Llanmihangel Place - Yew Tree Steps and Terrace	
	rid E 298000 rid N 172000
Formal terraces planted with 300 yew trees to a design by John said to have been planted by Queen Anne, although it is mostly flights of stone steps and a plantation of double rows of trees in cross. No public access.	y of earlier origin. Broad
Llandow	

Llanmihangel - Cl	nurch of St. Michael - Cro	ss in Churchyard	
Treasure	644		
Monument	I	OS Grid E	298135
Listed Building		OS Grid N	171865
		St Anne Well St Anne Well St James Well Stuce St Anne Well Stuce St Anne Well Stuce St Anne Well Stuce St Anne Well State Stat	0989 (Llanitha BM 52.87m 54 Nichael's Church 1489 1889 Crass (renation 97) 1984 Pond Bay

The socket stone of former Calvary is all that remains of a medieval cross. Mounted on a single step stone.



Of C13 and C14 origin with C15 nave and chancel. C19 South porch, slender West tower with saddleback roof. There are single, plain bell chamber openings and cross-loop openings in each face of the tower. Other windows are trefoiled single lancets and square-headed Perpendicular with cusped lights. Tomb of Grefith Grant, 1593. One of the earliest recorded rectors was Norris, 1234.

Llandow			
Llanmihangel - Re	ctory Farm		
Treasure	1134		
Monument 🗌		OS Grid E	297744
Listed Building $\checkmark$	07.02.60	16463 <b>OS Grid N</b>	171919
		a tonominangen	0.5m Well 56.4m 68.2m
Mid C19 rectory in I	muscular Gothic manner a	appearing on the Ordna	ance Survey map of

Mid C19 rectory in muscular Gothic manner appearing on the Ordnance Survey map of 1876, possibly the work of Prichard and Seddon, diocesan architects.Listed grade II as a good example of a high Victorian Gothic style rectory.

Llandow					
Llanmihangel - St. Ar	nne's Well (Anu'	s Well)			
Treasure [ Monument ] Listed Building []	642	16462	OS Grid E OS Grid N	298079	]
C16 or earlier. This re Place orchard. The warelief and placed in th	ater once flowed	from the breasts	e former grou	SSST BUES287 BUES287 Drain SSC SSST BUES287 Drain Drain SSC SST BUES287 Drain Drain SSC SST BUES287 Drain Drain SSC SST Drain SSC SST Drain SSC SST Drain SSC SST Drain SSC SST Drain SSC SST Drain SSC SST SST SSC SST SST SST SST SSC SST SST	

Llandow			
Llysworney - Carne	Arms		
Treasure	394		
Monument		OS Grid E	296353
Listed Building $\Box$		OS Grid N	173988
		Cross Farm Cross	V Berlan Come The Market Arrige Barn

A C17, three-unit "chimney backing onto the entry plan", which has been much altered externally. Internally Tudor-arched doorways survive to the doorway by the fireplace and to the winding stone stair. Fine open fireplace with timber bressumer and dressed stone jambs. Most of the main beams of the ceiling remain intact.


Llandow					
Llysworney - Carne	e Arms - Milepost				
Treasure	391				
Monument 🗌			OS Grid E	296341	I
Listed Building 🔽	07.03.06	16467	OS Grid N	173974	I
PENCOED STATION 6 		House	The dig	Berlian Berlian Cerne Barl Cerne Barl Cerne Barl Barl Barl Barl Barl Barl Barl Barl	XX

Mid C19. Made of cast iron. Downward pointing apex with the words "Pencoed Station 6", left hand narrow vertical portion with the words "Llantwit 3 1/4 miles", right hand portion with words "Bridgend 6 miles".

Llandow					
Llysworney - Churc	h of St. Tydfil				
Treasure	388				
Monument 🗌			OS Grid E	296184	
Listed Building 🔽	07.03.01	13163	OS Grid N	174103	
		See the second sec	Barrier BarryLan Barry Barry Barry Barry Barry File File File File File File File File	Velig Casigo BM 55.83m St Tydfl's Church St Tydfl's Church Casigo Dillis Church Casigo Dillis Church Casigo Dillis Church Casigo Dillis Church	orand Catego
A splendid C13 chu massive central un- windows mostly rest	buttressed tower	r with plain parap	et. Triple lanc	et East window, c	ther

Llandow			
Llysworney - Corner	r House		
Treasure	405		
Monument		OS Grid E	296344
Listed Building		OS Grid N	173948
		Cross Farm Cross Farm Cross Farm	B B Carrent Carrent B Carrent B Carrent B Carrent Carrent B Carrent Ca
	units, with the chimney bac vay to the winding stone st		

Llandow	
Llysworney - Dyffryn Maelog	
Treasure 396	
Monument	<b>OS Grid E</b> 296124
Listed Building	<b>OS Grid N</b> 174105
	Portros Porto
A C17, single unit, gable entry house with a	winding stone stair at the side of the fireplace.



Chapel. Small non-conformist chapel of oblong plan, rendered elevations, originally painted white. Slated pitched roof. Two tall pointed arched windows to the front (N) elevation with intersecting glazing bars over small paned sashes, flanking a small, later porch. Identical matching pairs of windows to the E and S elevations, fragments of dark blue glazing to tracery still evident. E elevation has evidence of former central two-centred doorway, now blocked. The W elevation is unlit. Now in residential use.

Llandow		
Llysworney - Former Church School		
Treasure 401		
Monument 🗆	OS Grid E	296193
Listed Building 🔽 07.03.04	16464 OS Grid N	174074
Earmer Church School Erected in 1858 by t	Pogeins Pose	Weil Conse BM 55.8m Tydfil's Conse C

Former Church School. Erected in 1858 by the Carne family of Nash Manor. Now converted into a house. The building is in two main sections; the principal one facing East has three stepped gable slate roofs with eyebrow windows. Three square stacks with coping. Bellcote.

Llandow			
Llysworney - Keeper	's House		
Treasure	390		
Monument 🗆		OS Grid E	296247
Listed Building $\Box$		OS Grid N	174008
	V C18 date with simple	Franklen House Pond	Hencollage

A small house of early C18 date with simple roughcast facades, fenestration with traditional casement windows. The building has a lobby entry plan, with a small bake house added at the entry end.

Llandow	
Llysworney - Moat Farm House	
Treasure 392	
Monument	<b>OS Grid E</b> 296223
Listed Building	<b>OS Grid N</b> 174277
	Stembridge Brook Purper Purper House To To To To To To To To To To To To To

A C17 century farmhouse with a "chimney backing onto the entry plan", with a stone stair at the side of the fireplace. Colour washed, slate roof. One of the older farmhouses in the area, standing within a historically very important moat of a homestead site. A C17 coin hoard in a buckskin gauntlet was discovered in the thatch of this building in the C19.

Llandow				
Llysworney - Myny	rdd Bychan Camp			
Treasure	404			
Monument 🗸	21/0119/GM076 (GLA)	OS Grid E	296297	I
Listed Building $\Box$		OS Grid N	175620	I
skellener (site of)		Settlem (site c 3) 222 Tink 222 Tink Wrydd Bychan		
1749 it became cle	which has been occupied from ar that there were three phase I, Iron Age C AD 50-120. Pha	es of occupation: Pl	nase I, Iron Age E	

Llandow			
Llysworney - Old S	Sheep Washery		
Treasure	387		
Monument		OS Grid E	296216
Listed Building 🔽	07.03.03	13403 <b>OS Grid N</b>	174154
		Duftyin Maries Detryin Maries Detryin Detryin Maries Detryin Detryin Detryin Maries Detryin Maries Detryin Maries Detryin Maries Detryin Maries Detryin Maries Detryin	ge 55.49m Cherch Cherch Cossp Cherch Cossp Cherch Cossp Cherch Cossp Cherch Cossp Cherch
roof of two bays wit	tructure, one of the few re th corrugated cladding an the stream passes throug	d a small stack at the N	orth end. The building

Llandow			
Llysworney - White	Gables		
Treasure Monument 🗆	397	OS Grid	E 296358
Listed Building		OS Grid	N 174067
		A Constant of the constant of	Pen-y-lan Cottage
		ous later additions. The r at the side of the mai	
Llandow Llysworney - Wolf H	louse		
Treasure	398		
Monument 🗌		OS Grid	E 296337
Listed Building $\Box$		OS Grid	N 174094



Partly C17 house with Georgian additions, which has been modernised. The house is divided into two units, former agricultural unit to the West now converted as part of the main house unit to the East. The main house has a symmetrical façade, moulded architraves, slate roof and porch.

Llandow				
Llysworney House	(Great House)			
Treasure	389			
Monument 🗌		OS	Grid E	296227
Listed Building 🛛 🔽	07.03.02	16466 <b>OS</b>	Grid N	174027
		Partiles Partiles Partiles Partiles Partiles Partiles Partiles Partiles Partiles Partiles Partiles		Consol Dilling Dilling Consol Dilling Consol

The traditional "Great House" of the village which still retains some internal features and an uncluttered external fenestration of C18 date. The house is of three units of the late C16 which has been largely rebuilt with a raised roof circa 1700. At the rear an arched headed window with hollow chamfered mullions survive. Internally most of the ground floor beams remain in situ. The East room has a bolection-moulded fireplace and shutters.

Llandow					
Nash Manor					
Treasure 10	)96				
Monument	U	OS G	rid E 🛛 2	96262	
Listed Building 🔽 07.04.0	)1	13138 <b>OS G</b>	rid N 1	72930	
		BM 96.55m	Kash otage Carne House The Pheasant House	Nah House CoedyBryn Strading House Nichol House Nah Manor	East

Manor House. Two-storey and attic with rendered elevations. Largely built of local limestone but brick to later W wing; sandstone window dressings and slate roofs - formerly stone tiled. Hoodmolds to all windows, mostly small-pane, timber frame and sashes but some courtyard windows have sunk-chamfered stone mullions. In its present form Nash Manor is of H-shaped plan with an enclosed courtyard to the N. The C17 house would however, have been T-shaped with a hall block and parlour cross-wing. Centre block of earlier origins.

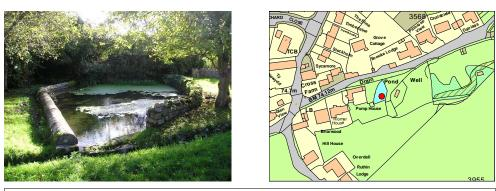
Llandow							
Nash Manor -	Phe	asant House					
Treasure		1097					
Monument					OS Grid E	296210	
Listed Building	$\checkmark$	07.04.02		13485	OS Grid N	172911	
					BM 96.55m	Cottage House	edyBryn Stradling House
Drobably C18	Doo	angular rubbl	o sinalo sto	rov building	Slate roof	and stone chim	nov

Probably C18. Rectangular rubble single storey building. Slate roof and stone chimney stack to W gable end. Entrance is on the S side with square- headed doorway beside a window; timber lintels. The E gable end facing the house has cross-frame window with reused ornately carved timber-frame (C19?) including dentilled jambs and ogee-headed lights. One window to the N. Substantially extended and converted to residential use.

Llandow	
Nash Manor - Pigeon House	
Treasure 1098	
Monument 🗆	<b>OS Grid E</b> 296206
Listed Building	<b>OS Grid N</b> 172910
	BM 96.55m
The former Pigeon House is immediately beside the ro	padside boundary wall to the W of the

The former Pigeon House is immediately beside the roadside boundary wall to the W of the main house; linked to the Pheasant House by a courtyard wall. Square, rubble building with pyramidal slate roof. Now converted to residential use, and attached to Pheasant House.

Llandow						
Nash Manor F	Round	Barrow				
Treasure Monument Listed Building		419 21/1700/GM106	(GLA)	OS Grid E OS Grid N	296407 172859	]
A Bronze Age in the county.	possi	ble burial mound,	, though its sl	nape is not typical	of other round ba	arrows
Llandow						
Sigingstone -	Castl	e Pond				
Treasure		627				
Monument				OS Grid E	297305	
Listed Buildina				OS Grid N	171632	



Formerly the principle watering place for animals of surrounding farms. Pond is fed by an underground spring.

Llandow						
Sigingstone - Gree	n Farm					
Treasure	653					
Monument 🗌				OS Grid E	297339	
Listed Building	07.05.01	16		OS Grid N	171766	
Puilt circo 1600 Lo				I Sub Sta	3877 Green Farm	4422 Spr Spring -
Built circa 1600. La floors. Timber stairs Beamed ceiling and	s in projecting win	ng, with dress				
Llandow						
Sigingstone - Mem	orial to Llandow /	Air Disaster (	(1950)			
Treasure	868					
				OS Grid E	297295	
Monument					171633	
Listed Building				OS Grid N	17 1055	
			Tree Participation of the second seco	Riomar House Briarwood Hill House	rdell	
Inscribed memorial mark the 40th anniv Tudor crashed on la	ersary of the Lla	ndow Air Dis	aster, 12th	n March 1	950, when an <i>i</i>	

Llandow					
Sigingstone - N	Moorshead Farm				
Treasure	656				
Monument			OS Grid E	297201	
Listed Building			OS Grid N	172503	
	with lobby and sta		1057 USA Beam	and coilings. Built	
A two-unit hous	e with lobby and sta	ir in a projecting	structure. Beam	ied ceilings. Built	C16

A two-unit house with lobby and stair in a projecting structure. Beamed ceilings. Built C16 as a home farm to Plas Llanmihangel. Modernised with additions. Former barns to the farm have now been converted into small holiday cottages.

Llandow	
Sigingstone - Pump House	
Treasure 623	
Monument 🗆	<b>OS Grid E</b> 297278
Listed Building	<b>OS Grid N</b> 171636
	TCB Sycanore Sycanore Sycanore Sycanore Sycanore Sycanore Drain Port Purper Drain Pond Well Sycanore Purper Drain Pond Well Sycanore Purper Purper Sycanore Purper Purper Sycanore Purper Sycanore Purper Purper Sycanore Purper Purper Sycanore Purper Sycanore Purper Sycanore Purper Sycanore Purper Sycanore Purper Sycanore Purper Sycanore Purper Sycanore Purper Sycanore Purper Sycanore Purper Sycanore Purper Sycanore Purper Sycanore Sycanore Purper Sycanore Sy

C18 house formerly a public house. Pigsty converted into garage. Village pump situated outside the cottage.

Briarwood Hill House

Llandow	
Sigingstone - Wilton House	
Treasure 622	
Monument 🗆	<b>OS Grid E</b> 296842
Listed Building	<b>OS Grid N</b> 172542
	Pord

ceiling over the hall.

TTP

L

A three-unit house of circa 1650 with an added kitchen unit and barn. Baffle entrance at the side of the main central fireplace. Winding stone stair and reed moulded joists to the double

 Llandow

 Outlying - Round Barrows West of Cant-Erw

 Treasure
 2244

 Monument
 21/1658/GM111 (GLA)
 OS Grid E
 293631

 Listed Building
 0S Grid N
 171287

 Itsted Building
 0S Grid N
 171287

Llandow							
Outlying - Rou	nd Ba	arrows West of	Cant-Erw				
Treasure Monument Listed Building		2245 21/1658/GM11	1 (GLA)	OS Gri OS Gri		293631 171287	
Scheduled And	cient	Turnell Turnell Monument - On	e of three ro	und barrows. Also	o in	St Donats Comm	unity.

Llandow			
Outlying - Round B	arrows West of Cant-Erw		
Treasure	2246		
Monument 🗸	21/1658/GM111 (GLA)	OS Grid E	293858
Listed Building $\Box$		OS Grid N	171349
88 8 220	urador De se de la companya de la compan		
Scheduled Ancient	Monument - One of three r	ound barrows. Also in	St Donats Community.

Llandow						
Outlying - Sutton Fa	arm - Outbuildir	ng to the no	orth west			
Treasure	411					
Monument 🗌				OS Grid E	294400	
Listed Building 🔽	07.06.02		13422	OS Grid N	172299	
			Pont	Sutter Blood	Sution services	MP 12.5 Orago Trasfin
Two storey barn, pa as cow house.	artly late C16th/	early C17tl	h, later alter	ations inclu	ude internal fl	loor for use

Llandow					
Outlying - Sutton Fa	armhouse				
Treasure	410				
Monument 🗌			DS Grid E	294400	]
Listed Building 🔽	07.06.01	13151	)S Grid N	172320	]
					C Sur
A substantial late C	16 house that was prob	bly built by Edu	and Turk	onvilla The hour	

A substantial late C16 house that was probably built by Edward Turberville. The house is roughly "L" shaped in plan; two storeys and irregular elevations.

Llandow					
Outlying - Sutton	Farmhouse - Small Out	building to the w	vest		
Treasure Monument Listed Building	1138       07.06.03	13423		294397 172311	]
		Porte	Sution Brook	Pord FB	g 125 Pan
	elter or stable converte p corrugated iron roof,				gin.

Llandow			
Outlying - The Re	ectory		
Treasure Monument [ Listed Building ]	1136       □       07.01.06	OS Grid E 16460 OS Grid N	295250 173249
		1428	esa esa esa esa esa esa esa esa esa esa
Small mid C19 co	ountry house in a simple la	te Georgian style, locate	ed in open countryside.

Small mid C19 country house in a simple late Georgian style, located in open countryside. Two-storey. Listed as a good example of a mid C19 small country house with wellpreserved historic character.