


# Vale of Glamorgan



#### Heritage Treftadaeth LOTTERY FUNDED ARIENNIR GAN Y LOTERI

VALE of GLAMORGAN







CADW



## **Civic Trust for Wales**



Heritage Lottery Fund Suite 5A, Hodge House, Guildhall Place, Cardiff, CF10 1DY

Directorate of Economic and Environmental Regeneration, Docks Office, Barry Dock, Vale of Glamorgan, CF63 4RT

Conservation and Design Team, Docks Office, Barry Dock, Vale of Glamorgan, CF63 4RT

CADW Welsh Assembly Government Plas Carew Unit 5/7 Cefn Coed Parc Nantgarw Cardiff CF15 7QQ

Barry Community Enterprise Centre Skomer Road, Barry CF62 9DA

Civic Trust for Wales 3rd Floor, Empire House, Mount Stuart Square Cardiff CF10 5FN

The Penarth Society 3 Clive Place, Penarth, CF64 1AU

# Vale of Glamorgan County Treasures

#### Foreword

For many years now the recording and protection afforded to the historic environment has been bound within the provisions of a number legislative Acts of Parliament. Indeed, the Vale of Glamorgan has over 100 Scheduled Ancient Monuments, over 700 Listed Buildings and 38 Conservation Areas that are afforded statutory protection by legislation.

However, this system of statutory recognition, by its nature, only takes account of items of exceptional significance. Often there are locally important buildings that although acknowledged not to be of 'national' or 'exceptional' importance, are considered key examples of vernacular architecture or buildings, which have an important local history. It is these buildings which are often the main contributors to local distinctiveness, but which have to date, remained un-surveyed and afforded little recognition or protection.

The original County Treasures project was published by the then South Glamorgan County Council in the late 1970's. It was conceived as a locally adopted inventory of 'special features' in the former County area.

However, as a result of local government restructuring, the changes to local authority boundaries, as well as changes in responsibilities and funding mechanisms the survey was never completed, and as a consequence was not comprehensive in its coverage.

In the three decades that have passed since the original survey was attempted, the loss of a number of local buildings and landmarks, and the redevelopment of unprotected sites make the County Treasures project as relevant today as it was then. This publication is the culmination of the efforts of many individuals and groups who have been generously giving of their knowledge, time and commitment over a nearly ten year period, and without whom the County Treasures project would never have been possible. To all those involved, I extend my heart felt thanks in recognition of a job well done.

We should be proud, therefore, that this version of the County Treasures survey is complete, robust and comprehensive. It is in another respect even more valuable than its predecessor, in that this Inventory has not been compiled by the local authority, but by the communities of the Vale themselves.

Each of the 27 community areas within the Vale were surveyed by a volunteer workforce of local people, teachers, history society members, local Councillors and other interested individuals, who gave willingly and freely of their time to reveal and record the very many items that could conceivably be of architectural and historic interest; and which, further to detailed scrutiny, research and qualification, were considered worthy of inclusion. This inventory, therefore, more than any other provides an account of what is considered of local importance by local people.

The complete Treasures Inventory contains some 1200 entries. It contains a schedule giving the name of each treasure, its description, its current means of statutory protection (where relevant), a grid reference, map and photograph.

This 2007 Inventory should not however be seen as a 'final product', and although it indeed provides an excellent account and record at a fixed point in time, it also provides a framework for future additions and amendments, as more or new buildings become apparent, new information or change occurs.

It is hoped that the Vale of Glamorgan County Treasures Inventory will serve several purposes:

- It will stimulate local, and wider interest, and promote care and maintenance of identified treasures.
- It will act as a valuable educational resource, perhaps allowing local schoolchildren to research locally as well as nationally significant events and buildings.
- It will ensure that treasures are fully regarded in the planning process where they are threatened by development pressures.
- It will stimulate protectionist policies within forthcoming development plans and perhaps the recognition of further areas for statutory designation.

The Vale of Glamorgan Council, Cadw, The Civic Trust for Wales, The Penarth Society, and The Vale Council for Voluntary Services have supported this project.

Every attempt has been made to ensure that this document is as accurate as possible. The survey was undertaken between 2002 and 2007.

All content is © copyright of the Vale of Glamorgan Council and all rights are reserved.

All maps are © Crown copyright and all rights are reserved. Published by the Vale of Glamorgan Council under Licence No. 100023424 2007.

#### Rhagair

Ers llawer o flynyddoedd bellach, mae'r gwaith o gofnodi ac amddiffyn yr amgylchedd hanesyddol yn cael ei reoli o dan amodau nifer o ddeddfau seneddol. Mae dros 100 o Henebion Rhestredig, dros 700 o Adeiladau Rhestredig a 38 o Ardaloedd Cadwraeth ym Mro Morgannwg sy'n cael eu hamddiffyn o dan y gyfraith yn y modd yma.

Serch hynny, mae'n anochel bod system fel hon sydd wedi'i seilio ar gydnabyddiaeth statudol, yn rhoi ystyriaeth i eitemau o bwysigrwydd eithriadol yn unig. Mae hynny'n golygu bod llawer o adeiladau lleol sydd, er nad oes ganddynt unrhyw statws cenedlaethol nac eithriadol, yn dal yn nodedig am eu pensaernïaeth frodorol neu'n bwysig i hanes yr ardal. Yn amlach na pheidio, dyma'r union adeiladau sy'n rhoi cymeriad i ardal er na ddaeth neb i'w hadolygu erioed ac nad oes ganddynt fawr o statws na chynlluniau ar gyfer eu gwarchod.

Hen Gyngor Sir De Morgannwg oedd yn gyfrifol am brosiect gwreiddiol Trysorau'r Sir a gyhoeddwyd ar ddiwedd y 1970au. Bwriad y prosiect oedd llunio rhestr leol o'r holl nodweddion arbennig rhwng ffiniau'r hen sir.

Serch hynny, bu ad-drefnu llywodraeth leol, newid ffiniau awdurdodau lleol a newid cyfrifoldebau staff a threfniadau nawdd yn rhwystr i'r gwaith, ac am na chafodd yr arolwg ei gwblhau erioed, mae'r rhestr yn bell o fod yn gyflawn.

Yn ystod y tri degawd ers cynnal yr arolwg gwreiddiol, mae nifer o adeiladau a nodweddion lleol amlwg wedi diflannu, a safleoedd diamddiffyn wedi'u datblygu, sy'n golygu bod y prosiect yn fwy perthnasol heddiw nag erioed. Ffrwyth ymdrech nifer o unigolion a grwpiau ymroddgar a fu'n rhoi'n hael o'u hamser a'u gwybodaeth am bron i ddeng mlynedd, yw'r cyhoeddiad hwn. Heb eu cymorth, ni fuasai'n bosibl cynnal prosiect Trysorau'r Sir o gwbl, a hoffwn ddiolch o galon i bawb am ddod i ben â'r gwaith mor dda.

Mae pob rheswm i ni fod yn falch o'r fersiwn cyflawn, cadarn a chynhwysfawr hwn o'r arolwg ar Drysorau'r Sir. Mae'n fwy gwerthfawr fyth na'r un flaenorol hefyd am mai cymunedau'r Fro eu hunain a fu'n ei lunio'n hytrach na'r awdurdod lleol.

Cafodd pob un o'r 27 cymuned yn y Fro ei hadolygu gan dîm gwirfoddol o bobl leol, athrawon, aelodau cymdeithasau hanesyddol, Cynghorwyr lleol a rhai eraill â diddordeb yn y maes. Rhoesant yn hael o'u hamser heb dâl er mwyn dod o hyd i'r holl eitemau a allai fod o ddiddordeb pensaernïol neu hanesyddol, a'u cofnodi. Cafodd y rhai teilwng eu hychwanegu at y rhestr ar ôl llawer o waith ymchwil ac archwilio manwl. Dyma'r rhestr felly sy'n adlewyrchu orau'r eitemau sydd o bwys gan bobl yn eu hardaloedd eu hunain.

Mae 1200 o eitemau i gyd ar y rhestr drysorau gyflawn. Mae pob cofnod yn cynnwys enw'r eitem, disgrifiad ohoni, y ddarpariaeth sydd ar gael o dan y gyfraith ar gyfer ei gwarchod (pan fo hynny'n berthnasol), cyfeirnod grid, map a llun.

Serch hynny, ni ddylid ystyried rhestr 2007 yn rhestr gyflawn o bell ffordd. Er ei bod yn adroddiad ardderchog ar y sefyllfa ar adeg benodol, mae'n bwysig ei gweld hefyd fel fframwaith ar gyfer addasu'r rhestr wrth i'r sefyllfa newid neu i adeiladau neu wybodaeth newydd ddod i'r golwg.

Rydym yn gobeithio y bydd rhestr Trysorau Sir Bro Morgannwg yn:

- ennyn diddordeb y gymuned leol a'r gymuned ehangach yn y trysorau hyn ac yn annog pobl i ofalu amdanynt a'u cadw mewn cyflwr da.
- helpu'n sylweddol gydag addysg plant ysgol drwy roi cyfle iddynt ymchwilio i ddigwyddiadau ac adeiladau sydd o bwys lleol yn ogystal â chenedlaethol.
- sicrhau bod pob ystyriaeth yn cael ei rhoi i'r trysorau wrth gynllunio pan fo perygl i waith datblygu amharu arnynt.
- atgyfnerthu'r polisïau gwarchod yn y cynlluniau datblygu nesaf a helpu i sicrhau bod mwy o ardaloedd yn cael eu dynodi'n statudol.

Mae Cyngor Bro Morgannwg, Cadw, Ymddiriedolaeth Ddinesig Cymru, Cymdeithas Penarth a Chyngor Gwasanaethau Gwirfoddol y Fro i gyd wedi cefnogi'r prosiect hwn..

Gwnaethpwyd pob ymgais i sicrhau bod y ddogfen hon yn fanwl gywir.

Mae pob map yn cael ei ddiogelu gan hawlfraint y Goron (H) a chedwir pob hawl. Cyhoeddwyd y ddogfen gan Gyngor Bro Morgannwg o dan Rif Trwyddedu 100023424 2007.

#### **List of Contributors**

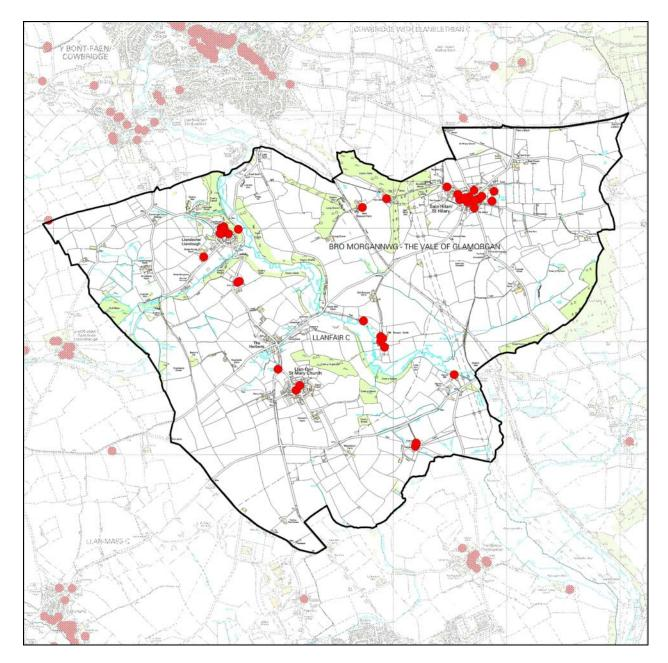
Steering Group	Ray Caple (Chairman) Audrey Poole Graham Robertson Richard Cole Nick Lloyd Gareth Kiddie
Community	Volunteer Correspondent
Barry	Alun Thomas
	Gerald Gracey-Cox
	Peta Goodwin
	Paul Goodwin
Colwinston	Robert Gwyn Thomas
Cowbridge	Stan Lane
Dinas Powys	Dr.Peter Elmes
	Betti Digby
	Robin Digby
Ewenny	Cllr.Guy Shackell
	Cllr.Lyn Ware
Llancarfan	John Gunson
Llandough	Cllr.Michael Edwards
	Cllr.Brian Hill
Llandow	Robert Gwyn Thomas
Llanfair	Hilary Thomas
Llangan	Ray Caple
Llanmaes	Nigel Williams
Llantwit Major	Vivian Kelly
	Lyn Rees
Michaelston-le-Pit	Joanne Powell
Penarth	Dr.Sam Romaya
	Audrey Poole
	Bill Simpson
	Diana Mead
	Mike Evans
Pendoylan	Dr.Edward Coles
	Dr.Lisa Coles

Penllyn	Ray Caple
	Brian Gillard
	Cathie Brooks
	Ann Jarvis
Peterston-super-Ely	Dennis Nottage
	Mike Ponting
Rhoose	Barry Atkinson
St.Athan	Barry Atkinson
St.Brides Major	Cllr.Pat Bevan Morgan
	Cllr.Kathleen Mepham
	Cllr.Peter Mepham
St.Donats	John Morgan
St.Georges & St.Brides	Maureen Glover
St.Nicholas	Wendy Lowe
	Suzanne Palmer
Sully	Cllr.Raymond Cox
	Cllr.Janice Bolland
Welsh St.Donats	Liam Ginn
	Vicky Pearce
Wenvoe	Stephen Jones
Wick	Cllr.Philip Thomas
	Pauline Thomas
Other contributors	Lindsay Cuddy
	Sue Gell
	Oliver Leonard
	Gareth Scott
	Bev Searle
	Peter D J Thomas
	Janet West
	Chris Williams

### **Explanation of entries**

Community	
Treasure name	Treasure reference
Treasure     Monument       Monument     Monument reference       Listed Building     VoG ref     Cadwing	OS Grid E
Photograph	Мар
Summary description	

Community	The community in which the treasure can be found
Treasure Name	The name of the treasure. This is broken down to include the locality,
	the street and the individual building where applicable.
Treasure	Unique reference number for each treasure.
Reference	
Monument	Reference number given to scheduled monuments by Cadw.
Listed Building	Reference numbers given to listed buildings by the Vale of Glamorgan
	Council and Cadw.
OS Grid	The eastings and northings of each treasure.
Photograph	A photograph of each treasure.
Мар	A map of each treasure.
Summary Description	A brief description of each treasure.



Llanfair



Llanfair	
Llandough - Church of St. Dochdwy	
Treasure 314	
Monument 🗆	<b>OS Grid E</b> 299542
Listed Building	3152 <b>OS Grid N</b> 172950
	EM 49.55m Liandough Tastie Tastiantouri 45.7m Castie Court Court Castie Court Castie Court Castie Court Castie Court Court Castie Court Court Castie Court Court Castie Court Castie Court Cour

C13 or C14 church comprising a nave, chancel and South porch with foundations that may pre-date Norman times. The external bell turret contains two rare pre-reformation bells. Inside the church is a 1427 memorial brass to William Walshe. The church was restored in the C19, retaining some medieval features including roof timbers in the porch and nave. The porch timbers contain carvings. Other features of note are the font, stoup and rood loft staircase.

Llanfair	
Llandough - Llandough Castle	
Treasure 316	
Monument	<b>OS Grid E</b> 299480
Listed Building 🔽 08.01.02	13408 OS Grid N 173001
	Liandough 5000 (Liandouche) Liandough Castle BM 49.55m 46.3m Liandough Castle Te Gatehouse Stell Heuse

C15 fortified manor house, renovated and altered in C19. Known as Llandough Castle the house includes a C15 castle turret and C15 walling to adjacent southwest wing, extended probably in the late C16 and C17, and now incorporating C18 internal features. Llandough Castle was purchased by the late Sir Edward Carne of Nash, and later of Ewenny, in 1536. It was then converted into a residence. In 1677, the Castle came into the ownership of the Mansel family of Margam and remained in Mansel / Mansel-Talbot ownership until 1914.




North-westernmost wing of Llandough Castle converted into a separate dwelling as part of the work carried out in the early C19 by tenant John Price. Originally the servant's wing, it became detached from the main body of the building when the central section of the Castle was demolished.

Llanfair					
Llandough - Llando Boundary Wall	ough Castle - Ga	tehouse and Atta	ched		
Treasure	318				
Monument			<b>OS Grid E</b>	299490	
Listed Building 🔽	08.01.04	13421	OS Grid N	172971	
		)   upo se wen	Liandough Ca BM 49.55n Liandough Castle The Gateh 45.7m 45.7m	East Wing Casil	
	( ) ( )				

Three-storey gatehouse of C15 origin with mainly C16 features including moulded stone window-frames with drip moulds, and a double archway. The building was converted into a gatehouse in C16 by the Carne family having originally been one of the angle towers of the C15th fortified manor house.

Llanfair							
Llandough - Lla	andou	igh Castle -	Mews				
Treasure		319					
Monument					OS Grid E	299476	
Listed Building					OS Grid N	172949	
Two storey rubb built of the same					e dwelling. Adja		recht -
Llanfair							
Llandough - Lla and Railings En			NE SE &	SW Walls,	Gatepiers		
Treasure		2190					
Monument					OS Grid E	299500	
Listed Building		08.01.05		15764	OS Grid N	172900	
	KIR.	31			Lia	ndough Castle	Ľ,



Walls of various dates from the C15 to the later C19 with vestiges of a C15 tower house and hall block on SW end. Extensively rebuilt and modified.

Llanfair						
Llandough - L	lando	ough Castle - Remains of	Hall			
Treasure		2251				
Monument	✓	21/2273/GM337 (GLA)		OS Grid E	299480	]
Listed Building			15764	OS Grid N	173001	]
			46.3m	Llandough Cast	Castle C	ourt Castle Cou Coel
		ntry house with vestiges stle formed part of the He				SW
Llanfair						
Llandough - L	lando	ough Mill				
Treasure		1388		J		

II 603UI 6				
Monument 🗌		OS Grid E	299630	]
Listed Building		OS Grid N	172992	]
		Castle Court Castle Court M Castle Court M Coel y Cast Coel y Cast Coel y Cast Court Court Court Coel y Cast		

Three storey stone mill building with two-storey cottage attached. The present structure was rebuilt in the 1840's by the lawyer Charles Reduneod who was living at 'The Cottage, Llandough'. He was also responsible for the creation of the water meadows running alongside the River Thaw adjacent to the mill. The mill was in operation as a corn grinding mill until the late 1920's. It was converted for residential use in the early 1970s.

Llanfair		
Llandough - The Cottage		
Treasure 324		
Monument 🗆	<b>OS Grid E</b>	299607
Listed Building	OS Grid N	172828
	Begar College	A CONTRACTOR

A nicely proportioned house, believed to have been built in the C18 by the Jenkins family. Later in the century, this house served as The Rectory and was occupied by the scholar cleric and lexicographer, Revd John Walters, rector of Llandough 1759-1797. The stone appendage on the East side of the house once contained a distinctive beehive which is now in the Museum of Welsh Life, St Fagans. The house has recently been the subject of extensive renovation.

Llanfair					
Llandough - The R	ectory				
Treasure	312				
Monument 🗌			OS Grid E	299640	
Listed Building $\checkmark$	08.01.07	16415	OS Grid N	172530	
		4540	Solor Preserver	A contract of the second	Coody S Office

A modernised rectory but retaining winding stair, Tudor door head, chamfer and hollow stop to beams.

Llanfair				]		
Llandough - The V	illage Hall					
Treasure	313			]		
Monument			OS Gr	id E	299621	]
Listed Building 🔽	08.01.06	164	114 <b>OS Gr</b> i	id N	172519	]
			4949 50.		Rectory Hall	

C19 neo-gothic building in former grounds of rectory. Converted from a barn in 1859 by Pritchard and Seddon, originally for use as a school. Built on church glebe land at expense of the then rector Revd Edward Powell Nicholl. The motto of the school "Train up a child in the way he should go" is carved above the principal window. There is also stone angel on the South gable. The school operated as a National School until 1911. The building housed a schoolroom and house for the schoolmaster. Currently in use as a community hall.

Llanfair					
St. Hilary - Church	Cottage - Pigsty				
Treasure	296				
Monument	<del>_</del>		OS Grid I	<b>3</b> 01584	
Listed Building 🛛 🗹	08.02.05	16421	OS Grid I	173251	
		rdd-1 Begin	Church Cottage Glyn-coch	BM 102.24	Lycin Lim Cross emains lof) 1 Many cottage
Typical example of construction with copigs until 1920s.					

Llanfair					
St. Hilary - Church o	of St. Hilary				
Treasure	293				
Monument			OS Grid E	301613	
Listed Building 🔽	08.02.01	13170	OS Grid N	173262	
		The Maskows		Church Ierrace	in relation

The church has C12 origins and is dedicated to Saint Hilarius, Bishop of Poitiers, who lived in the C4. No other church in Britain is named after him. Mainly decorated and perpendicular in style the medieval church comprises: nave, chancel, South aisle, embattled West tower with diagonal buttresses and two-light, square-headed bell-chamber openings. Other features include a Norman font of C13 origin and C14 effigies of the Basset family. In 1862 Sir George Gilbert Scott restored the church. The pulpit, lectern, altar rails and pews are all contemporary with Scott's restoration. The chancel has a fine C19 carved alabaster altarpiece, depicting the Last Supper and the stained glass in the East window is by Clayton and Bell.

0							
Llanfair							
St. Hilary - Chu	urch c	f St. Hilary	- Basset Fan	nily Tomb.			
Treasure		1449					
Monument					OS Grid E	301631	
Listed Building		08.02.03		16419	OS Grid N	173266	
Basset family to	omb e	nclosure in	churchyard.	dge Church Cottage	HTTO 3m SEHLING BM 102 Optimum Abbas we	2.24m Gate	The B

Llanfair					
St. Hilary - Church	of St. Hilary - Ci	ross & Calvary St	one		
Treasure	294				
Monument			OS Grid E	301625	
Listed Building 🔽	08.02.02	16418	OS Grid N	173252	
		con	arch BM age Carl BM Carl BM Carl BM TEI TEI Abbo	Church Terrace	

Cross with socket stone on Calvary of four steps. Recent shaft of sandstone. Formerly sited elsewhere in the village.

Llanfair	
St. Hilary - Church of St. Hilary - Lych Gate	
Treasure 295	
Monument  OS Grid E 301649	
Listed Building 🗹 08.02.01 13170 OS Grid N 173271	
Ctrops (remains or) Hill Myrtie 2 4 arthr	
C20 carved oak lych gate with pitched, tiled roof. Erected in memory of George Montgomery Traherne, and built for a cost of £200. Listed as a curtilage structure to the Church of St. Hilary.	

Llanfair						
St. Hilary - Kni	nkin Cottage (	or Ninkhill)				
Treasure Monument Listed Building		18		OS Grid E OS Grid N	301474 173368	]
				Tennis court	Woodstar BM 90.75m Kater To Grav Base To Gra	Dury-Bryn Büsh Inn Büsh Inn
	nt windows, w				headed, diamon ecent, single stor	
Llanfair						
St. Hilary - Littl	e Hall Cottage	9				
Treasure Monument Listed Building		2		OS Grid E OS Grid N	301667 173274	]
E			BM	Church Terrace Hiary's Lych 102.24m Gate Cross (remain of) Cross (remain of) Cross (	1 1 1 1 1 1 1 1 1 1 1 1 1 1 1 1 1 1 1	he Old Ferm

Two-storey C17 stone rubble built dwelling, restored and partly modernised. Thatched roof with 'eyebrow' features. External structure possibly an oven.

Llanfair						
St. Hilary - Manor C	Cottages					
Treasure	291					
Monument 🗌			OS Gri	d E 3	01655	]
Listed Building 🔽	08.02.06	134	166 <b>os gr</b> i	d N 1	73226	
			Statistics of the second secon		Martie Rote	ry L6m The Farm

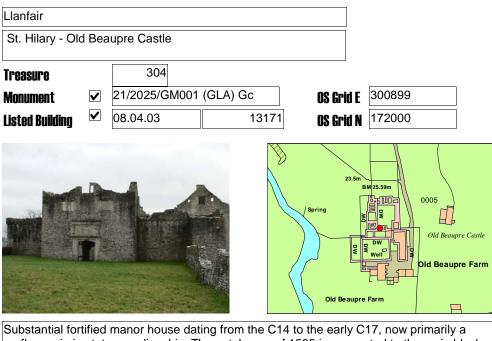
Mid C19 two-storey rubble building originally comprising two cottages formerly housing servants to the Manor. Based on an imaginative, approximately Z-shaped plan the design is also distinctive for the fact that both cottages have projecting chimney breasts to left gable ends, with twinned, diagonally set, stone stacks. A unique example of "back-to-back" housing in a rural environment. The masonry of the building also suggests earlier origins. Recently converted to single dwelling with contemporary extension.

Llanfair				]		
St. Hilary - New Be	aupre					
Treasure	300					
Monument 🗌			OS Gri	<b>d e</b> 300	938	
Listed Building 🛛 🗹	08.02.11	164	24 <b>os gr</b> i	<b>d n</b> 173	3260	
			ever Beever Farm			

Substantial early C19 Georgian style house built in the 1820's for Daniel Jones, lawyer and philanthropist of Llantwit Major, who founded the Cardiff Royal Infirmary. Features include large sash windows with glazing bars in double bay front, porch between bays and a courtyard separating the main building from servants' quarters situated behind a high wall. During World War I the house was used as a Red Cross hospital.

Llanfair								
St. Hilary - Nev	w Beaup	ore - The	Cot Farm					
Treasure		1360			 			
Monument					 IS Grid E	300725		
Listed Building					IS Grid N	173182		
				Gr		So New Parm		
An attractive, w across open fie					dings, w	/hich can l	oe viewo	ed

Llanfair			
St. Hilary - Old Beaupre	e - Barn		
Treasure	306		22222
Monument		OS Grid E	300920
Listed Building 🔽 08.	04.04 16	417 OS Grid N	171947
		Old Beaupre Farm	Old Beaupre Castle Old Beaupre Farm Barn 9304 9490 9490
C16, roofless, five-bay b remains of circular dove	parn with large, stone-arc acote to East.	hed doorways in lo	ng sides. Possible



roofless ruin in state guardianship. The gatehouse of 1585 is connected to the main block by a wall walk. The building has many fine features including a renaissance porch of classical orders dated 1600 that fronts the Great Hall and chambers. The West wing of circa 1580 was added by the Bassett family. Towers on the East side, with vaulted undercrofts of medieval date, are part of the earlier, fortified house. One porch bears, in Welsh, the motto 'Better death than dishonour', later adopted by the Welch Regiment.

Llanfair				
St. Hilary - Old Bea	aupre Castle - Fo	rmer Hall Range	to South	
Treasure	2250			
Monument			OS Grid E	300887
Listed Building 🛛 🔽	08.04.03	16416	OS Grid N	172001
			23.5m Spring Old Beaupr Pond	al 25 900 1 5000 0005 0 dl Beaupre Castle 0 dl Beaupre Farm 6 Farm 8 ann 9 394 9 999 9 490
				val hall from the first North gable elevation.

Llanfair	
St. Hilary - Old Beaupre Farmhouse	
Treasure  305    Monument  □    Listed Building  ✓    08.04.02  13172	<b>OS Grid E</b> 300800 <b>OS Grid N</b> 172099
	Spring Uld Beaupre Castle Old Beaupre Farm Old Beaupre Farm Old Beaupre Farm
Collection of buildings adjacent to Old Beaupre Castl part of dwelling.	e. Former Castle grain store forms

Llanfair	
St. Hilary - Old Beaupre Park	
<b>Treasure</b> 2465	
Monument 🗆	<b>OS Grid E</b> 300952
Listed Building	<b>OS Grid N</b> 172007
ar a	
The remains, new largely earthworks, of exten	sive formal gardens belonging to one of the

The remains, now largely earthworks, of extensive formal gardens belonging to one of the more important C16 houses in Glamorgan. These include terracing, walks and ponds and the whole complex has a delightful setting in the peaceful Thaw valley. Listed Grade II in Register of Landscapes, Parks and Gardens of Special Interest in Wales.

Llanfair		
St. Hilary - Old Post Office		
Treasure 289		
Monument 🗆	OS Grid E	301779
Listed Building	OS Grid N	173281

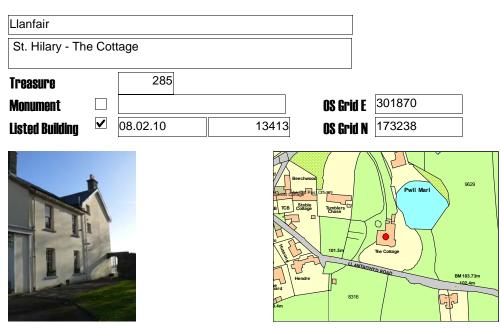


C17 house with Tudor arched dressed stone, chamfered doorways and beamed ceilings. Stonewalls and front gable windows. The village post office was first established at Manor Cottage at the end of the C19. It later moved to Ty'r Eglwys - the house now known as "Abbotswood".

Llanfair				
St. Hilary - Pinklands (The Lodge)				
Treasure 284		]		
Monument 🗆	OS	Grid E	301888	
Listed Building	OS	Grid N	173325	
			Pwil Mari 9629	c
Small much altered residential build Edmondes family estate until 1934 owned by the Clay family.				,

Llanfair	
St. Hilary - Telephone Call-Box Opposite Village Fa	rm
Treasure974MonumentImage: Constraint of the second seco	OS Grid E 301758 OS Grid N 173261
G VI R, K6 type. Square red kiosk of cast-iron consti Gilbert Scott, architect of London. The foundry plate	
Llanfair	

St. Hilary - The	e Bus	sh Inn					
Treasure		297					
Monument					DS Grid E	301567	
Listed Building	✓	08.02.04	164	120	DS Grid N	173299	
Thatabad two				Robin Hill	Churc Cottag	the second secon	Cross mains p() Hz
Thatched, two- interest.	store	ey inn, of medieva	al origins reta	ining sign	ificant int	ternal features o	f



Large, early to mid C19 house with substantial later additions. Formerly the home of the notable Glamorganshire antiquary The Revd. Montgomery Traherne, having been built for the Revd. George Traherne, Vicar of St. Hilary 1824-1853. Subsequently occupied by various members of the Traherne family in the second half of C19. Also the residence of Thomas Mansel Franklen, Clerk of the Peace for Glamorgan, and first clerk of Glamorgan County Council. He married Florence Allen of Pembrokeshire, was knighted in 1921 and lived at The Cottage until his death in 1928. The Clay family acquired the Cottage in the 1930's.

Llanfair			
St. Hilary - The Mar	or (Great House)		
Treasure	290		
Monument 🗌		OS Grid E	301714
Listed Building 🛛 🔽	08.02.07	13465 <b>OS Grid N</b>	173178
		Vice Cardinal Vi	the Farm The Farm The Farm The Mono (Nrring Hone)

Tudor farmhouse of C16 origins with beamed ceilings and original chimneys and with major additions dating from C18 and C19. Frontage predominantly painted render. Two storey, segmented bay with hipped roof. Porch recently added to West elevation from Verlands at Cowbridge. Part of the Traherne estate in C19. External features include a Ha -ha in the garden.

Llanfair					
St. Hilary - The Old	1 Farm				
Treasure	287		-		
Monument 🗌			OS Grid E	301717	
Listed Building			OS Grid N	173284	
centred windows in	ground floor. Exte	courtyard. Ru	pper floor of bar	the Barn the Carl the Ca	κ.
were formerly part					
Llanfair					
St. Hilary - The Tit	he Barn				
Treasure	286				
Monument 🗌	<u>_</u>		OS Grid E	301710	
Listed Building $\Box$			OS Grid N	173335	
			96.8m	Y Bietlyn Y Bietlyn Filhe Barn he Old Farm Beechwood	

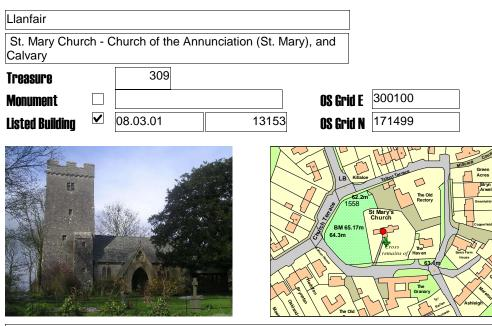
A restored, stone tithe barn, but retaining much original character. Formerly single storey with external stone stairs. Slate roof. Ventilator slits. Entries and window openings with bricks on edge of arches. Yard formerly cobbled.

Lych Gate

Llanfair					
St. Hilary - Village I	Farm				
Treasure	288				_
Monument			OS Grid E	301735	
Listed Building 🔽	08.02.08	16423	OS Grid N	173251	
			West Right	The Old Farm Due Catage LB TCB Catage The Farm The Farm The Farm The Farm The Farm The Farm The Farm Hendre	101.5rf
C17 house of three Two-storey over hal hollow chamfered, a Winding, stone stain	l and parlour, but arch-headed mullio	higher over kitche on windows with d	n. Originally w ripstones. Tuc	ith dressed sto	ne,
Llanfair					
St. Hilary - Village I	Farm - Pill Box				
	1				

Ireasure	1302		
Monument 🗌		OS Grid E	301719
Listed Building $\Box$		OS Grid N	173240
		Church Terrace	Pho Od Form Cluber Costa of de Conce Brancy LB TCB Costage Concernent Costa of de Costage Concernent Costa of de Costage Concernent Costa of de Costage Costa of de Costa of de Costage Costa of de Costa of de Costage Costa of de Costa

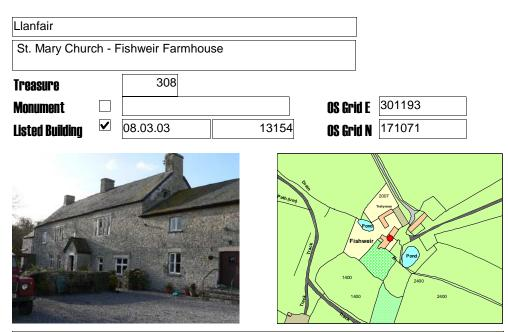
Brick and concrete Pill Box of 1940's design. Sited on corner of village, controlling access from the road to the South.



C13 and C14 church with early English style exterior, much restored in the C19. Church comprises nave, chancel, and un-buttressed west tower with embattled parapet on corbels. Plain, two-light bell chamber windows. Base of old cross in churchyard. Unusual chancel "weeps" to South; usually weeping chancels are angled to the North. Norman door and font. Remnants of rood loft. Four bells.

OS Grid I	301200
13487 <b>OS Grid I</b>	171100
Tishuai 2 1600	200 200 2
	S S S S S S S S S S S S S S S S S S S

C16 eight bay barn at Fishweir Farmhouse constructed of coursed rubble. Unusual by virtue of its height, being approximately 7.6m to the eaves. Large opposed, cart doorways on the East and West elevations each with an arch over. Partly used to house mechanical threshing machine, of which a flywheel remains, The later byre range to the North has been converted to residential use.



Mid C16 farmhouse with later alterations. Some casement windows, but largely original, dressed stone. Two Tudor arch-headed, mullion windows in first floor; two English twin lancets in ground floor. Later porch with chamfered, Tudor arched doorway. Internally, very large open fireplaces, stone inset seats, a mural stone stair, and beamed ceilings. Tudor decorative plaster frieze to great chamber on first floor. C17 tithe barn nearby reputed to be the tallest in Wales. The building contains a bake oven, cross-corner stone stairs.

Llanfair			
St. Mary Church - Gigman Mill			
Treasure 307			
Monument 🗆	OS Grid E	301536	
Listed Building	OS Grid N	171705	
The stars in the s			10 River They Prove They Communic Gigman Br

Three-storey mill at lower end of house, with attic window dating from earlier period than the house itself. Part of the mill stone-fronted; house and the rest painted render. Joist beams apparent. Ogee door head. Interior doors have ornate heads. There is a baking oven in the interior fireplace.



Two storey C13 and later Rectory. Built by Thomas Williams - Rector in 1623, re-using some C13 and C14 material. Two-storey, with high-pitched, slate roof and dormer windows. Ground floor has Tudor windows, with drip moulds and trefoiled-headed lights. First floor has two early English twin lancets, with round centre shafts. Internally, large fireplaces and beamed ceilings. Purported to be the second oldest inhabited rectory in Wales.

Outhring St. Manula Wall and Eva Wall	
Outlying - St. Mary's Well and Eye Well	
Treasure 311	
Monument 🗆	<b>DS Grid E</b> 299979
Listed Building	<b>DS Grid N</b> 171752
	St Mary (Llar

Two natural springs of indeterminate age and origin. Stone, water-collecting dams remain near mouth of covered well.