

# Vale of Glamorgan County Treasures

Llangan



Heritage Lottery Fund Suite 5A, Hodge House, Guildhall Place, Cardiff, CF10 1DY



Directorate of Economic and Environmental Regeneration, Docks Office, Barry Dock, Vale of Glamorgan, CF63 4RT



Conservation and Design Team, Docks Office, Barry Dock, Vale of Glamorgan, CF63 4RT



CADW
Welsh Assembly Government
Plas Carew
Unit 5/7 Cefn Coed
Parc Nantgarw
Cardiff
CF15 7QQ



Barry Community Enterprise Centre Skomer Road, Barry CF62 9DA

# Civic Trust for Wales

Civic Trust for Wales 3rd Floor, Empire House, Mount Stuart Square Cardiff CF10 5FN



The Penarth Society 3 Clive Place, Penarth, CF64 1AU

# Vale of Glamorgan County Treasures

### **Foreword**

For many years now the recording and protection afforded to the historic environment has been bound within the provisions of a number legislative Acts of Parliament. Indeed, the Vale of Glamorgan has over 100 Scheduled Ancient Monuments, over 700 Listed Buildings and 38 Conservation Areas that are afforded statutory protection by legislation.

However, this system of statutory recognition, by its nature, only takes account of items of exceptional significance. Often there are locally important buildings that although acknowledged not to be of 'national' or 'exceptional' importance, are considered key examples of vernacular architecture or buildings, which have an important local history. It is these buildings which are often the main contributors to local distinctiveness, but which have to date, remained un-surveyed and afforded little recognition or protection.

The original County Treasures project was published by the then South Glamorgan County Council in the late 1970's. It was conceived as a locally adopted inventory of 'special features' in the former County area.

However, as a result of local government restructuring, the changes to local authority boundaries, as well as changes in responsibilities and funding mechanisms the survey was never completed, and as a consequence was not comprehensive in its coverage.

In the three decades that have passed since the original survey was attempted, the loss of a number of local buildings and landmarks, and the redevelopment of unprotected sites make the County Treasures project as relevant today as it was then. This publication is the culmination of the efforts of many individuals and groups who have been generously giving of their knowledge, time and commitment over a nearly ten year period, and without whom the County Treasures project would never have been possible. To all those involved, I extend my heart felt thanks in recognition of a job well done.

We should be proud, therefore, that this version of the County Treasures survey is complete, robust and comprehensive. It is in another respect even more valuable than its predecessor, in that this Inventory has not been compiled by the local authority, but by the communities of the Vale themselves.

Each of the 27 community areas within the Vale were surveyed by a volunteer workforce of local people, teachers, history society members, local Councillors and other interested individuals, who gave willingly and freely of their time to reveal and record the very many items that could conceivably be of architectural and historic interest; and which, further to detailed scrutiny, research and qualification, were considered worthy of inclusion. This inventory, therefore, more than any other provides an account of what is considered of local importance by local people.

The complete Treasures Inventory contains some 1200 entries. It contains a schedule giving the name of each treasure, its description, its current means of statutory protection (where relevant), a grid reference, map and photograph.

This 2007 Inventory should not however be seen as a 'final product', and although it indeed provides an excellent account and record at a fixed point in time, it also provides a framework for future additions and amendments, as more or new buildings become apparent, new information or change occurs.

It is hoped that the Vale of Glamorgan County Treasures Inventory will serve several purposes:

- It will stimulate local, and wider interest, and promote care and maintenance of identified treasures.
- It will act as a valuable educational resource, perhaps allowing local schoolchildren to research locally as well as nationally significant events and buildings.
- It will ensure that treasures are fully regarded in the planning process where they are threatened by development pressures.
- It will stimulate protectionist policies within forthcoming development plans and perhaps the recognition of further areas for statutory designation.

The Vale of Glamorgan Council, Cadw, The Civic Trust for Wales, The Penarth Society, and The Vale Council for Voluntary Services have supported this project.

Every attempt has been made to ensure that this document is as accurate as possible. The survey was undertaken between 2002 and 2007.

All content is © copyright of the Vale of Glamorgan Council and all rights are reserved.

All maps are © Crown copyright and all rights are reserved. Published by the Vale of Glamorgan Council under Licence No. 100023424 2007.

## Rhagair

Ers llawer o flynyddoedd bellach, mae'r gwaith o gofnodi ac amddiffyn yr amgylchedd hanesyddol yn cael ei reoli o dan amodau nifer o ddeddfau seneddol. Mae dros 100 o Henebion Rhestredig, dros 700 o Adeiladau Rhestredig a 38 o Ardaloedd Cadwraeth ym Mro Morgannwg sy'n cael eu hamddiffyn o dan y gyfraith yn y modd yma.

Serch hynny, mae'n anochel bod system fel hon sydd wedi'i seilio ar gydnabyddiaeth statudol, yn rhoi ystyriaeth i eitemau o bwysigrwydd eithriadol yn unig. Mae hynny'n golygu bod llawer o adeiladau lleol sydd, er nad oes ganddynt unrhyw statws cenedlaethol nac eithriadol, yn dal yn nodedig am eu pensaernïaeth frodorol neu'n bwysig i hanes yr ardal. Yn amlach na pheidio, dyma'r union adeiladau sy'n rhoi cymeriad i ardal er na ddaeth neb i'w hadolygu erioed ac nad oes ganddynt fawr o statws na chynlluniau ar gyfer eu gwarchod.

Hen Gyngor Sir De Morgannwg oedd yn gyfrifol am brosiect gwreiddiol Trysorau'r Sir a gyhoeddwyd ar ddiwedd y 1970au. Bwriad y prosiect oedd llunio rhestr leol o'r holl nodweddion arbennig rhwng ffiniau'r hen sir.

Serch hynny, bu ad-drefnu llywodraeth leol, newid ffiniau awdurdodau lleol a newid cyfrifoldebau staff a threfniadau nawdd yn rhwystr i'r gwaith, ac am na chafodd yr arolwg ei gwblhau erioed, mae'r rhestr yn bell o fod yn gyflawn.

Yn ystod y tri degawd ers cynnal yr arolwg gwreiddiol, mae nifer o adeiladau a nodweddion lleol amlwg wedi diflannu, a safleoedd diamddiffyn wedi'u datblygu, sy'n golygu bod y prosiect yn fwy perthnasol heddiw nag erioed. Ffrwyth ymdrech nifer o unigolion a grwpiau ymroddgar a fu'n rhoi'n hael o'u hamser a'u gwybodaeth am bron i ddeng mlynedd, yw'r cyhoeddiad hwn. Heb eu cymorth, ni fuasai'n bosibl cynnal prosiect Trysorau'r Sir o gwbl, a hoffwn ddiolch o galon i bawb am ddod i ben â'r gwaith mor dda.

Mae pob rheswm i ni fod yn falch o'r fersiwn cyflawn, cadarn a chynhwysfawr hwn o'r arolwg ar Drysorau'r Sir. Mae'n fwy gwerthfawr fyth na'r un flaenorol hefyd am mai cymunedau'r Fro eu hunain a fu'n ei lunio'n hytrach na'r awdurdod lleol.

Cafodd pob un o'r 27 cymuned yn y Fro ei hadolygu gan dîm gwirfoddol o bobl leol, athrawon, aelodau cymdeithasau hanesyddol, Cynghorwyr lleol a rhai eraill â diddordeb yn y maes. Rhoesant yn hael o'u hamser heb dâl er mwyn dod o hyd i'r holl eitemau a allai fod o ddiddordeb pensaernïol neu hanesyddol, a'u cofnodi. Cafodd y rhai teilwng eu hychwanegu at y rhestr ar ôl llawer o waith ymchwil ac archwilio manwl. Dyma'r rhestr felly sy'n adlewyrchu orau'r eitemau sydd o bwys gan bobl yn eu hardaloedd eu hunain.

Mae 1200 o eitemau i gyd ar y rhestr drysorau gyflawn. Mae pob cofnod yn cynnwys enw'r eitem, disgrifiad ohoni, y ddarpariaeth sydd ar gael o dan y gyfraith ar gyfer ei gwarchod (pan fo hynny'n berthnasol), cyfeirnod grid, map a llun.

Serch hynny, ni ddylid ystyried rhestr 2007 yn rhestr gyflawn o bell ffordd. Er ei bod yn adroddiad ardderchog ar y sefyllfa ar adeg benodol, mae'n bwysig ei gweld hefyd fel fframwaith ar gyfer addasu'r rhestr wrth i'r sefyllfa newid neu i adeiladau neu wybodaeth newydd ddod i'r golwg.

Rydym yn gobeithio y bydd rhestr Trysorau Sir Bro Morgannwg yn:

- ennyn diddordeb y gymuned leol a'r gymuned ehangach yn y trysorau hyn ac yn annog pobl i ofalu amdanynt a'u cadw mewn cyflwr da.
- helpu'n sylweddol gydag addysg plant ysgol drwy roi cyfle iddynt ymchwilio i ddigwyddiadau ac adeiladau sydd o bwys lleol yn ogystal â chenedlaethol.
- sicrhau bod pob ystyriaeth yn cael ei rhoi i'r trysorau wrth gynllunio pan fo perygl i waith datblygu amharu arnynt.
- atgyfnerthu'r polisïau gwarchod yn y cynlluniau datblygu nesaf a helpu i sicrhau bod mwy o ardaloedd yn cael eu dynodi'n statudol.

Mae Cyngor Bro Morgannwg, Cadw, Ymddiriedolaeth Ddinesig Cymru, Cymdeithas Penarth a Chyngor Gwasanaethau Gwirfoddol y Fro i gyd wedi cefnogi'r prosiect hwn..

Gwnaethpwyd pob ymgais i sicrhau bod y ddogfen hon yn fanwl gywir.

Mae pob map yn cael ei ddiogelu gan hawlfraint y Goron (H) a chedwir pob hawl. Cyhoeddwyd y ddogfen gan Gyngor Bro Morgannwg o dan Rif Trwyddedu 100023424 2007.

### **List of Contributors**

Steering Group Ray Caple (Chairman)

**Audrey Poole** 

**Graham Robertson** 

Richard Cole Nick Lloyd Gareth Kiddie

Community Volunteer Correspondent

Barry Alun Thomas

Gerald Gracey-Cox

Peta Goodwin
Paul Goodwin

Colwinston Robert Gwyn Thomas

Cowbridge Stan Lane

Dinas Powys Dr.Peter Elmes

Betti Digby

Robin Digby

Ewenny Cllr.Guy Shackell

Cllr.Lyn Ware

Llancarfan John Gunson

Llandough Cllr.Michael Edwards

Cllr.Brian Hill

Llandow Robert Gwyn Thomas

LlanfairHilary ThomasLlanganRay CapleLlanmaesNigel WilliamsLlantwit MajorVivian Kelly

Lyn Rees

Michaelston-le-Pit Joanne Powell
Penarth Dr.Sam Romaya

Audrey Poole
Bill Simpson
Diana Mead
Mike Evans

Pendoylan Dr.Edward Coles

Dr.Lisa Coles

Penllyn Ray Caple

Brian Gillard Cathie Brooks

Ann Jarvis

Peterston-super-Ely Dennis Nottage

Mike Ponting

Rhoose Barry Atkinson St.Athan Barry Atkinson

St.Brides Major Cllr.Pat Bevan Morgan

Cllr.Kathleen Mepham
Cllr.Peter Mepham

St.Donats John Morgan
St.Georges & St.Brides Maureen Glover
St.Nicholas Wendy Lowe

Suzanne Palmer

Sully Cllr.Raymond Cox

Cllr.Janice Bolland

Welsh St.Donats Liam Ginn

Vicky Pearce

Wenvoe Stephen Jones

Wick Cllr.Philip Thomas

Pauline Thomas

Other contributors Lindsay Cuddy

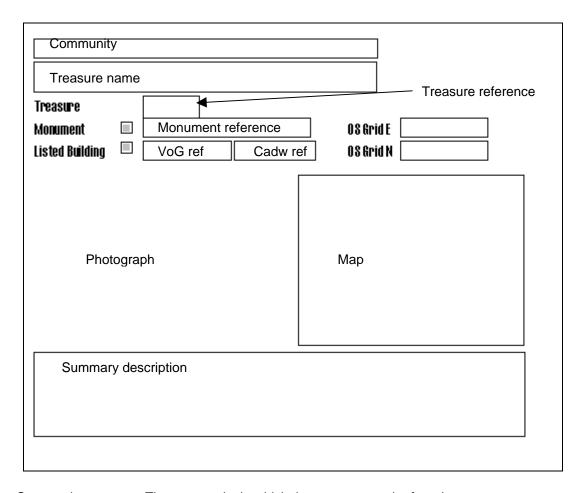
Sue Gell

Oliver Leonard Gareth Scott Bev Searle

Peter D J Thomas

Janet West Chris Williams

## **Explanation of entries**



Community The community in which the treasure can be found

Treasure Name The name of the treasure. This is broken down to include the locality,

the street and the individual building where applicable.

Treasure Unique reference number for each treasure.

Reference

Monument Reference number given to scheduled monuments by Cadw.

Listed Building Reference numbers given to listed buildings by the Vale of Glamorgan

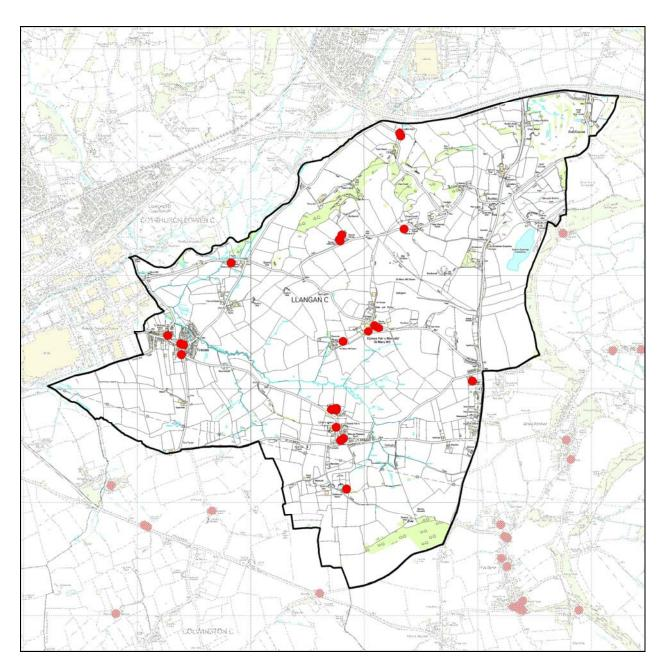
Council and Cadw.

OS Grid The eastings and northings of each treasure.

Photograph A photograph of each treasure.

Map A map of each treasure.

Summary A brief description of each treasure. Description



Llangan



Llangan					
Llangan - Chu	urch o	f St. Canna			
Treasure		1190			
Monument				OS Grid E	295754
Listed Building	<b>✓</b>	09.01.00	13155	OS Grid N	177829





C12 foundation, much restored. Stone built, exterior completely restored 1856. Nave, South porch, school rooms added to North chancel and bellcote. Slate roof.

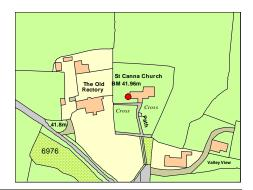
Llangan	
Llangan - Church of St. Canna - Celtic Cross	

 Treasure
 1269

 Monument
 ✓ 21/1363/GM211 (GLA)
 OS Grid E
 295742

 Listed Building
 OS Grid N
 177827





Late C9 or early C10 sculptured stone cross. This cross stands to the West of the church under a C19 slated canopy to protect it.

Llangan

Llangan - Medieval Churchyard Cross at Church of St. Canna

**Treasure** 

1191

**~** Monument

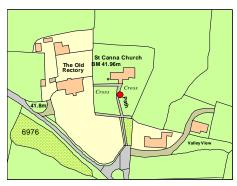
21/1364/GM210(GLA)

**~ Listed Building** 

09.01.01 81314 **OS Grid E** 295753

**OS Grid N** 177813





Sandstone carved cross. Four steps, shaft and head carved on four sides. All C15 original, a rare example. Two tiers and fully carved calvary.

Llangan

Llangan - Mount Pleasant Farm and Attached Barn

**Treasure** 

1260

Monument

**Listed Building** 

**~** 09.06.00 81318 OS Grid E

295817

177559 OS Grid N





Regional house Type B with internal fireplace, cross passage and fireplace stair. Shown on the 1841 Tithe Map.

Llangan								
Llangan - Old	Rect	ory						
Treasure		1259						
Monument					0	S Grid E	295710	
Listed Building	<b>~</b>	09.07.00		81320	O	S Grid N	177819	





Stone built house with slate roof now rendered and painted. Regional house, double pile. Shown on the 1841 Tithe Map.

Llangan - Telephone Call-Box and Post Box Opposite Mount Pleasant Farm

 Treasure
 1261

 Monument
 □
 OS Grid E
 295789

 Listed Building
 ✓
 09.02.00
 13480
 OS Grid N
 177539

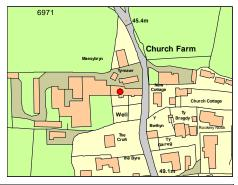




Standard cast iron telephone kiosk. GVIR, K6 type with cast iron wall mounted post box marked VR adjacent. Telephone call-box is listed grade 2.

Llangan					
Llangan - Ty I	Mawr	(South of C	hurch)		
Treasure		1247			
Monument				OS Grid E	295753
Listed Building				OS Grid N	177656





Sub Regional cottage direct entry with lateral chimneys. Probably oldest and least modified in village. Note - there are two houses named "Ty Mawr" in the village.

Llangan	
Ruthin - Pant Ruthin Fach Farmhouse	

 Treasure
 1268

 Monument
 □

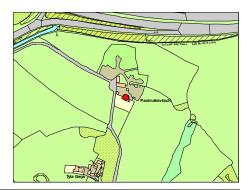
 Listed Building
 ✓

 09.08.00
 81319

 OS Grid E
 296321

 08 Grid N
 180231





Render over local rubble with exposed quoins. Welsh slate roofs. Unaltered apart from minor house changes and corrugated roofing to one side of the barn in C20. Shown on the 1846 Tithe survey.

Llangan						
Ruthin - Pant	Ruthii	n Fach Barr	)			
Treasure		2254				
Monument					OS Grid	<b>E</b> 296310
<b>Listed Building</b>	<b>✓</b>	09.09.00		81316	OS Grid	180255





Pleasant barn likely to be contemporary with farmhouse

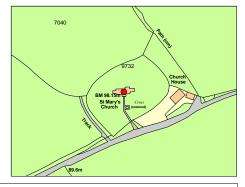
Llangan	
St. Mary Hill - Church of St. Mary	

 Treasure
 1192

 Monument
 □
 OS Grid E
 295780

 Listed Building
 ✓
 09.03.00
 81313
 OS Grid N
 179319





Stone built church with slate roof and square tower showing details of C13 to C19. Registered in 1803 and in 1884/5. Was originally called St. Mary's by Gelligarn and Eglwys Fair, Mynydd.

Llangan
St. Mary Hill - Churchyard Wall of Church of St. Mary

 Treasure
 2253

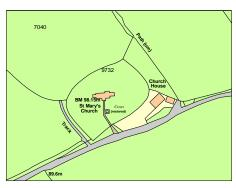
 Monument
 □

 Listed Building
 ✓

 09.03.02
 81312

**OS Grid E** 295796 **OS Grid N** 179357





Surrounding churchyard and top of the hill. Probably 19th century but may include some earlier fabric.

Llangan

**Listed Building** 

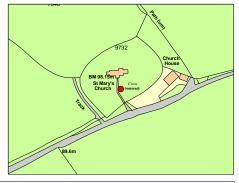
St. Mary Hill - Cross in Churchyard of Church of St. Mary, St. Mary Hill

**Treasure** 2252 **Monument** ✓ 21/6019/G

**~** 

21/6019/GM224 (GLA) 09.03.01 81315 **OS Grid E** 295788 **OS Grid N** 179303





Late medieval cross, probably C15, with some repair and replacement. Socket stone and shaft of 1887. Unusually it retains a possibly original medieval carved head.

Llangan				
St. Mary Hill -	Cwrt			
Treasure		1271		
Monument			OS Grid E	295813
Listed Building			OS Grid N	178413





A selection of stone buildings dating from the C15 with an addition that features a 1746 inscription. Part of the complex includes a fulling mill and two interlinked ponds (of possible medieval origin). There is also the ruin of a stone built circular dovecote.

Llangan
St. Mary Hill - Gelli Garn Ringwork & Bailey

 Treasure
 1256

 Monument
 ✓
 21/3293/GM377 (GLA)
 OS Grid E
 296034

 Listed Building
 OS Grid N
 178506





Motte max height 1.8m surrounded by ditches 6.0m wide by 0.7m deep. Top of mound is 20m level and defined by spread bank with entry gap of 40m.

Llangan		
St. Mary Hill -	- Stone Cross Base at Village Farmhouse	
Treasure	1254	
Monument	OS Grid E 296090	
Listed Building	✓ 09.03.03 81317 <b>OS Grid N</b> 178559	
LIGLGU DUNUNNY	OU III II	
	Motte and Bailey	
THE WAY	Offices	
<b>*******</b>	Village Farm	
		_ (
<b>第二条</b>	Vilage	67.4m
1	Gelli Sam	
	St Mary Hill Well (Eglwys Fair y Mynydd)	
Remains of sa	andstone cross base at Village Farmhouse	
	•	
Llangan		
St. Mary Hill -	- Village House	
Treasure	1258	
Monument	□ <b>OS Grid E</b> 296126	
<b>Listed Building</b>	OS Grid N 178535	
W 4	18:71	
-	2161	
	57.7m Village Farm	
Parini II	The state of the s	
	Village Village Return Ord States	
- 100 P	Cell Garn	
	St Mary Hill Well (Eglwys Fair y Mynydd)	
Three unit rec	gional house of 1600 with chimney backing onto the entry plan at centre.	

Three unit regional house of 1600 with chimney backing onto the entry plan at centre. Dressed stone doorway, stonewalls, slate roof. Stone fireplace and stairs.

Llangan					
Treoes - Pers	ondy				
Treasure		1248			
Monument				OS Grid E	294839
<b>Listed Building</b>				OS Grid N	179106





Four bay barn possibly C17 noted by RCAHMW Sub Regional Med. Cottage with central fireplace and outshut and two bay barn not recorded by RCAHMW.

Llangan		
Treoes - Saron Chapel	_	

 Treasure
 1251

 Monument
 □
 OS Grid E
 294390

 Listed Building
 ✓
 09.04.00
 21514
 OS Grid N
 178300

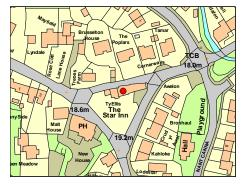




Stone built chapel of 1841 replacing earlier barn building, congregation established 1831. Welsh Congregational.

Llangan								
Treoes - The	Star I	nn						
Treasure		1252				]		
Monument					OS Gr	id E	294408	
Listed Ruilding	<b>✓</b>	09.10.00		81321	<b>19 20</b>	id N	178384	

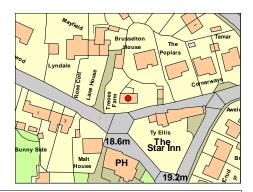




Two cottages combined to form one public house. Both built of local limestone with later features in brick. The earlier has thatched roof, the later Welsh slate.

Llangan					
Treoes - Treo					
Treasure		1193			
Monument				OS Grid I	E 294380
<b>Listed Building</b>	<b>~</b>	09.11.00	81322	OS Grid	178389





Local rubble limestone walls with square quoins. Welsh slate roof. Gables with brick chimneys. Two-storey with three small casements to front upper floor. Central doorway and two casements to ground floor. Catslide to rear. Shown on 1841 Tithe.

Llangan					
Treoes - Ty M	lawr				
Treasure		1249			
Monument				OS Grid E	294267
Listed Building				OS Grid N	178466





Trace of C17 two storey dwellings modified to three and refurbished in C19. Adjacent to Philys Farm. Note - there are two houses named "Ty Mawr" in the village.

Llangan
Outlying - Chimney North of Gelliaraul Farm

 Treasure
 1262

 Monument
 □

 Listed Building
 ✓

 09.05.00
 81311

 OS Grid N
 177116





Chimney dating from circa 1855. The only surviving structure from the Llangan lead mine which was active from 1855-1879. The site was previously worked in the C18.

Llangan			
Outlying - Croes y D	Defaid		
<b>Treasure</b>	1266		
Monument $\Box$		OS Grid E	296347
Listed Building		OS Grid N	179411
		2842 2842	3451  4653  4653  4653  Fine India
Remains only of a p	plain socketed stone		