

Vale of Glamorgan County Treasures

Llanmaes



Heritage Lottery Fund Suite 5A, Hodge House, Guildhall Place, Cardiff, CF10 1DY



Directorate of Economic and Environmental Regeneration, Docks Office, Barry Dock, Vale of Glamorgan, CF63 4RT



Conservation and Design Team, Docks Office, Barry Dock, Vale of Glamorgan, CF63 4RT



CADW
Welsh Assembly Government
Plas Carew
Unit 5/7 Cefn Coed
Parc Nantgarw
Cardiff
CF15 7QQ



Barry Community Enterprise Centre Skomer Road, Barry CF62 9DA

Civic Trust for Wales

Civic Trust for Wales 3rd Floor, Empire House, Mount Stuart Square Cardiff CF10 5FN



The Penarth Society 3 Clive Place, Penarth, CF64 1AU

Vale of Glamorgan County Treasures

Foreword

For many years now the recording and protection afforded to the historic environment has been bound within the provisions of a number legislative Acts of Parliament. Indeed, the Vale of Glamorgan has over 100 Scheduled Ancient Monuments, over 700 Listed Buildings and 38 Conservation Areas that are afforded statutory protection by legislation.

However, this system of statutory recognition, by its nature, only takes account of items of exceptional significance. Often there are locally important buildings that although acknowledged not to be of 'national' or 'exceptional' importance, are considered key examples of vernacular architecture or buildings, which have an important local history. It is these buildings which are often the main contributors to local distinctiveness, but which have to date, remained un-surveyed and afforded little recognition or protection.

The original County Treasures project was published by the then South Glamorgan County Council in the late 1970's. It was conceived as a locally adopted inventory of 'special features' in the former County area.

However, as a result of local government restructuring, the changes to local authority boundaries, as well as changes in responsibilities and funding mechanisms the survey was never completed, and as a consequence was not comprehensive in its coverage.

In the three decades that have passed since the original survey was attempted, the loss of a number of local buildings and landmarks, and the redevelopment of unprotected sites make the County Treasures project as relevant today as it was then. This publication is the culmination of the efforts of many individuals and groups who have been generously giving of their knowledge, time and commitment over a nearly ten year period, and without whom the County Treasures project would never have been possible. To all those involved, I extend my heart felt thanks in recognition of a job well done.

We should be proud, therefore, that this version of the County Treasures survey is complete, robust and comprehensive. It is in another respect even more valuable than its predecessor, in that this Inventory has not been compiled by the local authority, but by the communities of the Vale themselves.

Each of the 27 community areas within the Vale were surveyed by a volunteer workforce of local people, teachers, history society members, local Councillors and other interested individuals, who gave willingly and freely of their time to reveal and record the very many items that could conceivably be of architectural and historic interest; and which, further to detailed scrutiny, research and qualification, were considered worthy of inclusion. This inventory, therefore, more than any other provides an account of what is considered of local importance by local people.

The complete Treasures Inventory contains some 1200 entries. It contains a schedule giving the name of each treasure, its description, its current means of statutory protection (where relevant), a grid reference, map and photograph.

This 2007 Inventory should not however be seen as a 'final product', and although it indeed provides an excellent account and record at a fixed point in time, it also provides a framework for future additions and amendments, as more or new buildings become apparent, new information or change occurs.

It is hoped that the Vale of Glamorgan County Treasures Inventory will serve several purposes:

- It will stimulate local, and wider interest, and promote care and maintenance of identified treasures.
- It will act as a valuable educational resource, perhaps allowing local schoolchildren to research locally as well as nationally significant events and buildings.
- It will ensure that treasures are fully regarded in the planning process where they are threatened by development pressures.
- It will stimulate protectionist policies within forthcoming development plans and perhaps the recognition of further areas for statutory designation.

The Vale of Glamorgan Council, Cadw, The Civic Trust for Wales, The Penarth Society, and The Vale Council for Voluntary Services have supported this project.

Every attempt has been made to ensure that this document is as accurate as possible. The survey was undertaken between 2002 and 2007.

All content is © copyright of the Vale of Glamorgan Council and all rights are reserved.

All maps are © Crown copyright and all rights are reserved. Published by the Vale of Glamorgan Council under Licence No. 100023424 2007.

Rhagair

Ers llawer o flynyddoedd bellach, mae'r gwaith o gofnodi ac amddiffyn yr amgylchedd hanesyddol yn cael ei reoli o dan amodau nifer o ddeddfau seneddol. Mae dros 100 o Henebion Rhestredig, dros 700 o Adeiladau Rhestredig a 38 o Ardaloedd Cadwraeth ym Mro Morgannwg sy'n cael eu hamddiffyn o dan y gyfraith yn y modd yma.

Serch hynny, mae'n anochel bod system fel hon sydd wedi'i seilio ar gydnabyddiaeth statudol, yn rhoi ystyriaeth i eitemau o bwysigrwydd eithriadol yn unig. Mae hynny'n golygu bod llawer o adeiladau lleol sydd, er nad oes ganddynt unrhyw statws cenedlaethol nac eithriadol, yn dal yn nodedig am eu pensaernïaeth frodorol neu'n bwysig i hanes yr ardal. Yn amlach na pheidio, dyma'r union adeiladau sy'n rhoi cymeriad i ardal er na ddaeth neb i'w hadolygu erioed ac nad oes ganddynt fawr o statws na chynlluniau ar gyfer eu gwarchod.

Hen Gyngor Sir De Morgannwg oedd yn gyfrifol am brosiect gwreiddiol Trysorau'r Sir a gyhoeddwyd ar ddiwedd y 1970au. Bwriad y prosiect oedd llunio rhestr leol o'r holl nodweddion arbennig rhwng ffiniau'r hen sir.

Serch hynny, bu ad-drefnu llywodraeth leol, newid ffiniau awdurdodau lleol a newid cyfrifoldebau staff a threfniadau nawdd yn rhwystr i'r gwaith, ac am na chafodd yr arolwg ei gwblhau erioed, mae'r rhestr yn bell o fod yn gyflawn.

Yn ystod y tri degawd ers cynnal yr arolwg gwreiddiol, mae nifer o adeiladau a nodweddion lleol amlwg wedi diflannu, a safleoedd diamddiffyn wedi'u datblygu, sy'n golygu bod y prosiect yn fwy perthnasol heddiw nag erioed. Ffrwyth ymdrech nifer o unigolion a grwpiau ymroddgar a fu'n rhoi'n hael o'u hamser a'u gwybodaeth am bron i ddeng mlynedd, yw'r cyhoeddiad hwn. Heb eu cymorth, ni fuasai'n bosibl cynnal prosiect Trysorau'r Sir o gwbl, a hoffwn ddiolch o galon i bawb am ddod i ben â'r gwaith mor dda.

Mae pob rheswm i ni fod yn falch o'r fersiwn cyflawn, cadarn a chynhwysfawr hwn o'r arolwg ar Drysorau'r Sir. Mae'n fwy gwerthfawr fyth na'r un flaenorol hefyd am mai cymunedau'r Fro eu hunain a fu'n ei lunio'n hytrach na'r awdurdod lleol.

Cafodd pob un o'r 27 cymuned yn y Fro ei hadolygu gan dîm gwirfoddol o bobl leol, athrawon, aelodau cymdeithasau hanesyddol, Cynghorwyr lleol a rhai eraill â diddordeb yn y maes. Rhoesant yn hael o'u hamser heb dâl er mwyn dod o hyd i'r holl eitemau a allai fod o ddiddordeb pensaernïol neu hanesyddol, a'u cofnodi. Cafodd y rhai teilwng eu hychwanegu at y rhestr ar ôl llawer o waith ymchwil ac archwilio manwl. Dyma'r rhestr felly sy'n adlewyrchu orau'r eitemau sydd o bwys gan bobl yn eu hardaloedd eu hunain.

Mae 1200 o eitemau i gyd ar y rhestr drysorau gyflawn. Mae pob cofnod yn cynnwys enw'r eitem, disgrifiad ohoni, y ddarpariaeth sydd ar gael o dan y gyfraith ar gyfer ei gwarchod (pan fo hynny'n berthnasol), cyfeirnod grid, map a llun.

Serch hynny, ni ddylid ystyried rhestr 2007 yn rhestr gyflawn o bell ffordd. Er ei bod yn adroddiad ardderchog ar y sefyllfa ar adeg benodol, mae'n bwysig ei gweld hefyd fel fframwaith ar gyfer addasu'r rhestr wrth i'r sefyllfa newid neu i adeiladau neu wybodaeth newydd ddod i'r golwg.

Rydym yn gobeithio y bydd rhestr Trysorau Sir Bro Morgannwg yn:

- ennyn diddordeb y gymuned leol a'r gymuned ehangach yn y trysorau hyn ac yn annog pobl i ofalu amdanynt a'u cadw mewn cyflwr da.
- helpu'n sylweddol gydag addysg plant ysgol drwy roi cyfle iddynt ymchwilio i ddigwyddiadau ac adeiladau sydd o bwys lleol yn ogystal â chenedlaethol.
- sicrhau bod pob ystyriaeth yn cael ei rhoi i'r trysorau wrth gynllunio pan fo perygl i waith datblygu amharu arnynt.
- atgyfnerthu'r polisïau gwarchod yn y cynlluniau datblygu nesaf a helpu i sicrhau bod mwy o ardaloedd yn cael eu dynodi'n statudol.

Mae Cyngor Bro Morgannwg, Cadw, Ymddiriedolaeth Ddinesig Cymru, Cymdeithas Penarth a Chyngor Gwasanaethau Gwirfoddol y Fro i gyd wedi cefnogi'r prosiect hwn..

Gwnaethpwyd pob ymgais i sicrhau bod y ddogfen hon yn fanwl gywir.

Mae pob map yn cael ei ddiogelu gan hawlfraint y Goron (H) a chedwir pob hawl. Cyhoeddwyd y ddogfen gan Gyngor Bro Morgannwg o dan Rif Trwyddedu 100023424 2007.

List of Contributors

Steering Group Ray Caple (Chairman)

Audrey Poole

Graham Robertson

Richard Cole Nick Lloyd Gareth Kiddie

Community Volunteer Correspondent

Barry Alun Thomas

Gerald Gracey-Cox

Peta Goodwin
Paul Goodwin

Colwinston Robert Gwyn Thomas

Cowbridge Stan Lane

Dinas Powys Dr.Peter Elmes

Betti Digby

Robin Digby

Ewenny Cllr.Guy Shackell

Cllr.Lyn Ware

Llancarfan John Gunson

Llandough Cllr.Michael Edwards

Cllr.Brian Hill

Llandow Robert Gwyn Thomas

LlanfairHilary ThomasLlanganRay CapleLlanmaesNigel WilliamsLlantwit MajorVivian Kelly

Lyn Rees

Michaelston-le-Pit Joanne Powell
Penarth Dr.Sam Romaya

Audrey Poole
Bill Simpson
Diana Mead
Mike Evans

Pendoylan Dr.Edward Coles

Dr.Lisa Coles

Penllyn Ray Caple

Brian Gillard Cathie Brooks

Ann Jarvis

Peterston-super-Ely Dennis Nottage

Mike Ponting

Rhoose Barry Atkinson St.Athan Barry Atkinson

St.Brides Major Cllr.Pat Bevan Morgan

Cllr.Kathleen Mepham
Cllr.Peter Mepham

St.Donats John Morgan
St.Georges & St.Brides Maureen Glover
St.Nicholas Wendy Lowe

Suzanne Palmer

Sully Cllr.Raymond Cox

Cllr.Janice Bolland

Welsh St.Donats Liam Ginn

Vicky Pearce

Wenvoe Stephen Jones

Wick Cllr.Philip Thomas

Pauline Thomas

Other contributors Lindsay Cuddy

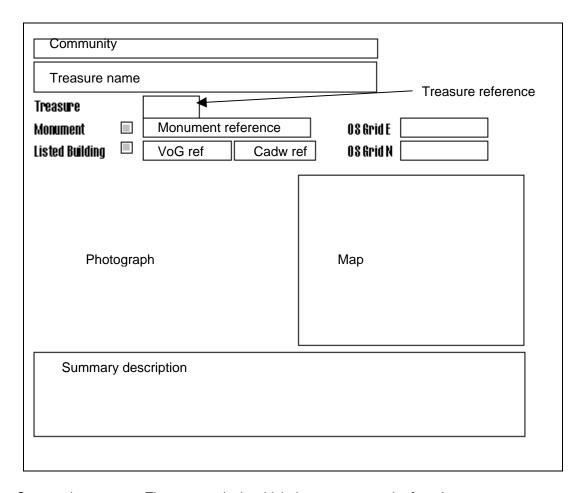
Sue Gell

Oliver Leonard Gareth Scott Bev Searle

Peter D J Thomas

Janet West Chris Williams

Explanation of entries



Community The community in which the treasure can be found

Treasure Name The name of the treasure. This is broken down to include the locality,

the street and the individual building where applicable.

Treasure Unique reference number for each treasure.

Reference

Monument Reference number given to scheduled monuments by Cadw.

Listed Building Reference numbers given to listed buildings by the Vale of Glamorgan

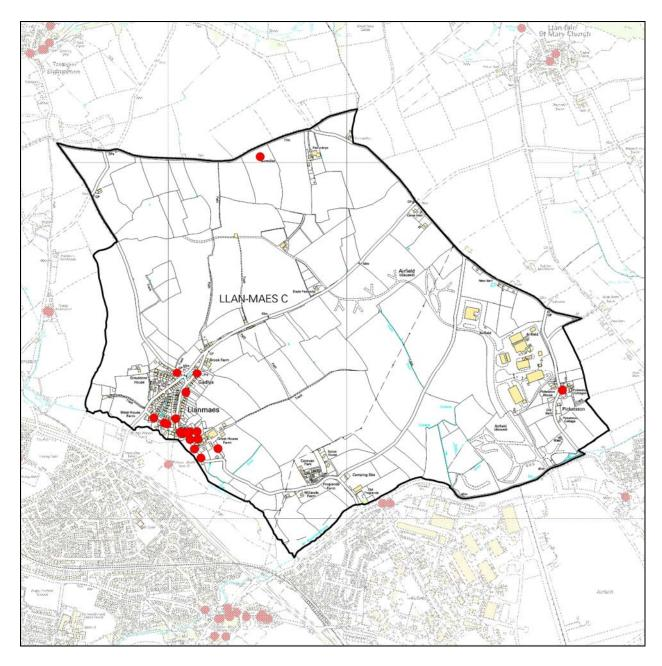
Council and Cadw.

OS Grid The eastings and northings of each treasure.

Photograph A photograph of each treasure.

Map A map of each treasure.

Summary A brief description of each treasure. Description

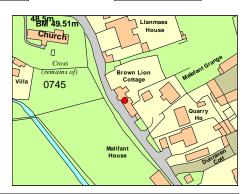


Llanmaes



Llanmaes					
Llanmaes - Bı	rown L	ion House			
Treasure		38			
Monument				OS Grid E	298121
Listed Building				OS Grid N	169443





Eighteenth century, two storey building, parallel to the road from Llanmaes to Eglwys Brewis. Formerly used as a public house, a court by the Lord of the manor and as a meeting house for the early Methodist congregations in the Vale. John Wesley preached "on Thursday at Llanmaes four miles from Fonmon to a people of simple, loving, childlike spirit." (Wesley's diary 21st August, 1746).

Llanmaes			
Llanmaes - Church	of St. Cattwg		
Treasure	31		
Monument		OS Grid	2 98067
Listed Building 🔽	10.01.00	13160 OS Grid	169486
		M S Church Farm Church Cottage Pappy Conting Poorly	Billinds House 185/179.51m Llanmaes House 17076 Brown Lion Cotage 0745

The parish church dedicated to St Cattwg (Cadoc) dates from the early thirteenth century though it may stand on much earlier foundations. It consists of a nave and lower chancel to which a tower was added in the West in 1632, according to an inscription panel. South porch and unbuttressed West tower with embattled parapet. Single Lancets to chancel. Decorated East window; other windows are square-headed. The arrangements for the rood loft are still in situ and parts of the screen survive. On the North wall a painting of St. George and the dragon is just visible. The tub font dates from the twelfth century.

Llanmaes	
Llanmaes - Church of St. Cattwg - Cross in Churchyard	

 Treasure
 39

 Monument
 □

 Listed Building
 ✓

 10.01.01
 81300





298074

169474

OS Grid E

OS Grid N

A stone Calvary or churchyard cross base, made up of four steps similar in nature to crosses found in other churchyards across the Vale. A modern cross is set in the original socket stone.

Llanmaes

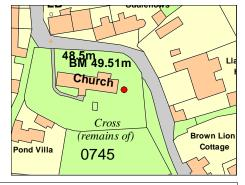
Llanmaes - Church of St. Cattwg - Railed Tomb to Nicholl Family to East of Chancel

 Treasure
 1099

 Monument
 □
 OS Grid E
 298060

 Listed Building
 ✓
 10.01.02
 81304
 OS Grid N
 169450

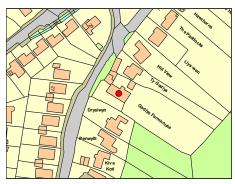




The tomb is probably very close in date to the stated death date of 1839. The Nicholls were the long time Rectors of Llanmaes and lived in Llanmaes House opposite. Large incised tomb slab of white limestone inscribed to Francis, daughter of Rev. Robert Nicholl of Dimlands and others. Listed as an early C19 churchyard monument which retains its full railings and is the burial vault of an influential local family.

Llanmaes					
Llanmaes - Ga	adlys	Farm			
Treasure		42			
Monument				OS Grid E	298099
Listed Building				OS Grid N	169708





A seventeenth century, three-unit farmhouse with outbuildings at right angles to the road. It has a saddleback roof, three stacks and square headed windows. Internally it has dressed stone Tudor archways, large open fireplaces, winding stone stair and beamed ceilings. Excavations prior to the construction of the modern housing alongside Gladlys revealed the remains of three post-medieval properties which had been occupied from the mid seventeenth century to the mid eighteenth centuries. There were also traces of a medieval structure with pottery of the twelfth to the fourteenth centuries found in the layers associated with it.

Llanmaes - Great House / Llanmaes House						
OS Grid E OS Grid N	298121 169487					
	OS Grid E OS Grid N					





C16. A stylish, whitewashed roughcast, three-storey house with front gables and moulded stone copings. The original building dates from the sixteenth century but has been much altered and remodelled to provide an example of the Renaissance style with a central stair and panelled rooms. Ownership in its early years cannot be accurately attributed, but from the beginning of the eighteenth century onwards the house was inextricably linked with the Nicholl family. Listed and highly graded as one of the best architectural and highly finished houses in the Vale.

Llanmaes							
Llanmaes - G	reat H	louse Farm	- Barı	n			
Treasure Monument		36				00 0=id	F 298145
Monument	✓	10.05.00			81299	OS Grid	•
Listed Building	٠	10.03.00			01233	OS Grid	109390





C17 barn, altered probably in the C19. Built of local limestone with a steel sheeted roof. The wall to the road has a central elliptical arch to the threshing floor with a plank door; the head would appear to be a C19 rebuilding with an increased width of door. To the left is a slit vent, to the right a taking-in door to the hayloft. Gables with slit vents, otherwise plain walling. Verges to roof indicate original thatching. Rear wall has a central blocked door with a much smaller head than on the road side, slit vent to right. Listed as a C17 barn which, despite re-roofing, has retained its character.

Llanmaes			
Llanmaes - Llanma	es House - Dovecote		
Treasure	1101		
Monument \Box		OS Grid E	298162
Listed Building 🔽	10.02.03	81301 OS Grid N	169487
		Tailbroks House House La Codenlaw A S M 3.5 m Cross (remains of) Brown Lien Cottage Abdiffart Mainfart Mainfar	Great Great Fank

Probably contemporary with the main development period of the house, 1685-1710, but it could be older as it is noticeable that the wall to the formal garden abuts it. It is clearly shown on the Tithe Map of 1843. Built of local limestone random rubble with a Welsh slate roof. Rectangular structure with a gable roof. Apparently two-storey and thus possibly a gazebo before it was a dovecote. The ground floor has a plain door on the north wall and a small window on the East wall. The upper wall has indications of a blocked window above the existing one. The west wall has a perching ledge and an arched opening to the columbarium in the gable, small opening in the South wall under the eaves.

Llanmaes					
Llanmaes - Ll	anma	es House - Gate	es, Gatepiers and	d Walls	
Treasure		1104			
Monument				OS Grid E	298106
Listed Building	✓	10.02.01	81305	OS Grid N	169479

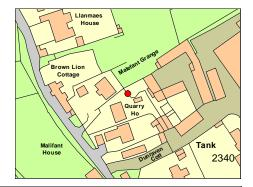




Probably early C18 in origin but with several later alterations and repairs. The tack-room attached to the south-west corner is not shown on the Tithe Map of 1843 but was probably added fairly soon afterwards. Built of local limestone rubble with ashlar piers and steps. A pair of square gate piers with base and cornice stand opposite the front door above two steps. They hold wrought iron gates which are not original, and carry very large incised vases. Listed and highly graded as an integral part of the design of the architecturally important Llanmaes House.

Liaiiiiaes				
Llanmaes - M	alifan	Castle (Llanmaes Castl	e)	
Treasure		37		
Monument			OS Grid E	298167
Listed Buildina			OS Grid N	169444





The surviving sections of walling indicate a rectangular tower aligned North-east - Southwest measuring 14.4m by 8.4m. The walls are 1.5m thick and are of lias limestone set in lime mortar. The dimensions are close to those of the twelfth century keeps at Fonmon and Ogmore. However the walls are much thinner and therefore it cannot be considered as a similar structure. It probably dates to the fourteenth or fifteenth century when the Malifant family held the manor.

Llanmaes				
Llanmaes - M	ill Hou	use Cottage		
Treasure		34		
Monument		1	OS Grid E	298183
Listed Building			OS Grid N	169339





Situated at the only suitable site in the village this, two-storey dwelling house, which lies at right angles to the stream, was originally the village watermill. Dating from the C17 this much restored building still retains a buttress support on the stream side of the house.

Llanmaes		
Llanmaes - Plais	sted Cottage	
Tnoonino	1102	

 Ireasure
 1102

 Monument
 OS Grid E
 297992

 Listed Building
 ✓
 10.03.01
 81303
 OS Grid N
 169531

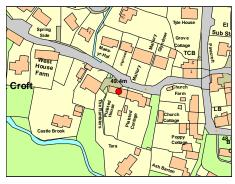




The house is in two parts, the late C17 parlour end of the earlier C17 Plaisted House and its late C20 extension. Owned by the Plaisted family in the 18th and 19th century, and until recently the later parlour was used separately as the dower house. Listed as an integral part of the historic structure of Plaisted House.

Llanmaes						
Llanmaes - P	laiste	d House				
Treasure		33				
Monument					OS Grid E	297976
Listed Building	✓	10.03.00	1	3135	OS Grid N	169536





A mid C17 two storey, two unit, direct entry house with a lateral chimney to hall and heated outer room. The house has lost a rear wing that was apparently of the original period and heated by a gable fireplace. The property was owned by the Plaisted family in the eighteenth and nineteenth centuries and until recently the outside parlour was used separately as a dower house.

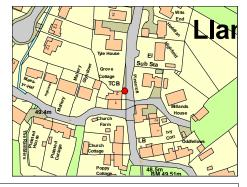
Llanmaes - Telephone Call-Box N. of the Village Centre

 Treasure
 35

 Monument
 □
 0S Grid E
 298042

 Listed Building
 ✓
 10.04.00
 13452
 OS Grid N
 169561





K6 type square, red kiosk of cast-iron construction to the standard design of Giles Gilbert Scott, architect of London. Design introduced by GPO in 1936; this example dates from the reign of King George VI. Foundry plate inscribed: "Carron Company, Stirlingshire".

Llanmaes			
Llanmaes - The Sm	nithy		
Treasure	43		
Monument	1	OS Grid E	298160
Listed Building \Box		OS Grid N	169815
road. It is adjacent t	ny now used for storage. As o the village green where a nearby Forge Cottage a	smithing artefacts are	
Llanmaes			
	Hall (Former School)		
Treasure	2495	-	
Monument	<u>'</u>	OS Grid E	298049
Listed Building		OS Grid N	169820
		Mehefin Ty	W cat W inda



C19. Constructed in local stone, with pitched, slated roof. Prominent stone stack on Southeastern elevation. Porch with pitched, slated roof. Formerly used as village school.

Llanmaes			
Llanmaes - West Fa	armhouse and Barn		
Treasure	46		
Monument		OS Grid E	297919
Listed Building \Box		OS Grid N	169565
	-backing-on-the-entry ho No evidence from the ouad.		
Llanmaes			
	ston House and Associat	ed Outbuildings	
Treasure	1103		
Monument \Box		OS Grid E	300209
Listed Building	10.06.00	81302 OS Grid N	169719
		Phittis	Picketsion State

A Tudor Gothic style house characteristic of c1840. It is shown on the Tithe map of 1843. The building is roughcast, probably over local rubble stone and has Welsh slate roofs. Associated farm buildings and cottages form an important group.

Llanmaes			
Outlying - Dome	en Fawr Round Barrow		
Treasure Monument Listed Building	638 21/1437/GM189 (GLA)	OS Grid E OS Grid N	298517 171028
	S. Dende		
Shallow round b	parrow about 20 metres in diamet	er. Bronze Age.	