

Vale of Glamorgan County Treasures



Heritage Treftadaeth LOTTERY FUNDED ARIENNIR GAN Y LOTERI

VALE of GLAMORGAN







CADW



Civic Trust for Wales



Heritage Lottery Fund Suite 5A, Hodge House, Guildhall Place, Cardiff, CF10 1DY

Directorate of Economic and Environmental Regeneration, Docks Office, Barry Dock, Vale of Glamorgan, CF63 4RT

Conservation and Design Team, Docks Office, Barry Dock, Vale of Glamorgan, CF63 4RT

CADW Welsh Assembly Government Plas Carew Unit 5/7 Cefn Coed Parc Nantgarw Cardiff CF15 7QQ

Barry Community Enterprise Centre Skomer Road, Barry CF62 9DA

Civic Trust for Wales 3rd Floor, Empire House, Mount Stuart Square Cardiff CF10 5FN

The Penarth Society 3 Clive Place, Penarth, CF64 1AU

Vale of Glamorgan County Treasures

Foreword

For many years now the recording and protection afforded to the historic environment has been bound within the provisions of a number legislative Acts of Parliament. Indeed, the Vale of Glamorgan has over 100 Scheduled Ancient Monuments, over 700 Listed Buildings and 38 Conservation Areas that are afforded statutory protection by legislation.

However, this system of statutory recognition, by its nature, only takes account of items of exceptional significance. Often there are locally important buildings that although acknowledged not to be of 'national' or 'exceptional' importance, are considered key examples of vernacular architecture or buildings, which have an important local history. It is these buildings which are often the main contributors to local distinctiveness, but which have to date, remained un-surveyed and afforded little recognition or protection.

The original County Treasures project was published by the then South Glamorgan County Council in the late 1970's. It was conceived as a locally adopted inventory of 'special features' in the former County area.

However, as a result of local government restructuring, the changes to local authority boundaries, as well as changes in responsibilities and funding mechanisms the survey was never completed, and as a consequence was not comprehensive in its coverage.

In the three decades that have passed since the original survey was attempted, the loss of a number of local buildings and landmarks, and the redevelopment of unprotected sites make the County Treasures project as relevant today as it was then. This publication is the culmination of the efforts of many individuals and groups who have been generously giving of their knowledge, time and commitment over a nearly ten year period, and without whom the County Treasures project would never have been possible. To all those involved, I extend my heart felt thanks in recognition of a job well done.

We should be proud, therefore, that this version of the County Treasures survey is complete, robust and comprehensive. It is in another respect even more valuable than its predecessor, in that this Inventory has not been compiled by the local authority, but by the communities of the Vale themselves.

Each of the 27 community areas within the Vale were surveyed by a volunteer workforce of local people, teachers, history society members, local Councillors and other interested individuals, who gave willingly and freely of their time to reveal and record the very many items that could conceivably be of architectural and historic interest; and which, further to detailed scrutiny, research and qualification, were considered worthy of inclusion. This inventory, therefore, more than any other provides an account of what is considered of local importance by local people.

The complete Treasures Inventory contains some 1200 entries. It contains a schedule giving the name of each treasure, its description, its current means of statutory protection (where relevant), a grid reference, map and photograph.

This 2007 Inventory should not however be seen as a 'final product', and although it indeed provides an excellent account and record at a fixed point in time, it also provides a framework for future additions and amendments, as more or new buildings become apparent, new information or change occurs.

It is hoped that the Vale of Glamorgan County Treasures Inventory will serve several purposes:

- It will stimulate local, and wider interest, and promote care and maintenance of identified treasures.
- It will act as a valuable educational resource, perhaps allowing local schoolchildren to research locally as well as nationally significant events and buildings.
- It will ensure that treasures are fully regarded in the planning process where they are threatened by development pressures.
- It will stimulate protectionist policies within forthcoming development plans and perhaps the recognition of further areas for statutory designation.

The Vale of Glamorgan Council, Cadw, The Civic Trust for Wales, The Penarth Society, and The Vale Council for Voluntary Services have supported this project.

Every attempt has been made to ensure that this document is as accurate as possible. The survey was undertaken between 2002 and 2007.

All content is © copyright of the Vale of Glamorgan Council and all rights are reserved.

All maps are © Crown copyright and all rights are reserved. Published by the Vale of Glamorgan Council under Licence No. 100023424 2007.

Rhagair

Ers llawer o flynyddoedd bellach, mae'r gwaith o gofnodi ac amddiffyn yr amgylchedd hanesyddol yn cael ei reoli o dan amodau nifer o ddeddfau seneddol. Mae dros 100 o Henebion Rhestredig, dros 700 o Adeiladau Rhestredig a 38 o Ardaloedd Cadwraeth ym Mro Morgannwg sy'n cael eu hamddiffyn o dan y gyfraith yn y modd yma.

Serch hynny, mae'n anochel bod system fel hon sydd wedi'i seilio ar gydnabyddiaeth statudol, yn rhoi ystyriaeth i eitemau o bwysigrwydd eithriadol yn unig. Mae hynny'n golygu bod llawer o adeiladau lleol sydd, er nad oes ganddynt unrhyw statws cenedlaethol nac eithriadol, yn dal yn nodedig am eu pensaernïaeth frodorol neu'n bwysig i hanes yr ardal. Yn amlach na pheidio, dyma'r union adeiladau sy'n rhoi cymeriad i ardal er na ddaeth neb i'w hadolygu erioed ac nad oes ganddynt fawr o statws na chynlluniau ar gyfer eu gwarchod.

Hen Gyngor Sir De Morgannwg oedd yn gyfrifol am brosiect gwreiddiol Trysorau'r Sir a gyhoeddwyd ar ddiwedd y 1970au. Bwriad y prosiect oedd llunio rhestr leol o'r holl nodweddion arbennig rhwng ffiniau'r hen sir.

Serch hynny, bu ad-drefnu llywodraeth leol, newid ffiniau awdurdodau lleol a newid cyfrifoldebau staff a threfniadau nawdd yn rhwystr i'r gwaith, ac am na chafodd yr arolwg ei gwblhau erioed, mae'r rhestr yn bell o fod yn gyflawn.

Yn ystod y tri degawd ers cynnal yr arolwg gwreiddiol, mae nifer o adeiladau a nodweddion lleol amlwg wedi diflannu, a safleoedd diamddiffyn wedi'u datblygu, sy'n golygu bod y prosiect yn fwy perthnasol heddiw nag erioed. Ffrwyth ymdrech nifer o unigolion a grwpiau ymroddgar a fu'n rhoi'n hael o'u hamser a'u gwybodaeth am bron i ddeng mlynedd, yw'r cyhoeddiad hwn. Heb eu cymorth, ni fuasai'n bosibl cynnal prosiect Trysorau'r Sir o gwbl, a hoffwn ddiolch o galon i bawb am ddod i ben â'r gwaith mor dda.

Mae pob rheswm i ni fod yn falch o'r fersiwn cyflawn, cadarn a chynhwysfawr hwn o'r arolwg ar Drysorau'r Sir. Mae'n fwy gwerthfawr fyth na'r un flaenorol hefyd am mai cymunedau'r Fro eu hunain a fu'n ei lunio'n hytrach na'r awdurdod lleol.

Cafodd pob un o'r 27 cymuned yn y Fro ei hadolygu gan dîm gwirfoddol o bobl leol, athrawon, aelodau cymdeithasau hanesyddol, Cynghorwyr lleol a rhai eraill â diddordeb yn y maes. Rhoesant yn hael o'u hamser heb dâl er mwyn dod o hyd i'r holl eitemau a allai fod o ddiddordeb pensaernïol neu hanesyddol, a'u cofnodi. Cafodd y rhai teilwng eu hychwanegu at y rhestr ar ôl llawer o waith ymchwil ac archwilio manwl. Dyma'r rhestr felly sy'n adlewyrchu orau'r eitemau sydd o bwys gan bobl yn eu hardaloedd eu hunain.

Mae 1200 o eitemau i gyd ar y rhestr drysorau gyflawn. Mae pob cofnod yn cynnwys enw'r eitem, disgrifiad ohoni, y ddarpariaeth sydd ar gael o dan y gyfraith ar gyfer ei gwarchod (pan fo hynny'n berthnasol), cyfeirnod grid, map a llun.

Serch hynny, ni ddylid ystyried rhestr 2007 yn rhestr gyflawn o bell ffordd. Er ei bod yn adroddiad ardderchog ar y sefyllfa ar adeg benodol, mae'n bwysig ei gweld hefyd fel fframwaith ar gyfer addasu'r rhestr wrth i'r sefyllfa newid neu i adeiladau neu wybodaeth newydd ddod i'r golwg.

Rydym yn gobeithio y bydd rhestr Trysorau Sir Bro Morgannwg yn:

- ennyn diddordeb y gymuned leol a'r gymuned ehangach yn y trysorau hyn ac yn annog pobl i ofalu amdanynt a'u cadw mewn cyflwr da.
- helpu'n sylweddol gydag addysg plant ysgol drwy roi cyfle iddynt ymchwilio i ddigwyddiadau ac adeiladau sydd o bwys lleol yn ogystal â chenedlaethol.
- sicrhau bod pob ystyriaeth yn cael ei rhoi i'r trysorau wrth gynllunio pan fo perygl i waith datblygu amharu arnynt.
- atgyfnerthu'r polisïau gwarchod yn y cynlluniau datblygu nesaf a helpu i sicrhau bod mwy o ardaloedd yn cael eu dynodi'n statudol.

Mae Cyngor Bro Morgannwg, Cadw, Ymddiriedolaeth Ddinesig Cymru, Cymdeithas Penarth a Chyngor Gwasanaethau Gwirfoddol y Fro i gyd wedi cefnogi'r prosiect hwn..

Gwnaethpwyd pob ymgais i sicrhau bod y ddogfen hon yn fanwl gywir.

Mae pob map yn cael ei ddiogelu gan hawlfraint y Goron (H) a chedwir pob hawl. Cyhoeddwyd y ddogfen gan Gyngor Bro Morgannwg o dan Rif Trwyddedu 100023424 2007.

List of Contributors

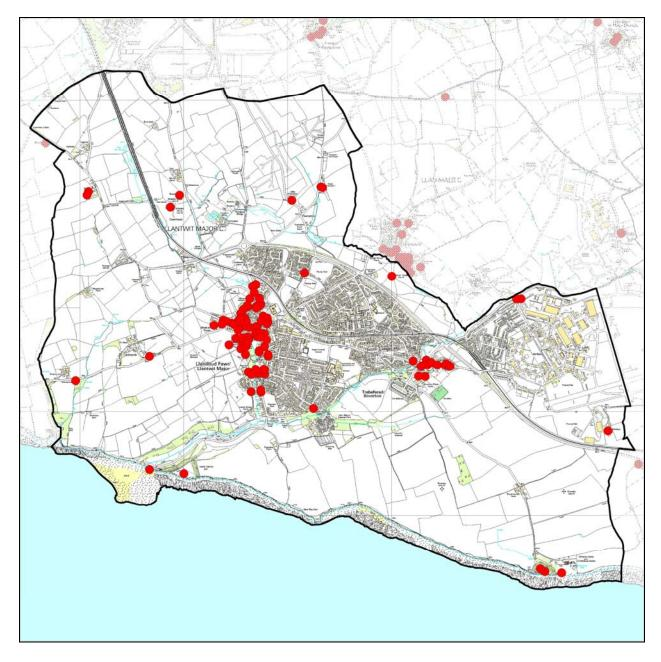
Steering Group	Ray Caple (Chairman) Audrey Poole Graham Robertson Richard Cole Nick Lloyd Gareth Kiddie
Community	Volunteer Correspondent
Barry	Alun Thomas
	Gerald Gracey-Cox
	Peta Goodwin
	Paul Goodwin
Colwinston	Robert Gwyn Thomas
Cowbridge	Stan Lane
Dinas Powys	Dr.Peter Elmes
	Betti Digby
	Robin Digby
Ewenny	Cllr.Guy Shackell
	Cllr.Lyn Ware
Llancarfan	John Gunson
Llandough	Cllr.Michael Edwards
	Cllr.Brian Hill
Llandow	Robert Gwyn Thomas
Llanfair	Hilary Thomas
Llangan	Ray Caple
Llanmaes	Nigel Williams
Llantwit Major	Vivian Kelly
	Lyn Rees
Michaelston-le-Pit	Joanne Powell
Penarth	Dr.Sam Romaya
	Audrey Poole
	Bill Simpson
	Diana Mead
	Mike Evans
Pendoylan	Dr.Edward Coles
	Dr.Lisa Coles

Penllyn	Ray Caple
	Brian Gillard
	Cathie Brooks
	Ann Jarvis
Peterston-super-Ely	Dennis Nottage
	Mike Ponting
Rhoose	Barry Atkinson
St.Athan	Barry Atkinson
St.Brides Major	Cllr.Pat Bevan Morgan
	Cllr.Kathleen Mepham
	Cllr.Peter Mepham
St.Donats	John Morgan
St.Georges & St.Brides	Maureen Glover
St.Nicholas	Wendy Lowe
	Suzanne Palmer
Sully	Cllr.Raymond Cox
	Cllr.Janice Bolland
Welsh St.Donats	Liam Ginn
	Vicky Pearce
Wenvoe	Stephen Jones
Wick	Cllr.Philip Thomas
	Pauline Thomas
Other contributors	Lindsay Cuddy
	Sue Gell
	Oliver Leonard
	Gareth Scott
	Bev Searle
	Peter D J Thomas
	Janet West
	Chris Williams

Explanation of entries

Community	
Treasure name	Treasure reference
Treasure Monument Monument Monument reference Listed Building VoG ref Cadwing	OS Grid E
Photograph	Мар
Summary description	

Community	The community in which the treasure can be found
Treasure Name	The name of the treasure. This is broken down to include the locality,
	the street and the individual building where applicable.
Treasure	Unique reference number for each treasure.
Reference	
Monument	Reference number given to scheduled monuments by Cadw.
Listed Building	Reference numbers given to listed buildings by the Vale of Glamorgan
	Council and Cadw.
OS Grid	The eastings and northings of each treasure.
Photograph	A photograph of each treasure.
Мар	A map of each treasure.
Summary Description	A brief description of each treasure.



Llantwit Major



Llantwit Major						
Boverton - Na	vron					
Treasure		2257				
Monument				OS Grid E	298292	
Listed Building	✓	11.01.10	83395	OS Grid N	168440	
			17	Haad Bungalow 30 Strong Pro LB Broyesign Broyesign		35.7m Lijs Geinny 3441 The Gatehouse
C16 / C17 cott two cottages. I					al house conver	ted into

Llantwit Major					
Boverton - The Cau	iseway				
Treasure Monument	608		OS Grid	1E 298281	
Listed Building 🛛 🔽	11.01.09	1324	1 OS Gric	168436 N	
			\sim		Bovertörr 35.7m 3441 The Gatehous

C16 / C17 cottages. Visited by Edward VIII in 1936. Part of original house converted into two cottages.

Llantwit Major
Boverton - Boverton House - Wall and Gateway Opposite (South)
Treasure 2260
Monument 🗆 OS Grid E ²⁹⁸³³⁸
Listed Building ☑ 11.01.14 83404 OS Grid N 168448
Bub Sta Bovertor House Bub Sta Bovertor House </td
C19 enclosure, but may contain earlier parts
Llantwit Major
Boverton - Boverton House - Walls and Railings
Treasure 2259
Monument Image: Control of the second s
Listed Building 🗹 11.01.13 83393 OS Grid N 168465
Probably C19 rebuilding of C18 wall.



Probably late C16 or early C17 in origin and contemporary with Boverton House (qv). The enclosure walls have been repaired since but otherwise appear unaltered. Built presumably as a sheltered kitchen garden, but it seems to have been unused for many years.

Llantwit Major		
Boverton - Boverton House with Attached St	table Range	
Treasure 607		
Monument 🗆	OS Grid E	298381
Listed Building 🗹 11.01.12	13244 OS Grid N	168472
Circle if in the utilities in the utilities one of the	El Sub Sta FB El Sub Sta Taymon Taymon Star Star Star Star Star Star Star Star	Conserved Conser

Significant building in the village scene. C16/C17. Two storeys with attic, five gabled dormers, square headed windows, slate roof with four chimneystacks. Single storey outbuilding range at East end. The grounds of this house may have included the site of St. Bartholomew's Chapel (1150). It was probably Portney House from 1580 and altered by the Seys Family c1740.

Llantwit Major							
Boverton - Bov	ertor	Park House					
Treasure Monument		1459			OS Grid E	298257	
Listed Building	✓	11.01.07	1	3246	OS Grid N	168341	
				Cise Saturn Cost Cost Cost Cost Cost Cost Cost Cost		Salati Te seasons Cattle Crito	To Falls
incorporating n beams from an pebbledash cla	nullio earli iddin runn	ng of an earlier ned windows of ier building, pos g. Slate roofs, w ing North West a.	Boverton Pl sibly Boverte rith hipped re	ace style a on Place. 1 oof to Sout	and stoppe Two storey th East ele	ed and chamfere vs. Stone walls vertion and with	with two
Llantwit Major							
-	ertor	Place (Remain	s of) Includi	ng Bee-Bo	les		
Treasure Monument		606 21/3499/GM42	2 (GLA)		OS Grid E	298257	
Listed Building	✓	11.01.08	1	3245	OS Grid N	168341	
					A management of the second sec		3441 Versioner V
Originally the h	ouse	of the steward	of the mano	r, when the	e manor w	as retained by I	Robert

Originally the house of the steward of the manor, when the manor was retained by Robert Fitzhamon. Rebuilt by Roger Seys, Attorney General for Wales, 1597-8. Passed by marriage of Jane Seys to Robert Jones of Fonmon in 1762. Abandoned in the first half of the C19. Three storeys plus gables. Seven bay NW elevation with projecting tower. Higher gabled tower wing. Now ruinous.

Llantwit Major						
Boverton - Cherry T Court Cottages]	ree Cottage [Fo	ormerly part of	Boverton			
Treasure	609					
Monument 🗌			08	6 Grid E	298437]
Listed Building 🔽	11.01.15	833	386 0	6 Grid N	168448]
			Boverooffices			Constants

Late C16, pleasant stone built two-storey rubble cottage. Slate roof, three dormers, central arched stone doorway, A late C16 house re-fenestrated and substantially altered in the C19, probably originally having a central arch doorway leading into a passage at the rear of the central fireplace. Lateral stone stairways in outshuts on the rear of the house. Later subdivided into two dwellings.

Llantwit Major		
Boverton - Orchard House		
Treasure 2263		
Monument 🗆	OS Grid E	288538
Listed Building 🗹 11.01.17	83397 OS Grid N	168440
The first bistoric bouse at the eastern entry t	GECHARD LODGE GECHARD LODGE GEM 40.500 Orchard Lo Children Ch	Eq. 43.3m BoxErrow Roya Farm Orchard se House Carrey With Carrey With

The first historic house at the eastern entry to Boverton. This house appears to originate in the C17 but evidence is now very fragmentary due to its wholesale rebuilding in the mid C19, and the house now has very much the character of that period. It began as possibly two builds of different date which were amalgamated as well as changed in the mid C19.

Llantwit Major	
Boverton - Orchard House Folly	
Treasure 867 Monument OS Grid E 298580	
Listed Building	
Folly in garden of Orchard House. Built originally as a "smoking house" for the Redwoo males in the C19. Now dilapidated but protected as a curtilage structure to the primary listed building.	d
Llantwit Major Boverton - Orchard Lodge	
Treasure 611 Monument OS Grid E 298511 Listed Building OS Grid N 168445	
For the set of the se	Jorth

Llantwit Major		
Boverton - Tudo Cottages]	Cottage [Formerly part of Boverton Court	
Treasure	2262	
Monument	OS Grid E 298474	
Listed Building	11.01.16 13243 OS Grid N 168455	
Late C16, two st C18 rear wing. N	where the the the the the the the the the th	iana Juliana Juliana Juliana Juliana Juliana Juliana Juliana Juliana Juliana Juliana Juliana Juliana Juliana Juliana Juliana N.
Llantwit Major		
Boverton - Tyle I	use	
Treasure Monument Listed Building	605 OS Grid E 298205 11.01.43 13247 OS Grid N 168487	
-	Alter House Clinton 1 36.07 House Bids Binwood	

C16 house formerly the main farm house on the Boverton Estate. It has an inglenook - style fireplace and beamed ceiling.

El Sub Si

LB

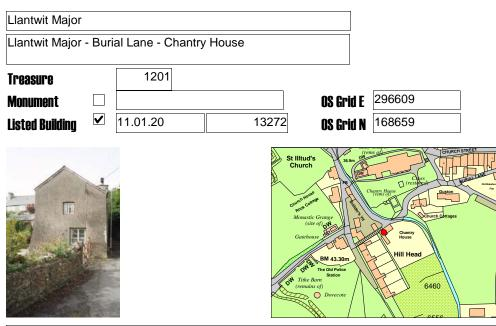
Llantwit Major			
	2 Methodist Lane - Cottage	s	
Treasure Monument Listed Building	1205	OS Grid E OS Grid N	296775 168624
		Car Park Club Presby Resolution	Barry Connection of the second
A group of whitewas	hed rubble cottages with a	slate roof.	
Llantwit Major Llantwit Major - Bake	ers Lane - Ivy Cottage		
Liantin Major Dake	to Lane ivy Collage		

Llantwit Major - Bak	kers Lane - Ivy Cottage		
Treasure	1451		
Monument		OS Grid E	0
Listed Building \Box		OS Grid N	0
Late C16 and C17 t	two storey stone built hours	Mid Well	
	-		

Llantwit Major - Bak Treasure	kers Lane - Mid Well		
Treasure			
	1450		
Monument 🗌	·	OS Gri	1E 296284
Listed Building \checkmark	11.01.04	13250 OS Gri	IN 168831
		West-end Tow	Nordent Version Ve Version Version Ver

sides, with segmental stone arched roof and in front with stone pilasters flanking two iron doors. Spring still in use. The water from the spring connects with the pond at West-end Town.

Llantwit Major				
Llantwit Major - Bak	ers Lane - Numbers 1 and 2	The Gardens		
Treasure	218			
Monument 🗌		OS Grid E	296410	
Listed Building		OS Grid N	168869	
			Huntsman's Cottage	h, WH I stem in the
C19. Two projection	s with interesting fretted bar	ge boarding, central	stack.	



Across the road from the now ruined chantry priest's house and alongside the route from the church to the grange, this two storey house dates from C.1600 and has stone walls with pebbledash cladding. There is evidence that it was once thatched and there is some conjecture that it may have been a watermill in the C16.

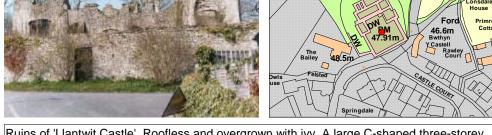
Llantwit Major							
Llantwit Major - Samsons Well	Cas	tle Street - O	pposite Do	wncross Far	m -		
Treasure		205					
Monument					OS Grid E	296660]
Listed Building	✓	11.01.24		13284	OS Grid N	169206]
				5516	6020	51.65m Great House 50.3m Duckdown Duckdown Dockdown Dockdown Carage	
						as Nancy's Well Formerly called	

Llantwit Major				
Llantwit Major -	Castle Street - D	Downcross Farmhous	e	
Treasure	206			
Monument			OS Grid E	296677
Listed Building	✓ 11.01.25	13290	OS Grid N	169148
				SP Ducidom Degraces Corage Co
house with ston		ed, three stacks, cent		g the earlier. Two-storey roof, formerly thatched.

Llantwit Major			
Llantwit Major - Cas	tle Street - Felsted - Wall		
Treasure	213		
Monument 🗌		OS Grid E	296571
Listed Building \Box		OS Grid N	168984
		The Owis House House Fear	The state of the endineers
Massive rubble wall 'Castle'.	with arched doorway. Tend	s to echo the appea	rance of the adjacent



Llantwit Major - Cas 'Llantwit Major Cast		lace also known	as		
Treasure	209				
Monument 🗸	21/1493/GM137	(GLA) R	OS Grid E	296611	
Listed Building 🛛 🔽	11.01.21	13286	OS Grid N	169024	
LANGE	States A.		Mansion (remains of)	Bronelwyn 44.8m	Pleasant FB



Ruins of 'Llantwit Castle'. Roofless and overgrown with ivy. A large C-shaped three-storey house of the late C16 incorporating part of an earlier structure. The house has a symmetrical façade with dressed-stone mullioned windows and decorative stucco rendering. Possibly built by Edward Van (of the Marcross family), it remained with the family until 1694. The forecourt and adjoining enclosures are of later C17 date. Said to be haunted by a ghost - the White Lady.

Llantwit Major							
Llantwit Major -	Cast	tle Street - C	Old Place C	ottage			
Treasure Monument Listed Building		207		13285	OS Grid E OS Grid N	296634 169089]
					Horsecrot Barn D Od Place Od Place (remains of) Bron (remains of)	Ogney Development	Corner House Market
	/s, st	one stairs a	nd double of	ceilings. Th	ree stacks, ce	ain entrance. Tuo entral entry, rende	
Llantwit Major							
Llantwit Major -	Chu	rch Lane - I	Barn				
Treasure		226					
Monument					OS Grid E	296521]
Listed Building					OS Grid N	168785]

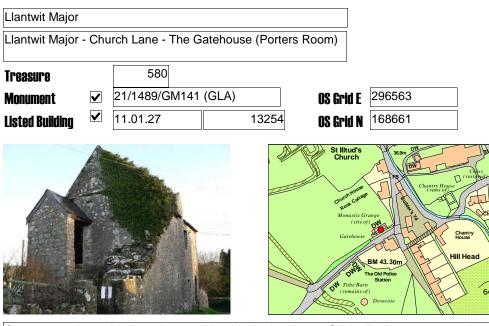


Outbuilding formerly of Plymouth House. Solid structure built of local stone, slate roof, stairs to the first floor, square headed openings with wide lintels. The building has been converted to a domestic dwelling. Mostly mid C19 - the building is shown on only part of this site on early 1840s Tithe Map. Stone walls and slate roofs.

Llantwit Major]	
Llantwit Major - Ch	urch Lane - Ch	urch House			
Treasure	1198			J	
Monument 🗌			OS Gr	id E	296564
Listed Building \Box			OS Gr	id N	168710
	T		(Gateb	tic Gran	on Chantry
Situated between the substantial cottage either end. Dating f	that now has o	coloured rend			

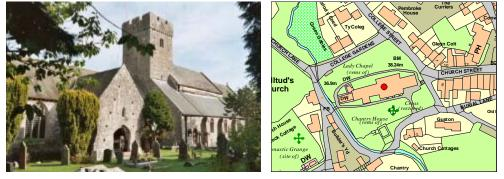
Llantwit Major						
Llantwit Major -	- Chu	rch Lane - Dovecote				
Treasure		581				
Monument	✓	21/1489/GM140 (GLA)		OS Grid E	296549]
Listed Building	✓	11.01.28	13253	OS Grid N	168603	
					nastic Grange (site of 54) Hehouse But 43.30m The Odf Palce Station Market Station Dovecte	Charty Hill Head
A medieval circ	relur	dovecote built of roughly	, coursed	limestone with	a conical stone	roof

A medieval circular dovecote, built of roughly coursed limestone with a conical stone roof. Dovecotes were common in most medieval granges and farms, especially in corn growing areas where doves and pigeons helped to scavenge spillages after the harvest. The circular form of the dovecote enabled the maximum number of nesting places to be constructed in the walls and circular platforms were usually constructed to give easy access to collect the eggs.

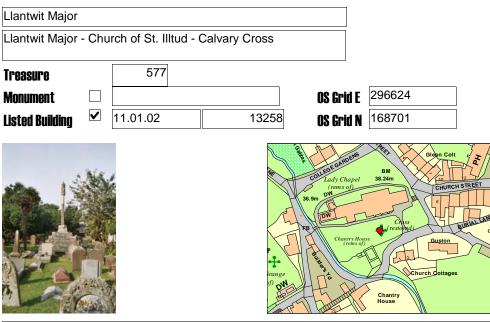


C13 rectangular, gabled gatehouse with a blocked archway. Originally the entrance to the grange belonging to Tewkesbury Abbey. The gatehouse together with the dovecote are all that remain of a much larger group of domestic buildings on the site. The gatehouse provided the main entry into the farm, the foundations of which were revealed during excavations in 1911-14 and 1937. It was sturdily built over an archway entrance now blocked up. The height of the gable walls above the roofline indicates that the building was once thatched.

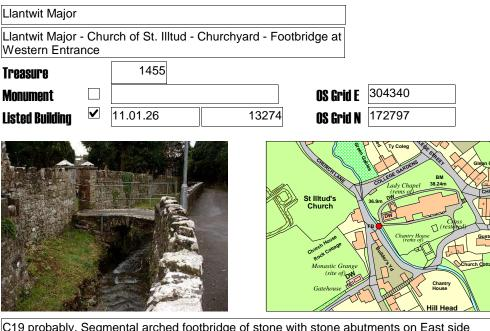
Llantwit Major						
Llantwit Major	- Chu	rch of St. Illtud				
Treasure		1199				
Monument					OS Grid E	296617
Listed Building	✓	11.01.01		13259	OS Grid N	168720



The largest parish church in the area, it is really two churches linked by a tower. The western church is the older dating from the C12 and was re-roofed in the C15. The Eastern Church dates from the C13. Described by John Wesley as 'The most beautiful and the most spacious church in Wales', the present building almost certainly occupies the site of Illtud's monastery founded in the C5. The Church itself is listed as grade I, whilst the surrounding walls and gates are grade II.



Splendid restored churchyard Calvary on the South of the churchyard, massive stone steps, slender shaft and decorated head. Original probably destroyed during the two iconoclastic movements in the C16 and C17. The remains of the medieval work comprise the lower part of the shaft and an octagonal stone base with pyramidal stops, both shaft and base mounted on six square stone steps, diminishing in size. The upper shaft and a canopied cross were added in 1919, the cross having been damaged in the C16 or C17 in the reforming zeal of the time. The new sections were designed by G. E. Halliday, the Diocesan architect to a commission from Colonel Frank Gaskell whose son was killed in action in 1916. The head contains on one side a representation of the crucifixion and on the other the figure of St. Illtud.

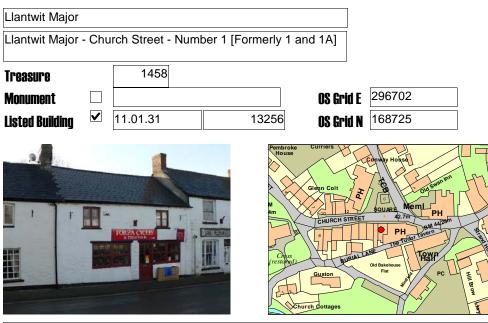


C19 probably. Segmental arched footbridge of stone with stone abutments on East side and flat modern concrete deck. C19 iron rail balustrade, terminating in square uprights with pyramidal finials.

Llantwit Major							
Llantwit Major - Gates	· Chu	rch of St. Illtud -	Churchyard V	Valls and			
Treasure		2255					
Monument				0	S Grid E	296603	
Listed Building	\checkmark	11.01.03	312	57 0	8 Grid N	168674	
Mostly C19 with	1 C 20	Prepairs althour	The same earlier	Tithe Barn (remains of)	3.6 m m R R R R R R R R R R R R R R R R R R R	Chape a 24 First Chape a 24 First Chape a 24 First Chape a 24 First Chapter a 24 First Ch	N
		t have been wall			y 58 m		

Llantwit Major						
Llantwit Major - Chu House	rch of St. Illtud	- Former Chantry	/ Priest's			
Treasure	1200					
Monument			OS Gri	d E 2	96617	
Listed Building 🛛 🔽	11.01.19	1325	OS Gri	d N 1	68687	
		ite of use	AR AS.30m	the chapel	Chass Cresse Church Case Church Case Chartry House Hill Head	n

The house stands on the South edge of the churchyard opposite the Raglan chantry where the priest officiated daily. It was a two-storey building, with one heated room at each level, the upper level also being provided with a garderobe. Chantries were dissolved after 1547. Subsequently the building was most recently used as a smithy. Bombed in 1941, it is now a roofless ruin.



C16 to early C17 origin, altered. Two storeys. Stuccoed cladding. Slate roof with same roofline as Tudor Tavern Public House (See 1457). No 1A (left hand house) has stone stairs at East end by former fireplace; the early doorway in the Tudor Tavern on South side of fireplace is probably related to this house.

Llantwit Major						
Llantwit Major - Chu	rch Street - Old	Swan Inn				
Treasure	1195					
Monument 🗌				OS Grid E	296730	
Listed Building 🔽	11.01.29	13	260	OS Grid N	168757	
			AN COR	SQUARE MemL	PC A DOWN OF A D	Kingse Aterage H PH PH PH PH PH PH PH PH PH PH PH PH PH

A substantial private dwelling house of the late C16 made up of two units. The house retains much of its fine dressed sandstone detail including doorways. It is not certain when it became an inn because these houses were generally known by the name of the inn keeper rather than any other title. It was in the ownership of the Maddocks family c1650 who issued trade tokens at the time of the Civil War, because of the interruption to the banking system. These tokens can be seen in the National Museum of Wales. The Inn was used as a meeting place for the court leet of the manor of Llantwit which was no longer big enough to merit the use of the Town Hall.

Llantwit Major		
Llantwit Major	- Church Street - Town Hall	
Treasure	1196	
Monument		OS Grid E 296735
Listed Building	✓ 11.01.18	13248 OS Grid N 168717
		Bienn Colt Convey House Bienn Colt CHURCH STREET PH CHURCH STREET CHURCH STREET C

A rare C16 civic building which also includes some medieval structure, located at the historic core of the town. Built of unevenly coursed limestone rubble walls with a Welsh slate roof. The Town Hall, said to have been built by Gilbert de Clare, was a manorial court, where the affairs of the manor were decided.

Llantwit Major			
Llantwit Major - Chu	urch Street - Tudor Taverr	Public House	
Treasure	1457		
Monument 🗌		OS Grid E	296712
Listed Building 🔽	11.01.30	13255 OS Grid N	168722
		Church Cottages	Hy Holes
Late C16 to early C Slate roof; stone an	17, altered; taller wing of d brick stacks.	circa 1900 to East. Stu	ccoed three bay front.

Llantwit Major			
Llantwit Major - Colhugh Garden Wall	n St Quaintways Wit	h Attached	
Treasure	2265		
Monument 🗌		OS Grid E	296810
Listed Building 🗹 11.0	01.32	83400 OS Grid N	168545
Probably C17 in origin be extension is not shown of			den view den vi

Llantwit Major					
Llantwit Major - 0	Colhugh Street -	Anchor Cottage	es		
Treasure	1197				
Monument			OS Grid I	296796	
Listed Building			OS Grid I	168691	
			Memil PH 7m PH 1m usa 4/2011 H usa 4/2011 H Halp PC II P Car Park		Chy Court Court Garage

Mid C17 or early C18 two unit end-entry house with hall and inner room. When built Anchor Cottage had a doorway alongside its fireplace leading on to the hall. The stairs to the first floor were to be found on the opposite side of the fireplace to the doorway.

Llantwit Major		
Llantwit Major - Colhugh Street - Old Rosed	ew House	
Treasure 2261		
Monument 🗆	OS Grid E	296739
Listed Building 🗹 11.01.35	83396 OS Grid N	168206
	Part of the state	21.6m BM 22.63m

Early to mid C17 possibly three unit house of which this house has the hall and inner room; with the additions on the North of a probably C18 barn now included in the larger late C20 house. It may be that this section was a c1600 end entry two-unit house which had a kitchen added to the South, now Rosedew.

Llantwit Major	
Llantwit Major - Colhugh Street - Rosedew	
Treasure 594	
Monument 🗆	OS Grid E 296742
Listed Building 🗹 11.01.36	13262 OS Grid N 168188
	The which this was the kitchen: with the addition

Early to mid C17 possibly three-unit house of which this was the kitchen; with the additions on the South of the mid C19 granary now incorporated into a larger late C20 house. It may be that this section was an addition to a c1600 end entry two-unit house which is now Old Rosedew House. Shown on OS map as Old Rosedew House.



Pre 1840, last remaining thatched cottage in Llantwit. C17 origin. Exterior much altered, one ground floor window retains dripmould and moulded stone frame (mullion cut away). Rendered, thatched roof with straight eaves, three stone stacks, two-storey. The type is more characteristic of the hill country. A doorway entered the building between the domestic accommodation and the cow house, the lower floor of the former consisting of a hall and inner room. A later kitchen was inserted into the cow house and the entrance moved.

Llantwit Major							
Llantwit Major - Attached Garde		Street - Ty	/-Ny & Quain	tways Witl	า		
Treasure		583					
Monument		i			OS Grid E	296810	
Listed Building	✓ 11.0	01.33	1:	3261	OS Grid N	168534	
				Bryn	Tan-y-Lian		Baytree House

A pair of two-storey cottages dating from the C18 with stone whitewashed walls, slate gabled roofs and a brick and stone stack to the north. There is a large square stack in the middle and a tall stone stack in front of the ridge to the south. Quaintways has been used as a craft centre, tearoom and restaurant.

RA

Lantwit Major	
Llantwit Major	
Llantwit Major - Colhugh Street - Woodford	House
Treasure 595	
Monument	OS Grid E 296761
Listed Building	OS Grid N 168087
	Farm
by Mr. Daniel Jones a noted solicitor, and for	used until 1873 as the vicarage. Once occupied ounder of the Cardiff Royal Infirmary and the not rendered. Now three separate properties.

Llantwit Major					
Llantwit Major - 0	College Street - Brool	klands Cottage			
Treasure	227				
Monument			OS Grid E	296603	
Listed Building	11.01.60	13275	OS Grid N	168822	
		BM 39.57m	Hill Corrange WESTHULL ST Swine Bridge Of Phymouth House 39.3m Typart No. Type Type Type Type Type Type Type Type	250 Procession Procesi	

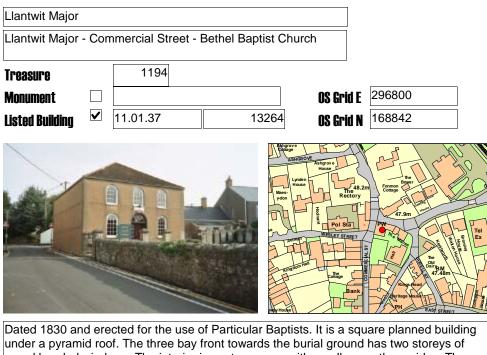
Two-storey, cement rendered, two chimneystacks, square headed window openings. Doorway porch. Pre 1780 building.

Llantwit Major					
Llantwit Major - Co	llege Street - Plyn	nouth House			
Treasure	223				
Monument 🗌			OS Grid	E 296530	
Listed Building 🔽	11.01.39	1327	6 OS Grid	168827	
			29.6m Conses 29.6m Conses 29.6m Conses 29.6m	Plymosth House BM 39.57m ECE ST 39.	Swine Bridge Tool Brood Hand

The C16 manor house of Edward Stradling. Previously known as 'Great House Farm' renamed through connection of the Nicholl family with Earl of Plymouth, mid C19. The house consists of one large hall with later partitions. Rendered frontage, slate roof, central barge boarded gable. Two storey plus attic in gable, five windows, wood mullioned and transomed casements. Gabled rearward wing with square rubble stacks. C17 remodelling of late C16 house with roof level raised but reusing trusses of arched brace form suggesting an open first floor hall.

Llantwit Major					
Llantwit Major - Mounting Block	College Street - Plyr and Gate	mouth House - Gai	rden Wall		
Treasure	225				
Monument			OS Grid E	296538	
Listed Building	✓ 11.01.40	83392	OS Grid N	168810	
Harao maunting	a block upod for the	3968		Hadden and a second and a secon	

Horse mounting block, used for the patrons of Plymouth House. Five steps of stone construction.



under a pyramid roof. The three bay front towards the burial ground has two storeys of round headed windows. The interior is contemporary with a gallery on three sides. The pulpit is set between two windows at the far end. A school room and minister's house is attached. A Baptist group is recorded as worshipping in Llantwit Major in 1819. The chapel's opening is said to have been attended by the famous Welsh preacher Christmas Evans.

Llantwit Major					
Llantwit Major	- Cou	rt Close - The Ol	d House		
Treasure		2266			
Monument				OS Grid	E 296739
Listed Building	✓	11.01.38	13270	OS Grid	169032
				e orchard	



Early C17 two storey cottage, originally with chimney backing on to entry (RCAHMW type B); C18 or early C19 extension to left hand or south-west, beyond original entry. This extension is shown on the 1840 Tithe Map.

Llantwit Major			
Llantwit Major - Fla	nders Road - Flanders F	arm	
Treasure	587		
Monument		OS Gri	de 296621
Listed Building 🔽	11.01.49	13266 OS Gri	d N 168381
			Handers Farm

A C17 stone built two-storey farmhouse originally consisting of a lobby entrance, hall, kitchen and a stairway alongside the fireplace in the hall to the upper floor. Much altered in the C19 and given a symmetrical façade. The C19 gates, gateposts and garden walls indicate that the splendid setting and grounds date from that period.

Llantwit Major					
Llantwit Major - and Gate	Flanders Road - Fla	anders Farm - Gar	rden Wall		
Treasure	2272				
Monument			OS Grid E	296638	
Listed Building	✓ 11.01.50	83391	OS Grid N	168333	
Both the wall ar	the gateway are p	brobably from the	Fanders Farm	C19.	IT STATES

Llantwit Major					
Llantwit Major - Flar	nders Road - Lo	wer House			
Treasure	593				
Monument			OS Gria	296648 296648	
Listed Building 🔽	11.01.51	1326	7 OS Gria	168190	
				entre dans entre dans	P2 21.5m Header Reader

A C16 house with lateral chimney to the main room, winding stone stairway and stone arch doorway. Cart house and barn added at the lower end and a kitchen onto the rear. Originally a two-unit house consisting of a hall and a parlour on the ground floor. Entrance to the house was via a door backing onto the chimney of the hall, whilst the parlour possessed a lateral chimney. The addition of the coach house and a kitchen occurred about a century after the original construction and points to the increased affluence of the occupiers.

Llantwit Major							
Llantwit Major	- Flan	ders Road	- Number 1	(Malta Hou	se)		
Treasure Monument		2270			OS Grid E	296777	
Listed Building	✓	11.01.46		83394	OS Grid N	168404	
				House		B B B B B B B B B B C C C C C C C C C C	Gwynfa Bewood Tree Bungadow HOUSES
Shown on the	1840	Tithe Map a	and probabl	y dates from	n very shortly	before ther	1.

Llantwit Major					
Llantwit Major - Flan	iders Road - Nur	mber 2			
Treasure Monument Listed Building	2271	83384	OS Grid OS Grid]
Shown on the 1840	Tithe Map and p	The Winkle Highese	Horostened Training Conserve	Barrier Barrier Barrier	Ross Cottag

Llantwit Major						
Llantwit Major - Flan	iders Road - Nur	nber 4				
Treasure	1206					_
Monument 🗌		1	OS G		96691	
Listed Building 🛛 🗹	11.01.48	132	265 OS G	rid N ¹	68406	
			Flush			Church Daredyy of Daredyy of Daredy of Dared Daredy of Dared D
C16 / C17 cottage w Tudor arched doorw			nimney and fir	eplace	of the main r	oom.

Llantwit Major				
Llantwit Major - Flan	ders Road - Wr	nite House		
Treasure Monument 🛛 Listed Building	590		OS Grid E OS Grid N	296705 168367
			Plush Car Ale Sub Sta	The White Huse
The White House, so 1840. Its main block symmetrical façade a originally had an iror associated with the I evidence for this link colony of Llantwit as converted into flats.	seems to be ta and the position veranda along ow Countries h . Together with	Il and narrow, ning of the win its front. This nence the nam adjacent build	an impression enl dows in the gable area of the town h e Flanders and th lings is said to cor	hanced by the ends. The façade has always been ere is historical
Llantwit Major				
Llantwit Major - Ham	Lane - Ham M	anor Lodge		
Treasure Monument Listed Building	596		OS Grid E OS Grid N	297247 168031
		Í		And VENO
Pre 1840. Two store of the former Ham H				. The remaining building ved by a fire in 1947.

Pre 1840. Two storey stone rubble dwelling with a gabled slate roof. The remaining building of the former Ham House site, the main house of which was destroyed by a fire in 1947. The building has stone walls with brick dressings. Projecting porch wing with arch chamfered doorway with dripstone. Gentrified. Acted as the lodge to Ham Manor. The original Ham House dated from Elizabethan times but was taken down and replaced by a large house to a design by Sir Matthew Digby Wyatt, RIBA Gold medallist (1866). Wyatt had married the sister of Illtyd Nicholl whose family was associated with the Ham for over three centuries. Nicholl may well have stayed in the lodge rather than the main house when visiting Llantwit Major on his own.

Llantwit Major				
Llantwit Major - Hig	h Street - Court H	ouse		
Treasure	229			
Monument			OS Grid E	296803
Listed Building 🔽	11.01.54	13269	OS Grid N	168902
			Pol Stal westery street	Former 47.3m PW bcast, slate roof, stone
end stacks, central casements in rustic	pedimented gable cated arched eave	e with circular win s with stepped v	ndow. Two stor oussoirs. Cent	rey, five windows, wood

lateral fireplace with dressed stone bressumer and moulded beams to the double ceiling.

Llantwit Major						
Llantwit Major - High	Street - Great	House (Ty Ma	awr)			
Treasure	204					
Monument 🗌				OS Grid E	296693	
Listed Building 🔽	11.01.57	13	132	OS Grid N	169222	
			Pond 6020	53.86m 6425 BM 51.65m 50.3m Spy	Great House	

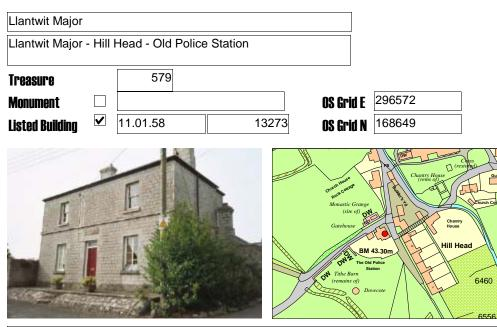
A superb late C16 or early C17 Tudor house which has been tastefully restored over a number of years. Limestone rubble. Slate roofs. Three-storey, end gables and two gables to front and rear elevations. Stone copings and square rubble stack to each gable. Windows are two, three and four light leaded casements with moulded stone mullions and dripmoulds. Two-storey wing to South with moulded four centred arch doorframe, dripmould, and similar windows.

Llantwit Major						
Llantwit Major	- Higł	n Street - Sunn	ybank - O	uthouse		
Treasure		2275				
Monument					OS Grid E	296726
Listed Building	✓	11.01.56		83398	OS Grid N	169090
				ogney Ast	Orchard House Brooklands Brooklands Brooklands Brooklands	Bryn Awel Penmaes The roud House
						a type now extremely

A part of a holding of a probably mid C19 squatter's type cottage of a type now extremely rare, in a relatively unaltered state and especially in a semi-urban context. It is not marked on the Tithe Map of 1840 but must date from very shortly afterwards.

Llantwit Major						
Llantwit Major - H Walls	High Street - Su	nnybank with A	Attached Gar	den		
Treasure	2274					
Monument				OS Grid E	296728	
Listed Building	✓ 11.01.55		83403	OS Grid N	169079	
			Lis Jones	a View Brooklands Brooklands Brooklands Brooklym	Bank Bryn Awel	Control of the second s

A probably mid C19 squatter's cottage of a type now extremely rare in a relatively unaltered state and especially in a semi-urban context. It is not marked on the Tithe Map of 1840 but must date from very shortly afterwards. The Lord of the Manor, the Marquess of Bute, attempted to clear away the squatters, particularly along the Cowbridge Road, but this one has survived.



Neat, mid-late C19 dwelling, which along with 'Hill Head', the Gatehouse and the dovecote represent building styles from different periods of the town's history. Two chimneystacks, four windows, square headed door opening. Slate hipped roof. Symmetrical façade. Llantwit Major received a policeman on the formation of the Glamorgan Constabulary, one of 39 responsible for maintaining law and order throughout the county. Originally the police station had only one storey but was subsequently enlarged to accommodate both family and felons. Its symmetrical façade and the stone used give it a feeling of strength. A former police station now a private dwelling. Contains original cells.

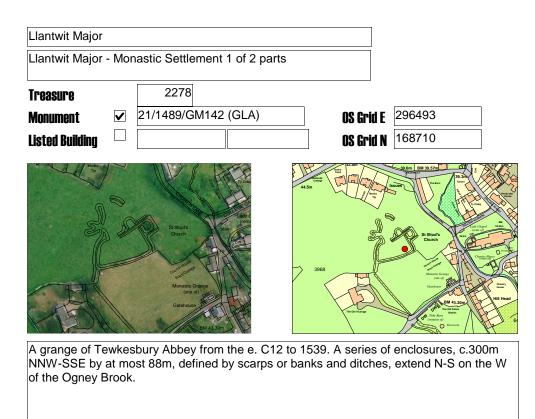
Llantwit Major			
Llantwit Major - H	ill Head - Terraced Housing		
Treasure	2477		
Monument		OS Grid E	296601
Listed Building		OS Grid N	168626
		Curron Honore Monastic Granse (site of) W Gatchouse W The Old Police Station (remains of) Dovecote	Charty Fords of the second sec
Early-mid C19 ter Chuch and town o	raced row of cottages, forme centre.	rly thatched, Of impor	tance in setting of

Llantwit Major]	
Llantwit Major - Meth Mount	odist Lane - Taberna	cle Chapel - Horse]	
Treasure	1204			
Monument		OS Gri	id E 2967	25
Listed Building \Box		OS Gr	id N 1685	74
		1 Head 6:460 6:556 Herbit House 6:651	The second secon	Den de la companya de

Stone horse mounting steps once used by worshippers at nearby chapel. One of several mounting blocks in the area (another can be found alongside Bethesda'r Fro Chapel). Such chapels attracted congregations from across the Vale so transport and the ability to mount horses easily were important considerations. In its early years the Chapel also relied on visiting preachers.

Llantwit Major					
Llantwit Major - Meth Chapel	nodist Lane - Tabern	acle Presbyteria	an		
Treasure	1203				
Monument 🗌	<u>_</u>		OS Grid E	296723	
Listed Building			OS Grid N	168586	
		ad 6460 6556	Norfolk House Brook Cott	age Bryn The Bityd Gables	

Built in 1822, a grey rendered building with three windows in the south wall and a doorway at the western end. The vestry replaced stables in 1903. The half-acre together with the 'meeting house or chapel and stable lately erected on part there of' was leased by one Elias Bassett to 11 trustees for 999 years for £45 and a peppercorn rent. The Chapel was enlarged and restored in 1903 with the stable disappearing at this time.




Llantwit Major			
Llantwit Major -	Monastic Settlement 2	of 2 parts	
Treasure	2279	,	
Monument	✓ 21/1489/GM142 (GLA) OS Gri	de 296571
Listed Building		OS Gri	d N 168540
	at most 88m, defined by	he e. C12 to 1539. A serie: / scarps or banks and ditch	

Llantwit Major						
Llantwit Major - Stat	ion Road - Fon	mon Cottag	е			
Treasure	2392					
Monument 🛛				OS Grid E	296808	
Listed Building \checkmark	11.01.63		13279	OS Grid N	168861	
Circa 1700 village h storey house with st alterations and wind	one walls and s	slate gable i	roof. Listed		gabled porch. Two	St Illi
Llantwit Major Llantwit Major - The	Square - Tele	phone Call-	Box			
Treasure	1461					
Monument 🗌				OS Grid E	296701	
Listed Building \checkmark	11.01.65		13453	OS Grid N	168755	
Design introduced b	y the GPO in 1	936 to the s	am 24m Cruss (restored)	Curriers Curriers CHURCH STREET	Convey Holes Convey Holes Bulance PH PH PH PH PH PH PH PH PH PH PH PH PH	
architect of London.	This example	may well ha	ave been in	stalled afte	er WWII.	



Stated to be of C17 origin and once the house of the local Justices of Peace, now a public house. Situated on the West side of the triangular space known as the Square this was originally a late sixteenth century end entry house with two units - a hall and inner room. The original lining up of doorway, hearth and mural stair still exists, though the building has been extended to the left. It is a two-storey building with an attic in the dormer gable and is built of white washed rubble, with a slate roof. Exactly when the house became an inn is not known but certainly by the early eighteenth century it was recognised as a tavern. There are stories of judges and courts associated with it. However, any courts held there would probably have been manorial or even Skimmington courts, which were mock trials of scolding wives (tried in their absence of course!)



Restored in 1921 from steps and base of earlier cross as the town's war memorial, after destruction in the Civil War. Traditional site of Llantwit Major's fairs and and markets. Forms centrepiece of the Square, the historic centre of the town, a pleasant enclosure formed by the surrounding historic buildings.

Llantwit Major						
Llantwit Major	- Turkey Stree	et - Corner Hou	se			
Treasure	21	11				
Monument				OS Grid E	296701	
Listed Building	✓ 11.01.67	7	13281	OS Grid N	169019	
One of two gut	aint cottages. N	white rendered		Annual and a second sec	Correction of the second secon	
One of two qua Formerly know		white rendered e Cottage'.	, three stacl	ks, interesting	porch over	d

Llantwit Major							
Llantwit Major Mounting Bloc		ey Street - Pear	Tree Cott	age with			
Treasure		2268					
Monument					OS Grid E	296726	
Listed Building	\checkmark	11.01.66		83399	OS Grid N	169017	
				A Jane	Rouge Rouge	A Contract Contract A Contrac	eense ense e e e
		g Corner House (dered, three stack					

Llantwit Major						
Llantwit Major - Turk	ey Street - Rawl	ley Court				
Treasure	212				296697	1
Monument	11.01.68	133		OS Grid E	290097 168997]
Listed Building 🔍	11.01.00	132	200	OS Grid N	100997]
Tradition that a population				Ford Primos	Participanti Revery Cortage Revery Cortage Cortage Revery Cortage Cort	
Tradition that a cour probably up to 1540 wooden frames to w	. Building constr	ucted of lime	stone rubb			
Llantwit Major						
Llantwit Major - Wes	ley Street - Forr	ner Weslyan	Chapel			
Treasure	234					
Monument Listed Building				OS Grid E OS Grid N	296742 168825]]
			Pembroke State	LB	Sunny on House on House Convey House Convey House	Pol 3 WESLEY ST Z- Cottage
Built in 1847, now K	ingdom Hall of J	ehovah's Wit	nesses			

Llantwit Major	
Llantwit Major - Wesley Street - Hodnant	
Treasure 232	
Monument 🗆	OS Grid E 296743
Listed Building	OS Grid N 168872

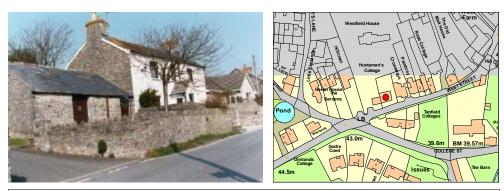


C19. Limestone, slate roof, interesting ironwork on the veranda. Originally built as a National School.

Llantwit Major			
Llantwit Major - Wes	st End Pond - Circular V	Valls and Steps	
Treasure	2256		
Monument 🗌		OS Grid E	296367
Listed Building 🔽	11.01.05	83387 OS Grid N	168841
		Cross Cross Rével Kével Peny Lotage	Automatical Automatica Automatical Automatical Automatica Automatica Automatic
A water supply of pr	obably ancient origin bu	it built in its present form	h in the C19. The walling

A water supply of probably ancient origin but built in its present form in the C19. The walling shows signs of having been built at more than one date, some in the late C20. The pond appears in circular form on the Tithe Map of 1840.

Llantwit Major				
Llantwit Major - West Stre	eet - Hill Cottage			
TreasureMonument□Listed Building✓	1.72		rid E 296538 rid N 168887	
	vith red tile cresting;	; cemented stack e	Alls with cement rendererin each end. Two storeys. It use.	g.
Llantwit Major				
Llantwit Major - West Stre	eet - Huntsmans Co	ttage		
Treasure	215			
Monument 🗌		OS G	rid E 296757	



OS Grid N 168854

Listed Building

Rendered. Tile roof, two gabled stacks, and five square-headed window openings. Two entries; gable and central.

Llantwit Major					
Llantwit Major	- Wes	st Street - Old For	rge		
Treasure Monument		221	132	OS Grid	
Listed Building		11.01.39	132	76 OS Grid	N 168868
				article Provide Pro	Weat Farm 45,7m 45
					t floor. Slate roof in sociation with the latter.
Llantwit Major					
Llantwit Major	- Wes	st Street - Old Ma	It House Cot	tage	
Treasure Monument Listed Building		220		OS Grid OS Grid	
An early C17 h		of the chimney b	and the second		Central chimney with
	stair a				ring into the malt house

Llantwit Major				
Llantwit Major - V	West Street - We	est Farm House		
Treasure	217			
Monument			OS Grid E	296543
Listed Building	✓ 11.01.69	132	87 OS Grid N	168903
				A Cattle Grid Car Park 1 45,7m
				s. Two-storey, five one architraves. Semi-

circular head to second window from L above door. Semi-circular head door openings, arched fanlight, and later gabled porch. Plain stone band at floor level. House and walls to garden are listed separately.

Llantwit Major							
· · ·							
Llantwit Major - (Detached) Gar		st Street - West F	Farm Hou	se - Walls t	to		
Treasure		2277					
Monument					OS Grid E	296574	
Listed Building	\checkmark	11.01.71		13291	OS Grid N	168892	
				And	Pymoc	And Stringe	
	featu					ed from the hous example (see als	

Llantwit Major				
Llantwit Major - We Wall	st Street - West Farm	House - Front (Garden	
Treasure Monument □ Listed Building	2276	83390		296551 68905
C18 and C19. Some been altered later.	e of the walling is pres		wear wear and the second secon	Cattle Grid Car Park 46.7m 46.0m 80 46.0m 50 50 50 50 50 50 50 50 50 50 50 50 50
Treasure	st Street - West House	3	00 0-14 F	296547
Monument				68947
	E E		Ness Hass	Paler Bairy 425m Feither Springeter

Once the home of the Wilkins family, notable farmers of the district c1760. Some later alterations to the house. White washed rendering, slate roofs, eaves and gables, three rendered stacks. Two-storey, four windows, sashes with glazing bars, exposed frames. Square head panelled door. Flat roofed wooden partice with dentilled cornice, later square bay to ground floor light hood. The building has recently become the "West House Hotel".

BM 46.00n

Llantwit Major					
Llantwit Major Attached Gard		sthill Street - Swir alls	nbridge Farm	with	
Treasure		222			
Monument				OS Grid E	296589
Listed Building	✓	11.01.73	1328	OS Grid N	168904
	gable	stacks, two sash		e attractive groun	Sales Contraction
Llantwit Major Llantwit Major	- Wes	sthill Street - The	Swine Bridge		
Treasure		1453			
Monument				OS Grid E	296581
Listed Building	\checkmark	11.01.74	1328	OS Grid N	168862
C18 to C19 T	he Sw	vine Bridge over t	qe	West Park Farm 46,7m 46,00m WESTHAL ST Swir Brid 90 39,57m ST 30 30 30 ST 30 30 57m	r segmental arch with
stone voussoir	rs and		stone rubble,	the parapet wall	on the North East side



Frampton windmill is a landmark; it is thought to be one of the few extant windmill towers both in this area and in large parts of the rest of Wales. Consists of shell of cylindrical tower. Square head door and window openings. Slate roof to attached mill house. C1820 built by Arthur Riddle of Cardiff. Three storeys. The last grinding at this mill was made about 1848. Much restored and converted to residential use.

Llantwit Major						
Llantwit Major	- Wine Stree	t - The Old Sc	hool Includir	ng Walling		
Treasure	2	233				
Monument				OS Grid E	296632	
Listed Building	✓ 11.01.7	79	13294	OS Grid N	168811	
			Provide	Swine Bridge	The out Selection Ver	Corrent Hou

The old rectory, former presbytery and Llanilltud Fawr County Junior School. Originally known as Knoll Place, the first prominent house in Llantwit Major, acquired by the School Board in 1872 and extended. However, it retains numerous original late medieval features including a gabled three storey stone porch with chamfered four centred arch opening and casements with moulded stone mullions. Other similar original windows.

Llantwit Major							
Llantwit Major	- Win	e Street - Ty'r	r Angel				
Treasure Monument Listed Building		231			OS Grid E OS Grid N	296702 168821	
				An Old Selection	Che CB The D	Active West	Recto Pol Sta
	which	n may have be	een used as a	school.	Later a post	the building was a office now a priva	
Llantwit Major							
Outlying - Bats	slays	Farmhouse					
Treasure Monument Listed Building		1460	1	3299	OS Grid E OS Grid N	300059 167828	
						Tool Urs dam	as a second

Late C16 to mid C17 house with later addition of a room in two storeys at South West end; rebuilt North East rear wing. Two storeys stone rubble walls. Slate gabled roof (thatch before early C20).



Medieval. It comprises a small-embanked square enclosure with a circular stone mound in the South West quarter. The mound is un-ditched and may represent a collapsed dovecote. The site lies on the boundary of Llantwit Major and Llanmaes parishes which suggests that the name is derived from Jasper Tudor, Earl of Bedford, who held the moiety of Llanmaes at the end of the C15. Now completely overgrown and no remains visible.

Llantwit Major					
Outlying - Beth	nesda	'r Fro Chapel			
Treasure		612	 		
Monument				OS Grid E	299199
Listed Building	\checkmark	11.01.44	13242	OS Grid N	169085



1807 noted non-conformist chapel, rubble, slate roof, eaves end gables. One stone end stack. Plain square head door in South West elevation, slated pentice hood on wooden supports. South East long elevation has three pointed arch windows with forked mullions, two light with lead panes. One of the greatest Welsh hymn writers of the C18, Thomas Williams, was minister at this chapel.

Llantwit Major							
Outlying - Beth Gates, Gatepos			Forecourt	and Gravey	ard		
Treasure Monument Listed Building		2269		83388	OS Grid E OS Grid N	299189 169087	
		A A	A		do 2000 All		
The Chapel dat earlier. The ma no building with	in cir						

Llantwit Major	
Outlying - Caermead - Morfa House Round Barr	row
Treasure 618	
Monument	OS Grid E 295959
Listed Building	OS Grid N 170086
Turnite O	Noris Farm
Bronze Age burial mound. No visible remains.	

Llantwit Major			
Outlying - Colhuw Be	each - Remains of Med	dieval Harbour	
Treasure Monument 🛛 Listed Building	604	OS Grid E OS Grid N	295669 167440
			Cem Cel·hur Hor Cel·hur Tor Tor Tor Tor Tor Tor Tor Tor Tor To
stone blocks to the E slabs on the East sic artificial and not a ge situated where the b protective curve aga	East of "Blackbuoys". In de to 0.5 sq. m. blocks eological feature. Its lo each level drops and t inst the prevailing Sou r, until further research	wit Major consists of the t consists of 208 blocks, r , running for approximate cation is sensible for a sn he incoming tide fills earl th West winds and waves n is done, no definite date	ranging from two metre ly 80m. The line is nall harbour, being y. It also forms a s and forms a calm
Llantwit Maior			

Outlying - Cwm Colhu	ugh - Pill Box (World War II)			
Treasure [Monument]	632	OS Grid E	299377	
Listed Building		OS Grid N	166531	
			Christian Camp nd Conference Centre	Swimming Batt
			Summerhouse Bay	\bigvee
Pill Box (World War I	I) - Overlooking Cwm Colhu	gh		

Llantwit Major				
Outlying - Dimlands	House Lodge			
Treasure Monument Listed Building	598 11.01.41	13296	OS Grid	
		ards	BM 63.15m	and Lodge
Rubble, square on p	olan, two storey wooat of arms. Victo	ith castellated	angle turrets,	y Matthew Digby Wyatt. parapets on corbels. e C19. 'Romantic Tudor'

Llantwit Major		
Outlying - Downs Farm		
Treasure 620		
Monument	OS Grid E	295068
Listed Building 🗹 11.01.75	13297 OS Grid N	170087
FF		Dense Bangele Dense Bangele Downs Downs

C18. Two storey, coarse rubble, slate roof, eaves end gables. Centre wing with modern windows. Nearby stands a fine example of a Welsh corbelled pigsty with crowning conical roof of stone, also a listed building (see 2192).

Llantwit Major					
Outlying - Downs Fa	arm - Circular Pig	sty to north			
Treasure	2192				_
Monument 🗌			OS Grid	E 29507	
Listed Building 🔽	11.01.76	13298	OS Grid	N 17011	
				Part of the second seco	screen Brogeler BS-Gen
Cylindrical stone pig cemented. Square-h North side. Probable	neaded entry on N	North-east side.	Partly covered	ed with plant growt	

Llantwit Major					
Outlying - Great Fram	pton Farm - Barn & Sta	ble Range			
Treasure	2273				
Monument		OS Grid E	297319		
Listed Building 🔽 🛽 1	1.01.53	83385 OS Grid N	170166		
		60.07	Sheep Wath		
In two builds, the barn probably mid to late C18, with the stable added in the early to mid C19. They have been little altered since building apart from the re-roofing in corrugated asbestos sheeting.					



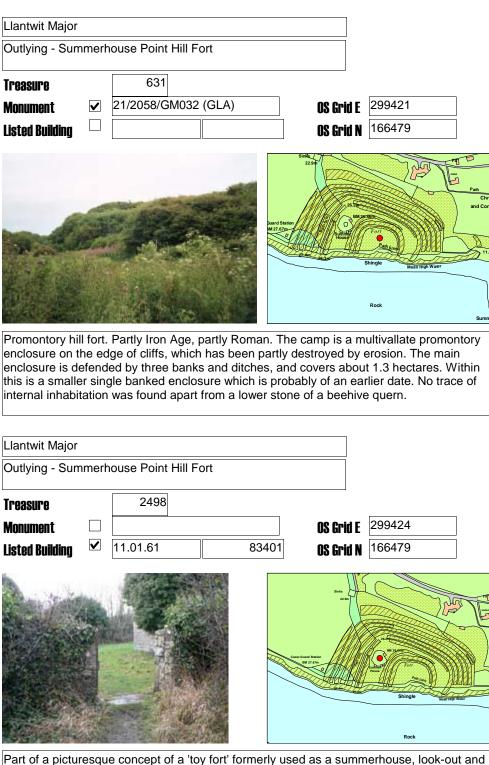
A C16 regional house, used as a service wing to a later rebuild, which itself was refenestrated in the late C18. Doorways and windows of the earlier periods survive along with beamed double ceilings. Severely damaged by fire. Site includes a group. Barn to the West, Victorian farm ranges to North and associated walled gardens to East. Ha ha to frontage.

Llantwit Major							
Outlying - Little	e Frampton						
Treasure		615				007000	
Monument					OS Grid E	297032	
Listed Building	✓ 11.01.	59	13	301	OS Grid N	170069	
Earmbourge op		Z original			Line François	de Frampion 0600	Frampton 170 Frampion
Farmhouse ea cladding, slate							tu -


Llantwit Major		
Outlying - Old Vicarage		
Treasure 582		
Monument 🗆	OS Grid E	296434
Listed Building	OS Grid N	168641
	3968	Stington of the second se

Typical Victorian vicarage, now a private dwelling. Stepped gable, two stacks, sash windows first floor, aluminium windows on the ground floor. Forms a group with stables at the rear. Built in 1880 for Rev. Edward Vaughn who was vicar of Llantwit Major for some 50 years. The stone used came reputedly from the old tithe barn.

Llantwit Major			
Outlying - St. Donate	Summerhouse		
Treasure	628		
Monument 🗌	<u> </u>	OS Grid E	294959
Listed Building \Box		OS Grid N	168298
		Catle Gra 46.3m	ST
An octagonal shaped later extended into a		ging to St. Donats Castl	e as a hunting lodge,



Part of a picturesque concept of a 'toy fort' formerly used as a summerhouse, look-out and picnic place on the top of the cliffs. It is built in the middle of the Iron Age cliff castle of Summerhouse Camp and dates probably from the period of 1780-1820. Built of local limestone rubble in the form of a octagonal curtain wall about 2m in height, with corner towers at least one of which on the north side seems to have been a privy.



picnic place on the top of the cliffs. It is built in the middle of the Iron Age cliff fort of Summerhouse Camp (See 631) and dates probably from the period of 1780-1820. Built of local limestone rubble in the form of an octagonal tower in the centre of the fort. Two storeys, and presumably with a viewing platform on the roof.