

Vale of Glamorgan County Treasures

Michaelston



Heritage Lottery Fund Suite 5A, Hodge House, Guildhall Place, Cardiff, CF10 1DY



Directorate of Economic and Environmental Regeneration, Docks Office, Barry Dock, Vale of Glamorgan, CF63 4RT



Conservation and Design Team, Docks Office, Barry Dock, Vale of Glamorgan, CF63 4RT



CADW
Welsh Assembly Government
Plas Carew
Unit 5/7 Cefn Coed
Parc Nantgarw
Cardiff
CF15 7QQ



Barry Community Enterprise Centre Skomer Road, Barry CF62 9DA

Civic Trust for Wales

Civic Trust for Wales 3rd Floor, Empire House, Mount Stuart Square Cardiff CF10 5FN



The Penarth Society 3 Clive Place, Penarth, CF64 1AU

Vale of Glamorgan County Treasures

Foreword

For many years now the recording and protection afforded to the historic environment has been bound within the provisions of a number legislative Acts of Parliament. Indeed, the Vale of Glamorgan has over 100 Scheduled Ancient Monuments, over 700 Listed Buildings and 38 Conservation Areas that are afforded statutory protection by legislation.

However, this system of statutory recognition, by its nature, only takes account of items of exceptional significance. Often there are locally important buildings that although acknowledged not to be of 'national' or 'exceptional' importance, are considered key examples of vernacular architecture or buildings, which have an important local history. It is these buildings which are often the main contributors to local distinctiveness, but which have to date, remained un-surveyed and afforded little recognition or protection.

The original County Treasures project was published by the then South Glamorgan County Council in the late 1970's. It was conceived as a locally adopted inventory of 'special features' in the former County area.

However, as a result of local government restructuring, the changes to local authority boundaries, as well as changes in responsibilities and funding mechanisms the survey was never completed, and as a consequence was not comprehensive in its coverage.

In the three decades that have passed since the original survey was attempted, the loss of a number of local buildings and landmarks, and the redevelopment of unprotected sites make the County Treasures project as relevant today as it was then. This publication is the culmination of the efforts of many individuals and groups who have been generously giving of their knowledge, time and commitment over a nearly ten year period, and without whom the County Treasures project would never have been possible. To all those involved, I extend my heart felt thanks in recognition of a job well done.

We should be proud, therefore, that this version of the County Treasures survey is complete, robust and comprehensive. It is in another respect even more valuable than its predecessor, in that this Inventory has not been compiled by the local authority, but by the communities of the Vale themselves.

Each of the 27 community areas within the Vale were surveyed by a volunteer workforce of local people, teachers, history society members, local Councillors and other interested individuals, who gave willingly and freely of their time to reveal and record the very many items that could conceivably be of architectural and historic interest; and which, further to detailed scrutiny, research and qualification, were considered worthy of inclusion. This inventory, therefore, more than any other provides an account of what is considered of local importance by local people.

The complete Treasures Inventory contains some 1200 entries. It contains a schedule giving the name of each treasure, its description, its current means of statutory protection (where relevant), a grid reference, map and photograph.

This 2007 Inventory should not however be seen as a 'final product', and although it indeed provides an excellent account and record at a fixed point in time, it also provides a framework for future additions and amendments, as more or new buildings become apparent, new information or change occurs.

It is hoped that the Vale of Glamorgan County Treasures Inventory will serve several purposes:

- It will stimulate local, and wider interest, and promote care and maintenance of identified treasures.
- It will act as a valuable educational resource, perhaps allowing local schoolchildren to research locally as well as nationally significant events and buildings.
- It will ensure that treasures are fully regarded in the planning process where they are threatened by development pressures.
- It will stimulate protectionist policies within forthcoming development plans and perhaps the recognition of further areas for statutory designation.

The Vale of Glamorgan Council, Cadw, The Civic Trust for Wales, The Penarth Society, and The Vale Council for Voluntary Services have supported this project.

Every attempt has been made to ensure that this document is as accurate as possible. The survey was undertaken between 2002 and 2007.

All content is © copyright of the Vale of Glamorgan Council and all rights are reserved.

All maps are © Crown copyright and all rights are reserved. Published by the Vale of Glamorgan Council under Licence No. 100023424 2007.

Rhagair

Ers llawer o flynyddoedd bellach, mae'r gwaith o gofnodi ac amddiffyn yr amgylchedd hanesyddol yn cael ei reoli o dan amodau nifer o ddeddfau seneddol. Mae dros 100 o Henebion Rhestredig, dros 700 o Adeiladau Rhestredig a 38 o Ardaloedd Cadwraeth ym Mro Morgannwg sy'n cael eu hamddiffyn o dan y gyfraith yn y modd yma.

Serch hynny, mae'n anochel bod system fel hon sydd wedi'i seilio ar gydnabyddiaeth statudol, yn rhoi ystyriaeth i eitemau o bwysigrwydd eithriadol yn unig. Mae hynny'n golygu bod llawer o adeiladau lleol sydd, er nad oes ganddynt unrhyw statws cenedlaethol nac eithriadol, yn dal yn nodedig am eu pensaernïaeth frodorol neu'n bwysig i hanes yr ardal. Yn amlach na pheidio, dyma'r union adeiladau sy'n rhoi cymeriad i ardal er na ddaeth neb i'w hadolygu erioed ac nad oes ganddynt fawr o statws na chynlluniau ar gyfer eu gwarchod.

Hen Gyngor Sir De Morgannwg oedd yn gyfrifol am brosiect gwreiddiol Trysorau'r Sir a gyhoeddwyd ar ddiwedd y 1970au. Bwriad y prosiect oedd llunio rhestr leol o'r holl nodweddion arbennig rhwng ffiniau'r hen sir.

Serch hynny, bu ad-drefnu llywodraeth leol, newid ffiniau awdurdodau lleol a newid cyfrifoldebau staff a threfniadau nawdd yn rhwystr i'r gwaith, ac am na chafodd yr arolwg ei gwblhau erioed, mae'r rhestr yn bell o fod yn gyflawn.

Yn ystod y tri degawd ers cynnal yr arolwg gwreiddiol, mae nifer o adeiladau a nodweddion lleol amlwg wedi diflannu, a safleoedd diamddiffyn wedi'u datblygu, sy'n golygu bod y prosiect yn fwy perthnasol heddiw nag erioed. Ffrwyth ymdrech nifer o unigolion a grwpiau ymroddgar a fu'n rhoi'n hael o'u hamser a'u gwybodaeth am bron i ddeng mlynedd, yw'r cyhoeddiad hwn. Heb eu cymorth, ni fuasai'n bosibl cynnal prosiect Trysorau'r Sir o gwbl, a hoffwn ddiolch o galon i bawb am ddod i ben â'r gwaith mor dda.

Mae pob rheswm i ni fod yn falch o'r fersiwn cyflawn, cadarn a chynhwysfawr hwn o'r arolwg ar Drysorau'r Sir. Mae'n fwy gwerthfawr fyth na'r un flaenorol hefyd am mai cymunedau'r Fro eu hunain a fu'n ei lunio'n hytrach na'r awdurdod lleol.

Cafodd pob un o'r 27 cymuned yn y Fro ei hadolygu gan dîm gwirfoddol o bobl leol, athrawon, aelodau cymdeithasau hanesyddol, Cynghorwyr lleol a rhai eraill â diddordeb yn y maes. Rhoesant yn hael o'u hamser heb dâl er mwyn dod o hyd i'r holl eitemau a allai fod o ddiddordeb pensaernïol neu hanesyddol, a'u cofnodi. Cafodd y rhai teilwng eu hychwanegu at y rhestr ar ôl llawer o waith ymchwil ac archwilio manwl. Dyma'r rhestr felly sy'n adlewyrchu orau'r eitemau sydd o bwys gan bobl yn eu hardaloedd eu hunain.

Mae 1200 o eitemau i gyd ar y rhestr drysorau gyflawn. Mae pob cofnod yn cynnwys enw'r eitem, disgrifiad ohoni, y ddarpariaeth sydd ar gael o dan y gyfraith ar gyfer ei gwarchod (pan fo hynny'n berthnasol), cyfeirnod grid, map a llun.

Serch hynny, ni ddylid ystyried rhestr 2007 yn rhestr gyflawn o bell ffordd. Er ei bod yn adroddiad ardderchog ar y sefyllfa ar adeg benodol, mae'n bwysig ei gweld hefyd fel fframwaith ar gyfer addasu'r rhestr wrth i'r sefyllfa newid neu i adeiladau neu wybodaeth newydd ddod i'r golwg.

Rydym yn gobeithio y bydd rhestr Trysorau Sir Bro Morgannwg yn:

- ennyn diddordeb y gymuned leol a'r gymuned ehangach yn y trysorau hyn ac yn annog pobl i ofalu amdanynt a'u cadw mewn cyflwr da.
- helpu'n sylweddol gydag addysg plant ysgol drwy roi cyfle iddynt ymchwilio i ddigwyddiadau ac adeiladau sydd o bwys lleol yn ogystal â chenedlaethol.
- sicrhau bod pob ystyriaeth yn cael ei rhoi i'r trysorau wrth gynllunio pan fo perygl i waith datblygu amharu arnynt.
- atgyfnerthu'r polisïau gwarchod yn y cynlluniau datblygu nesaf a helpu i sicrhau bod mwy o ardaloedd yn cael eu dynodi'n statudol.

Mae Cyngor Bro Morgannwg, Cadw, Ymddiriedolaeth Ddinesig Cymru, Cymdeithas Penarth a Chyngor Gwasanaethau Gwirfoddol y Fro i gyd wedi cefnogi'r prosiect hwn..

Gwnaethpwyd pob ymgais i sicrhau bod y ddogfen hon yn fanwl gywir.

Mae pob map yn cael ei ddiogelu gan hawlfraint y Goron (H) a chedwir pob hawl. Cyhoeddwyd y ddogfen gan Gyngor Bro Morgannwg o dan Rif Trwyddedu 100023424 2007.

List of Contributors

Steering Group Ray Caple (Chairman)

Audrey Poole

Graham Robertson

Richard Cole Nick Lloyd Gareth Kiddie

Community Volunteer Correspondent

Barry Alun Thomas

Gerald Gracey-Cox

Peta Goodwin
Paul Goodwin

Colwinston Robert Gwyn Thomas

Cowbridge Stan Lane

Dinas Powys Dr.Peter Elmes

Betti Digby

Robin Digby

Ewenny Cllr.Guy Shackell

Cllr.Lyn Ware

Llancarfan John Gunson

Llandough Cllr.Michael Edwards

Cllr.Brian Hill

Llandow Robert Gwyn Thomas

LlanfairHilary ThomasLlanganRay CapleLlanmaesNigel WilliamsLlantwit MajorVivian Kelly

Lyn Rees

Michaelston-le-Pit Joanne Powell
Penarth Dr.Sam Romaya

Audrey Poole
Bill Simpson
Diana Mead
Mike Evans

Pendoylan Dr.Edward Coles

Dr.Lisa Coles

Penllyn Ray Caple

Brian Gillard Cathie Brooks

Ann Jarvis

Peterston-super-Ely Dennis Nottage

Mike Ponting

Rhoose Barry Atkinson St.Athan Barry Atkinson

St.Brides Major Cllr.Pat Bevan Morgan

Cllr.Kathleen Mepham
Cllr.Peter Mepham

St.Donats John Morgan
St.Georges & St.Brides Maureen Glover
St.Nicholas Wendy Lowe

Suzanne Palmer

Sully Cllr.Raymond Cox

Cllr.Janice Bolland

Welsh St.Donats Liam Ginn

Vicky Pearce

Wenvoe Stephen Jones

Wick Cllr.Philip Thomas

Pauline Thomas

Other contributors Lindsay Cuddy

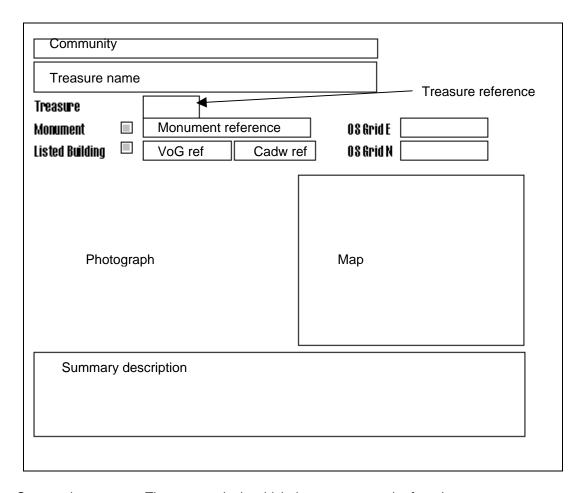
Sue Gell

Oliver Leonard Gareth Scott Bev Searle

Peter D J Thomas

Janet West Chris Williams

Explanation of entries



Community The community in which the treasure can be found

Treasure Name The name of the treasure. This is broken down to include the locality,

the street and the individual building where applicable.

Treasure Unique reference number for each treasure.

Reference

Monument Reference number given to scheduled monuments by Cadw.

Listed Building Reference numbers given to listed buildings by the Vale of Glamorgan

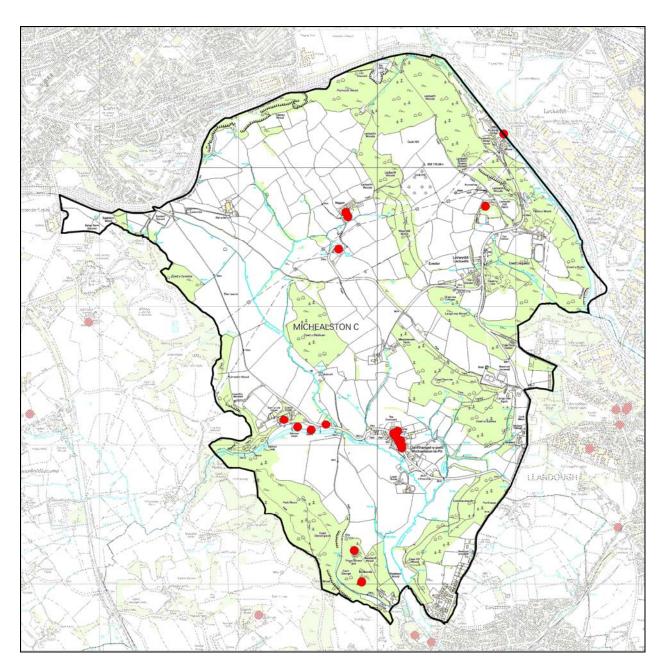
Council and Cadw.

OS Grid The eastings and northings of each treasure.

Photograph A photograph of each treasure.

Map A map of each treasure.

Summary A brief description of each treasure. Description



Michaelston



Michaelston

Michaelson-Le-Pit - Telephone Call-Box Beside Church
Cottages

Treasure 1143

OS Grid E 315155 **OS Grid N** 173025





K6 type square red kiosk of standard design by Giles Gilbert Scott, architect of London. Design introduced by GPO in 1936.

Michaelston

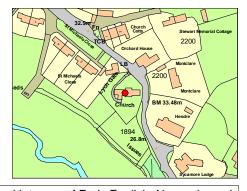
Michaelston-Le-Pit - Church of St. Michael & All Angels

Treasure 537

 Monument
 □
 OS Grid E
 315181

 Listed Building
 ✓
 12.02.01
 13612
 OS Grid N
 172979





Small church mainly C14 in Perpendicular style with traces of Early English. Nave, chancel, short transepts, central tower with saddleback roof. Restored in C19. The inner South doorframe is segmental, pointed with chamfered mouldings and appears to be original. Earliest documents of c 1200 record the area was held by the De Reigny family as a submanor of the lordship of Dinas Powys. Le Pit probably derives from the Le Peyts family, their predecessors as Norman lords under the De Sumeris family.

Michaelston					
Michaelston-L Lychgate	e-Pit	- Church of St. Mi	ichael & All Angels		
Treasure		1610			
Monument		1		OS Grid E	315182
Listed Building	✓	12.02.04	26488	OS Grid N	172972





Lychgate. Commemorates local soldiers killed in First World War. Dedicated in 1920.

Michaelston

Michaelston-Le-Pit - Home Farm

Treasure 1600

Monument OS Grid E 315147

Listed Building OS Grid N 173099

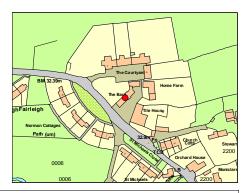




Original farmhouse of Home Farm built of rubble with brick quoins. Group value at centre of village.

Michaelston						
Michaelston-L	e-Pit -	Home Far	m Barı	n		
Treasure		1601				
Monument					OS Grid E	315118
Listed Building					OS Grid N	173085





Barn converted into a dwelling. Group value at centre of village.

Michaelston

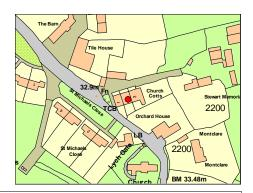
Michaelston-Le-Pit - Nos. 1-3 Church Cottages

 Treasure
 1144

 Monument
 □
 OS Grid E
 315168

 Listed Building
 ✓
 12.02.03
 13481
 OS Grid N
 173032



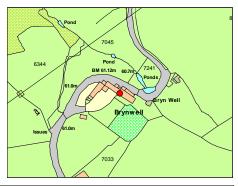


Almost symmetrical row of three, 2-storey, gabled cottages in a Tudor manner with metal-framed windows, diamond-paned glazing, bargeboards and diagonally set chimney stacks. Built of local stone with red brick dressings and slate roof. Built mid to late C19 and possibly associated with the Cwrt-yr-Ala estate. Listed as a well-preserved group of Tudor-style cottages set in the centre of the village.

Michaelston	
Michaelston-Le-Pit - Tile House	
Treasure 1606	
Monument \Box	OS Grid E 315131
Listed Building	OS Grid N 173062
Double fronted stone farmhouse dating back flagstone floors, inglenook fireplaces and bear	to the 13th century. Recently renovated with am ceilings. Group value at centre of village.
Michaelston Outlying - Bryn Robin	
Treasure 1604	
Monument	OS Grid E 314630
Listed Building	OS Grid N 173149
	Salmon Leap Weir Salmon Leap Weir
Thatched cottage, eyebrow windows, whitewa	ashed, rendered.

Michaelston						
Outlying - Bryi Buildings	nwell	Farm Includi	ng At	tached Agricultura	ıl	
Treasure		1145				
Monument					OS Grid E	314721
Listed Ruilding	✓	12.01.02		19575	NS Grid N	174413





Two-storey, 4 window house, rendered over local stone, slate roof, chimneys to ends, and centre. Probably medieval, a cusped lancet window (C14?) on the North wall suggests a possible first floor hall. Remodelled in C19 and extended by Bute Estate. The site appears to be an ancient one, and the house is next to earth banks whose outer bailey is partly incorporated in the courtyard to the north of the house, and is perhaps associated with Leckwith Manor. Listed as surviving substantial farmhouse with medieval origins on ancient site.

Michaelston

Outlying - Coed Clwyd Gwyn - Cwm George Camp

Treasure

536

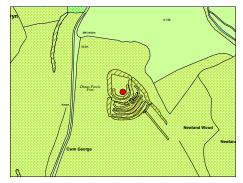
Monument

21/6062/GM018 (GLA)

OS Grid E 314834

Listed Building

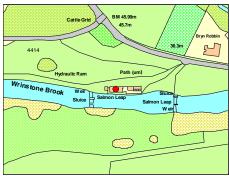





Reputedly an Iron Age occupation site with later earthwork and buildings. Site was defendable on all but the southern side by steep, natural slopes and cliffs. Excavated from 1954-9 by L.Alcock.

Michaelston							
Outlying - Cwr	t Yr A	la - The Old Dairy	/				
Treasure		2196					
Monument					OS Grid E	314530	
Listed Building	✓	12.02.06		26490	OS Grid N	173120	
				7		/00	





Small building in Gothick style standing on the pond edge. Of lime-plastered stone, limewashed formerly in ochre colours now in white. Probably early C19. Altered and extended.







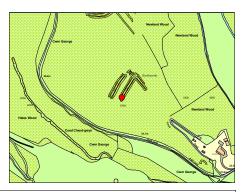
A country house in restrained Neo-Georgian style set in parkland landscape, designed by Sir Percy Thomas for Sir Herbert Merrett and built in 1939. Features within the grounds include a string of ponds linked by weirs, some with fish ladders.

Michaelston			
Outlying - Cwrt-yr-A	la Park		
Treasure Monument Listed Building	2457	OS Grid E OS Grid N	314331 173153
as one sinuous pie	ole for the fine landscaping ce of water. It also has a fregister of Landscapes, Pa	ormal C20 garden with	terraces and a canal.
Michaelston	with Bridge [partly in Card		
Monument 🗸	21/0679/GM014 (GLA)	OS Grid E	315910
Listed Building	12.01.01	26487 OS Grid N	175250

Medieval in origin the bridge is constructed of local stone, coursed rubble with three arches and buttressed. Closed to traffic in 1936.

Michaelston						
Outlying - Tyn Course	у Со	ed Earthwo	rk, Nor	th of Dinas Po	wys Golf	
Treasure		539				
Monument	✓	21/2171/0	M024	(GLA)	OS Grid	E 314892
Listed Building					OS Grid	172018





Medieval earthwork/castle C11-C13. These bivallate earthworks have been trenched but their precise date and purpose remains uncertain.

Michaelston
Outlying - Woodlands Community Care Centre

Treasure 1607

Monument OS Grid E 315779

Listed Building OS Grid N 174723





Early Victorian, Regency style building set within 5 acres of parkland. Opened as a nursing home in 1996 accommodating 48 residents. The original building has been extended to allow expansion for its current use.