


Vale of Glamorgan



Heritage Treftadaeth LOTTERY FUNDED ARIENNIR GAN Y LOTERI

VALE of GLAMORGAN







CADW



Civic Trust for Wales



Heritage Lottery Fund Suite 5A, Hodge House, Guildhall Place, Cardiff, CF10 1DY

Directorate of Economic and Environmental Regeneration, Docks Office, Barry Dock, Vale of Glamorgan, CF63 4RT

Conservation and Design Team, Docks Office, Barry Dock, Vale of Glamorgan, CF63 4RT

CADW Welsh Assembly Government Plas Carew Unit 5/7 Cefn Coed Parc Nantgarw Cardiff CF15 7QQ

Barry Community Enterprise Centre Skomer Road, Barry CF62 9DA

Civic Trust for Wales 3rd Floor, Empire House, Mount Stuart Square Cardiff CF10 5FN

The Penarth Society 3 Clive Place, Penarth, CF64 1AU

Vale of Glamorgan County Treasures

Foreword

For many years now the recording and protection afforded to the historic environment has been bound within the provisions of a number legislative Acts of Parliament. Indeed, the Vale of Glamorgan has over 100 Scheduled Ancient Monuments, over 700 Listed Buildings and 38 Conservation Areas that are afforded statutory protection by legislation.

However, this system of statutory recognition, by its nature, only takes account of items of exceptional significance. Often there are locally important buildings that although acknowledged not to be of 'national' or 'exceptional' importance, are considered key examples of vernacular architecture or buildings, which have an important local history. It is these buildings which are often the main contributors to local distinctiveness, but which have to date, remained un-surveyed and afforded little recognition or protection.

The original County Treasures project was published by the then South Glamorgan County Council in the late 1970's. It was conceived as a locally adopted inventory of 'special features' in the former County area.

However, as a result of local government restructuring, the changes to local authority boundaries, as well as changes in responsibilities and funding mechanisms the survey was never completed, and as a consequence was not comprehensive in its coverage.

In the three decades that have passed since the original survey was attempted, the loss of a number of local buildings and landmarks, and the redevelopment of unprotected sites make the County Treasures project as relevant today as it was then. This publication is the culmination of the efforts of many individuals and groups who have been generously giving of their knowledge, time and commitment over a nearly ten year period, and without whom the County Treasures project would never have been possible. To all those involved, I extend my heart felt thanks in recognition of a job well done.

We should be proud, therefore, that this version of the County Treasures survey is complete, robust and comprehensive. It is in another respect even more valuable than its predecessor, in that this Inventory has not been compiled by the local authority, but by the communities of the Vale themselves.

Each of the 27 community areas within the Vale were surveyed by a volunteer workforce of local people, teachers, history society members, local Councillors and other interested individuals, who gave willingly and freely of their time to reveal and record the very many items that could conceivably be of architectural and historic interest; and which, further to detailed scrutiny, research and qualification, were considered worthy of inclusion. This inventory, therefore, more than any other provides an account of what is considered of local importance by local people.

The complete Treasures Inventory contains some 1200 entries. It contains a schedule giving the name of each treasure, its description, its current means of statutory protection (where relevant), a grid reference, map and photograph.

This 2007 Inventory should not however be seen as a 'final product', and although it indeed provides an excellent account and record at a fixed point in time, it also provides a framework for future additions and amendments, as more or new buildings become apparent, new information or change occurs.

It is hoped that the Vale of Glamorgan County Treasures Inventory will serve several purposes:

- It will stimulate local, and wider interest, and promote care and maintenance of identified treasures.
- It will act as a valuable educational resource, perhaps allowing local schoolchildren to research locally as well as nationally significant events and buildings.
- It will ensure that treasures are fully regarded in the planning process where they are threatened by development pressures.
- It will stimulate protectionist policies within forthcoming development plans and perhaps the recognition of further areas for statutory designation.

The Vale of Glamorgan Council, Cadw, The Civic Trust for Wales, The Penarth Society, and The Vale Council for Voluntary Services have supported this project.

Every attempt has been made to ensure that this document is as accurate as possible. The survey was undertaken between 2002 and 2007.

All content is © copyright of the Vale of Glamorgan Council and all rights are reserved.

All maps are © Crown copyright and all rights are reserved. Published by the Vale of Glamorgan Council under Licence No. 100023424 2007.

Rhagair

Ers llawer o flynyddoedd bellach, mae'r gwaith o gofnodi ac amddiffyn yr amgylchedd hanesyddol yn cael ei reoli o dan amodau nifer o ddeddfau seneddol. Mae dros 100 o Henebion Rhestredig, dros 700 o Adeiladau Rhestredig a 38 o Ardaloedd Cadwraeth ym Mro Morgannwg sy'n cael eu hamddiffyn o dan y gyfraith yn y modd yma.

Serch hynny, mae'n anochel bod system fel hon sydd wedi'i seilio ar gydnabyddiaeth statudol, yn rhoi ystyriaeth i eitemau o bwysigrwydd eithriadol yn unig. Mae hynny'n golygu bod llawer o adeiladau lleol sydd, er nad oes ganddynt unrhyw statws cenedlaethol nac eithriadol, yn dal yn nodedig am eu pensaernïaeth frodorol neu'n bwysig i hanes yr ardal. Yn amlach na pheidio, dyma'r union adeiladau sy'n rhoi cymeriad i ardal er na ddaeth neb i'w hadolygu erioed ac nad oes ganddynt fawr o statws na chynlluniau ar gyfer eu gwarchod.

Hen Gyngor Sir De Morgannwg oedd yn gyfrifol am brosiect gwreiddiol Trysorau'r Sir a gyhoeddwyd ar ddiwedd y 1970au. Bwriad y prosiect oedd llunio rhestr leol o'r holl nodweddion arbennig rhwng ffiniau'r hen sir.

Serch hynny, bu ad-drefnu llywodraeth leol, newid ffiniau awdurdodau lleol a newid cyfrifoldebau staff a threfniadau nawdd yn rhwystr i'r gwaith, ac am na chafodd yr arolwg ei gwblhau erioed, mae'r rhestr yn bell o fod yn gyflawn.

Yn ystod y tri degawd ers cynnal yr arolwg gwreiddiol, mae nifer o adeiladau a nodweddion lleol amlwg wedi diflannu, a safleoedd diamddiffyn wedi'u datblygu, sy'n golygu bod y prosiect yn fwy perthnasol heddiw nag erioed. Ffrwyth ymdrech nifer o unigolion a grwpiau ymroddgar a fu'n rhoi'n hael o'u hamser a'u gwybodaeth am bron i ddeng mlynedd, yw'r cyhoeddiad hwn. Heb eu cymorth, ni fuasai'n bosibl cynnal prosiect Trysorau'r Sir o gwbl, a hoffwn ddiolch o galon i bawb am ddod i ben â'r gwaith mor dda.

Mae pob rheswm i ni fod yn falch o'r fersiwn cyflawn, cadarn a chynhwysfawr hwn o'r arolwg ar Drysorau'r Sir. Mae'n fwy gwerthfawr fyth na'r un flaenorol hefyd am mai cymunedau'r Fro eu hunain a fu'n ei lunio'n hytrach na'r awdurdod lleol.

Cafodd pob un o'r 27 cymuned yn y Fro ei hadolygu gan dîm gwirfoddol o bobl leol, athrawon, aelodau cymdeithasau hanesyddol, Cynghorwyr lleol a rhai eraill â diddordeb yn y maes. Rhoesant yn hael o'u hamser heb dâl er mwyn dod o hyd i'r holl eitemau a allai fod o ddiddordeb pensaernïol neu hanesyddol, a'u cofnodi. Cafodd y rhai teilwng eu hychwanegu at y rhestr ar ôl llawer o waith ymchwil ac archwilio manwl. Dyma'r rhestr felly sy'n adlewyrchu orau'r eitemau sydd o bwys gan bobl yn eu hardaloedd eu hunain.

Mae 1200 o eitemau i gyd ar y rhestr drysorau gyflawn. Mae pob cofnod yn cynnwys enw'r eitem, disgrifiad ohoni, y ddarpariaeth sydd ar gael o dan y gyfraith ar gyfer ei gwarchod (pan fo hynny'n berthnasol), cyfeirnod grid, map a llun.

Serch hynny, ni ddylid ystyried rhestr 2007 yn rhestr gyflawn o bell ffordd. Er ei bod yn adroddiad ardderchog ar y sefyllfa ar adeg benodol, mae'n bwysig ei gweld hefyd fel fframwaith ar gyfer addasu'r rhestr wrth i'r sefyllfa newid neu i adeiladau neu wybodaeth newydd ddod i'r golwg.

Rydym yn gobeithio y bydd rhestr Trysorau Sir Bro Morgannwg yn:

- ennyn diddordeb y gymuned leol a'r gymuned ehangach yn y trysorau hyn ac yn annog pobl i ofalu amdanynt a'u cadw mewn cyflwr da.
- helpu'n sylweddol gydag addysg plant ysgol drwy roi cyfle iddynt ymchwilio i ddigwyddiadau ac adeiladau sydd o bwys lleol yn ogystal â chenedlaethol.
- sicrhau bod pob ystyriaeth yn cael ei rhoi i'r trysorau wrth gynllunio pan fo perygl i waith datblygu amharu arnynt.
- atgyfnerthu'r polisïau gwarchod yn y cynlluniau datblygu nesaf a helpu i sicrhau bod mwy o ardaloedd yn cael eu dynodi'n statudol.

Mae Cyngor Bro Morgannwg, Cadw, Ymddiriedolaeth Ddinesig Cymru, Cymdeithas Penarth a Chyngor Gwasanaethau Gwirfoddol y Fro i gyd wedi cefnogi'r prosiect hwn..

Gwnaethpwyd pob ymgais i sicrhau bod y ddogfen hon yn fanwl gywir.

Mae pob map yn cael ei ddiogelu gan hawlfraint y Goron (H) a chedwir pob hawl. Cyhoeddwyd y ddogfen gan Gyngor Bro Morgannwg o dan Rif Trwyddedu 100023424 2007.

List of Contributors

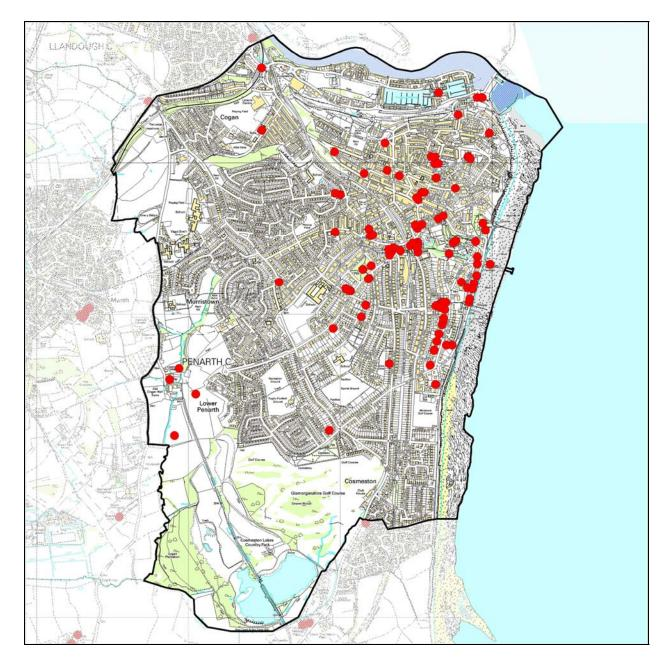
Steering Group	Ray Caple (Chairman) Audrey Poole Graham Robertson Richard Cole Nick Lloyd Gareth Kiddie
Community	Volunteer Correspondent
Barry	Alun Thomas
	Gerald Gracey-Cox
	Peta Goodwin
	Paul Goodwin
Colwinston	Robert Gwyn Thomas
Cowbridge	Stan Lane
Dinas Powys	Dr.Peter Elmes
	Betti Digby
	Robin Digby
Ewenny	Cllr.Guy Shackell
	Cllr.Lyn Ware
Llancarfan	John Gunson
Llandough	Cllr.Michael Edwards
	Cllr.Brian Hill
Llandow	Robert Gwyn Thomas
Llanfair	Hilary Thomas
Llangan	Ray Caple
Llanmaes	Nigel Williams
Llantwit Major	Vivian Kelly
	Lyn Rees
Michaelston-le-Pit	Joanne Powell
Penarth	Dr.Sam Romaya
	Audrey Poole
	Bill Simpson
	Diana Mead
	Mike Evans
Pendoylan	Dr.Edward Coles
	Dr.Lisa Coles

Penllyn	Ray Caple
	Brian Gillard
	Cathie Brooks
	Ann Jarvis
Peterston-super-Ely	Dennis Nottage
	Mike Ponting
Rhoose	Barry Atkinson
St.Athan	Barry Atkinson
St.Brides Major	Cllr.Pat Bevan Morgan
	Cllr.Kathleen Mepham
	Cllr.Peter Mepham
St.Donats	John Morgan
St.Georges & St.Brides	Maureen Glover
St.Nicholas	Wendy Lowe
	Suzanne Palmer
Sully	Cllr.Raymond Cox
	Cllr.Janice Bolland
Welsh St.Donats	Liam Ginn
	Vicky Pearce
Wenvoe	Stephen Jones
Wick	Cllr.Philip Thomas
	Pauline Thomas
Other contributors	Lindsay Cuddy
	Sue Gell
	Oliver Leonard
	Gareth Scott
	Bev Searle
	Peter D J Thomas
	Janet West
	Chris Williams

Explanation of entries


Community	
Treasure name	Treasure reference
Treasure Monument Monument Monument reference Listed Building VoG ref Cadwing	OS Grid E
Photograph	Мар
Summary description	

Community	The community in which the treasure can be found
Treasure Name	The name of the treasure. This is broken down to include the locality,
	the street and the individual building where applicable.
Treasure	Unique reference number for each treasure.
Reference	
Monument	Reference number given to scheduled monuments by Cadw.
Listed Building	Reference numbers given to listed buildings by the Vale of Glamorgan
	Council and Cadw.
OS Grid	The eastings and northings of each treasure.
Photograph	A photograph of each treasure.
Мар	A map of each treasure.
Summary Description	A brief description of each treasure.



Penarth





by cast-iron Italianate quattrocento style Corinthian columns on fluted plinths; pierced castiron angle bracing.

 Penarth

 Cogan - Pill Street - Cogan School

 Treasure
 568

 Monument
 OS Grid E
 317482

 Lietod Ruiding
 OS Crid N
 172215

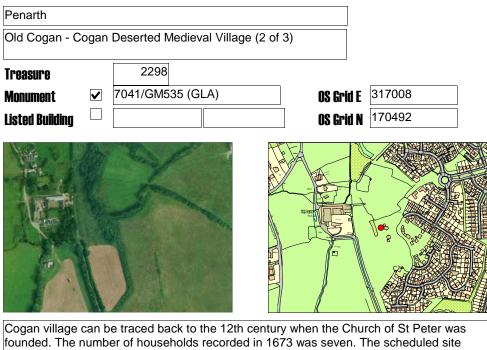


The original school, now the north wing with its headteacher's house (now the caretaker's house) was opened in 1884. The new school, now the south wing, was opened in 1905 built of local lias limestone with local yellow brick dressings, all to the design of Harry Snell.

Penarth			
Lavernock Road - Fo	ormer Cement Works (Ha	rvester)	
Treasure	883		
Monument 🗌		OS Grid E	317170
Listed Building		OS Grid N	168268
The former cement w	works offices built 1890, n	now a part of a restaura	ant chain.

Penarth			
Old Cogan - Cogan	Deserted Medieval Villag	je (1 of 3)	
Treasure	2297		
Monument 🗸	7041/GM535 (GLA)	OS Grid E	316935
Listed Building		OS Grid N	170640
Cogan village can b	e traced back to the 12th	century when the Chu	rch of St Poter was

Cogan village can be traced back to the 12th century when the Church of St Peter was founded. The number of households recorded in 1673 was seven. The scheduled site consist of earthwork platforms built to support dwellings, set within crofts or gardens which line both sides of a sunken track. The remains of at least three hut platforms can be distinguished along with other features including a possible well or village pond. To the South of the village was the mill, visible as a pond with a platform beside it at the end of a long water leat.



founded. The number of households recorded in 1673 was seven. The scheduled site consist of earthwork platforms built to support dwellings, set within crofts or gardens which line both sides of a sunken track. The remains of at least three hut platforms can be distinguished along with other features including a possible well or village pond. To the South of the village was the mill, visible as a pond with a platform beside it at the end of a long water leat.

Penarth			
Old Cogan - Cogan	Deserted Medieval Villag	e (3 of 3)	
Treasure	2299		
Monument 🔽	7041/GM535 (GLA)	OS Grid E	316896
Listed Building \Box		OS Grid N	170212

Cogan village can be traced back to the 12th century when the Church of St Peter was founded. The number of households recorded in 1673 was seven. The scheduled site consist of earthwork platforms built to support dwellings, set within crofts or gardens which line both sides of a sunken track. The remains of at least three hut platforms can be distinguished along with other features including a possible well or village pond. To the South of the village was the mill, visible as a pond with a platform beside it at the end of a long water leat.

Penarth						
Old Cogan - S	t. Peters Chu	urch				
Treasure Monument Listed Building	□ ✓ 13.28.	00	13370	OS Grid I OS Grid I		
				25.6m 25.6m 88 Did Cogan Hall Farm Ponds	Gerear Course	
		lest in the Pena nan or Saxon tir		s first mentio	ned in 1185 but	: the

Penarth			
Penarth - Albert R	d - Pillar Box Outside Forr	mer Post Office	
Treasure	2283		
Monument		OS Grid E	318555
Listed Building 🔽	13.02.00	13336 OS Grid N	171870
Pillar Box which c	ontributes to the overall ch	aracter of the Penarth C	Conservation Area and
	ontributes to the overall chapter of the use of cast iron		onservation Area and

Penarth				
Penarth - Albert Roa Box	ad - Albert Road (Gardens - Telepl	none Call-	
Treasure	2285			
Monument 🗌			OS Grid E	318645
Listed Building \checkmark	13.04.00	13339	OS Grid N	171996
			Aber Comp American Aber Comp Aber Comp	A Dam Belle Vier TERACE
E II R, K6-type squa Gilbert Scott, archite manufactured by Ca Penarth	ect of London. De	sign introduced		ndard design of Giles 6; this example
Penarth - Albert Roa	ad - Albert Road M	Methodist Churc	h	
Treasure	907			
Monument 🗌			OS Grid E	318632
Listed Building			OS Grid N	171901
Opened on May 29t		any. The church	Was built to ro	And the Waslavan
Church in Arcot Stre bought by the Anglia	et, built 1863/4 a	nd burned to a s	shell in March 1	905. The shell was

Penarth			
Penarth - Albert Roa	d - Bellevue		
Treasure	906		
Monument 🗌		OS Grid E	318619
Listed Building \Box		OS Grid N	171995
	rmer of offices of Penarth . Chateau styled twin turre	Urban District Counc	il. Designed in 1890 by

Penarth					
Penarth - Albert Roa	ad - Number 41 (Former	Post Office)			
Treasure	905				
Monument 🗌		(IS Grid E	318537	
Listed Building \checkmark	13.01.00	13335	IS Grid N	171805	
			Depa Ligg ov or Bank		

Dated 1936; designed by A R Myers. Art Deco style with characteristic horizontal strip glazing, fluted ornament and wrap-round effect of the rounded corner; the building shows probable influence of transport related buildings in the London area. At the time of completion it is likely to have been at the forefront of Post Office design. Single-storey extension (stylistically in-keeping) 1990.

Penarth		
Penarth - Albert Road - School		
Treasure 908		
Monument 🗆	OS Grid E	318598
Listed Building 🗹 13.03.00	13337 OS Grid N	172041

Built in 1876 in Tudor-Gothic style; greatly enlarged in early C20 with some classical detail. The front blocks are arranged as a U-shaped group with boys and girls Halls and classrooms separated by the central School House, set back behind front garden. Rubble construction, snecked to earlier work and coursed to enlargements; freestone dressings to windows and quoins.

Penarth		
Penarth - Albert Road - School House		
Treasure 2284		
Monument 🗆	OS Grid E	318622
Listed Building 🔽 13.03.01	13338 OS Grid N	172038
	Billion Contraction	And the second s

The school was first built in 1876 and greatly enlarged in early C20 with some classical detail. The front blocks are arranged as a U-shaped group with boys and girls Halls and classrooms separated by the central School House, set back behind front garden. Rubble construction, snecked to earlier work and coursed to enlargements; freestone dressings to windows and quoins. Tiled roofs, overhanging eaves and brick chimney stacks; square-pane glazing.

Penarth			
Penarth - Alexandra	Park		
Treasure	926		
Monument 🗌		OS Grid E	318698
Listed Building \Box		OS Grid N	171570
Well preserved Edw	ardian public park in an a	attractive location overl	ooking the Bristol
Penarth Penarth - Alexandra	Park - Alexandra Lodge		
Treasure	548		
Monument Listed Building		OS Grid E OS Grid N	318891 171478
Alexandra Lodge bu	ilt between 1904-1910, fi	rst occupants James R	Rees, head gardener.

Penarth			7
Penarth - Alexandra	Park - Cenotaph		
Treasure Monument	928	OS GI	lid E 318743
Listed Building \checkmark	13.05.00	13340 os g i	rid N 171468
Designed by Sir W of 1924. White granite	Goscombe John RA, an stepped obelisk set on	d unveiled on Armis shallow mound with	tice Day, 11 November, inset steps.
Penarth			7
Penarth - Alexandra	Park - Dingle Bridge		
Treasure Monument Listed Building	930	OS Gi OS Gi	
		Pavilion	

This pretty little reinforced concrete bridge shows continental influence in the design of the supporting arch and generally the economic use of the material from which it is constructed. A little gem but in need of sensitive refurbishment without delay.

Penarth					
Penarth - Archer Ro	ad - Number 20)			
Treasure	871				
Monument 🗌			OS Grid E	318035	
Listed Building 🔽	13.06.00	13341	OS Grid N	171167	
		ary			

Two storeys plus ample attics. Red brick ground floors with some bathstone dressings (painted), upper floors half-timbered with red fish-scale tile hanging; slate roofs. Central chimney in red brick. Centre of composition has two boldly projecting semi-octagonal bays with splayed hipped roofs at attic level; horned sash windows (small-pane in upper sashes); fish-scale tiling to front and sides.

Penarth			
Penarth - Archer Road -	Number 22		
Treasure	2280		
Monument	<u>J</u>	OS Grid	E 318041
Listed Building 🔽 13.0	06.01	13342 OS Grid	N 171165

Two storeys plus ample attics. Red brick ground floors with some bathstone dressings (painted), upper floors half-timbered with red fish-scale tile hanging; slate roofs. Central chimney in red brick. Centre of composition has two boldly projecting semi-octagonal bays with splayed hipped roofs at attic level; horned sash windows (small-pane in upper sashes); fish-scale tiling to front and sides.

Penarth	
Penarth - Archer Road - Number 24	
Treasure 872	
Monument 🗆	OS Grid E 318055
Listed Building 🗹 13.07.00	13343 OS Grid N 171155
	nd floors with some bathstone dressings

Two storeys plus ample attics. Red brick ground floors with some bathstone dressings (painted), upper floors rendered with some pargeting; half-timbering to Victoria Road; red fish-scale tile hanging; main roofs in artificial slate; tall red brick chimney stacks; red tiled roofs above ground floor projections.

Penarth		
Penarth - Archer Road - Numbers 23 and 25		
Treasure 873		
Monument 🗆	OS Grid E	318167
Listed Building	OS Grid N	171059
Two lovely examples of houses designed by Penarth a Cefn Bryn, 13 Clinton Road. Built in C19. First occupat T.S.Tregelles (23).		

Penarth			
	et - Former St. Joseph's C	burch and School	
Treasure	912		
Monument		OS Grid E	318294
Listed Building \Box		OS Grid N	172129
-			
	d school is built of local co		
	d belltower. There are sor sed as an additional emb		
Penarth			
Penarth - Beach Roa	ad - The Kymin		
Treasure Monument 🛛 Listed Building	549	OS Grid E OS Grid N	318939 171602
The original Kymin H	louse was built 1790's on	the site of a previous	farmhouse. C17 farm

The original Kymin House was built 1790's on the site of a previous farmhouse. C17 farm owned by Gwenllian Evans, the farm could well have been called Worbeys Fote in the C13. The present Victorian house stands in a dingle formed by glacial movement and has an active stream.

Penarth					
Penarth - Castle Ave	enue - Cwrt-y-Vil Gr	ange (and Late	r Wall)		
Treasure	896				
Monument			OS Grid E	317926	
Listed Building 🔽	13.09.00	13346	OS Grid N	170234	
					25.6m
Remains consist of which have been ins	serted C20 garages	and outhouses	(replacing C	gned rougnly E-vv 19 stables).	, into
Donorth					

Penarth			
Penarth - Church A Box at Corner	venue and Clive Place - 1	Felephone Call-	
Treasure	2287		
Monument		OS Grid E	318757
Listed Building 🛛 🔽	13.11.00	13348 OS Grid N	171831
Gilbert Scott, archit	are, red kiosk of cast-iron ect of London. Design inti arron and Company, Stirli	roduced by GPO in 193	

Penarth				
Penarth - Cliff Parac	le - 'Sea Roads'			
Treasure	2390			
Monument 🗌			OS Grid E	318626
Listed Building 🔽	13.40.00	87494	OS Grid N	170535
			Carly Pur Per	
Designed by the arc Strong modernist idi window detail throug Penarth	om constructed in			bbs esq. in 1939. work piers and metal
Penarth - Clinton Ro	ad - Number 13 -	Cefn Bryn		
Treasure	882			
Monument 🗌			OS Grid E	318138
Listed Building \Box			OS Grid N	170982
Coates Carter house The street directory				ouse in Clinton Road. ns, a solicitor.

OS Grid E	317964
OS Grid N	171541
	t shows a symmetrical
	OS Grid N

Built of red brick with bathstone string courses, copings and finials, it shows a symmetrical face to Cornerswell Road and features a series of cross gables. The central gable is emphasised by the incorporation of the circular panel in stone supporting a cross and vertical stone motif, terminating in the finial.

Penarth Penarth - Esplanade - Edwardian Terrace and Seacot Treasure 544 Monument OS	Grid E 318898
Treasure 544	Grid E 318898
	Grid E 318898
Monument OS	Grid E 318898
Listed Building 🔲 OS 🛛	Grid N 171254
	ANTITAL CONTRACTOR OF CONTRACTOR

Splendid Edwardian terrace, built 1904, designed and built by Frederick Speed, who came from Shepton Mallet, arriving in Penarth during 1886. He was brought to Penarth by his uncle J. Kyle Collet, Beach Road number 5, millionaire and philanthropist (Collet paid for the children's paddling pool, now gone, on the foreshore). Speed also built the Lansdowne complex and during the 1920's his uncle, Mr Collet, at his own expense, founded, organised and ran as president The Children's League of Peace and Goodwill at number 2, Plymouth Road, part of the Lansdowne complex.

Penarth			
Penarth - Esplanad	le - Former Public Baths E	Building	
Treasure Menument	546		F 318901
Monument		OS Grid	
Listed Building 🔽	13.15.00	13352 OS Grid	171379
Jacobean style with	n its main frontage in two	parts: on left, towered	entrance block fronting

Jacobean style with its main frontage in two parts: on left, towered entrance block fronting the (former) small pool; on right, basilican facade to the (former) large pool. Blue lias facings. Dressings of Bath stone and yellow brick, red sandstone string courses, artificial slate roofs. Octagonal tower with diminishing stages, ogee (leaded) dome, swagged frieze. Strap work panels over first floor. Heavy angle volutes flank 'Public Baths' tablet. Converted to residential use.

Penarth				
Penarth - Esplanade - Italia	an Gardens			
Treasure 2	466			
Monument 🗌		OS Grid E	318880	
Listed Building		OS Grid N	171202	
				and the second se
Despite modern additions a	a well preserved E	dwardian-style public u	rban garden in a	a fine

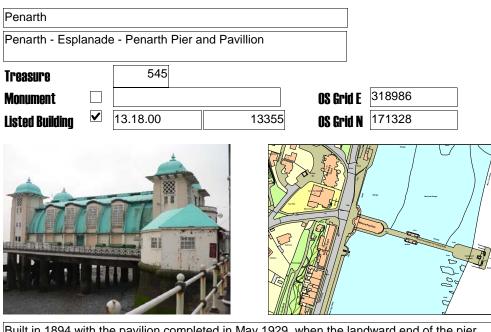
Despite modern additions a well preserved Edwardian-style public urban garden in a fine setting on the sea front. The garden was designed principally as a rock garden and retains its original layout and structural planting. Listed Grade II in Register of Landscapes, Parks and Gardens of Special Interest in Wales.

Penarth		
Penarth - Esplanade - Italian Gardens, Public S	Shelter	
Treasure 543		
Monument 🗆	OS Grid E 318880	
Listed Building	OS Grid N 171202	
		30 h glo

The beach shelter was built 1885/6 on a man-made tump. During 1885/6 it was leased from the Windsor Estate by J. Moore and Sons, who ran it as 'Refreshment Rooms'. By the 1890's it was advertised as 'Refreshment Rooms and Bazaar' run by Mrs H. Moore, one assumes the widow of J. Moore. By the 1900's it had become the Penarth Shelter and Pavilion.

Penarth					
Penarth - Esplanade	- Mediterraneo)			
Treasure	542				
Monument 🗌	<u>_</u>		OS Grid E	318852	
Listed Building \Box			OS Grid N	171100	
					The set times

An old boat house built in the grounds of Sea-Cottage. The ministers of the Penarth Urban District Council show that the Surveyor, "... Reported that a boat house was being erected by the Admiralty on the Esplanade, contrary to the provisions of the Public Health Act of 1875..." Numerous publications erroneously claim the building was Penarth's first lifeboat home.



Built in 1894 with the pavilion completed in May 1929, when the landward end of the pier was rebuilt in concrete. Further rebuilding following ship collision in 1947. Approximately 200m long, and 15m wide at landing stage end. Central section on cast iron piles with wooden decking, landward and landing stage ends have concrete piles and decking.

[7	
Penarth				
Penarth - Esplanad	e - Penarth Yacht Club			
Treasure	541			
Monument 🗌		OS GI	id E ³¹⁸⁸⁴⁸	
Listed Building \checkmark	13.16.00	13353 OS G	id N 171077	
				4000 H 1000 H
Two storeys. Rear w	vall of red brick with white	e brick lacing cours	e at eaves. Front and	t

Two storeys. Rear wall of red brick with white brick lacing course at eaves. Front and sidewalls with (painted) roughcast cladding to ground floor and stucco upper floor and attics. Slate cladding to roofs, enlivened in front pitch by attic gables of varying shapes. Red ridge and crest tiles and terracotta finials. Front elevation with balconied veranda of seven (first floor) and eight (ground floor) bays; supported on fluted twisted cast-iron columns with Corinthian capitals.

Penarth					
Penarth - Marine	Parade - Number 2	- Coastguard C	ottage		
Treasure Monument	932		OS Grid E	318696]
Listed Building	13.19.00	13376	OS Grid N	171077]]
			POLIBOALE PLACE		Brony-gbyn
freestone quoins,	storey house for offi gable parapets with ney stacks with red l	n kneelers and w	indow dressing	gs. Slate roof and	ł

yellow brick chimney stacks with red brick cornice bands. Former watch tower to rear (on Tower Hill), although this is much altered and converted to residential use. Also, rocket shed and carriage house at southern end of access lane from Holmesdale Place. See also Coastguard Cottages on Tower Hill Avenue (1074-1078).

Penarth	
Penarth - Marine Parade - Number 3 and Numb	er 4
Treasure 1221	
Monument 🗆	OS Grid E 318673
Listed Building	OS Grid N 171009
	Pois Construction Constructi

Built in the mid 1880's possibly to design by H.C. Harris and H. Snell, who both worked for the Windsor Estate (who built Marine Parade). The first occupant of number 3 was William Benjamin Gibbs, ship owner and also owner of a large ship chandler's and sail making business. The first occupant of number 4 was J.A. Lee a master mariner and ship-owner. Resided with his family plus a cook, nurse, housemaid.

Penarth	
Penarth - Marine Parade - Number 7	
Treasure 1220	
Monument	OS Grid E 318680
Listed Building	OS Grid N 170970
Built mid 1880's. Eirst occupant was Edward England	

Built mid 1880's. First occupant was Edward England a potato importer of a large scale. England's original warehouse still stands at the North end of the old Bute West Dock, Cardiff (since converted to residential). England was infamous for using Irish women as stevedores at his wharf and warehouse. England shared the home with his wife, children and four live-in servants.

Penarth			
Penarth - Marine Parade -	Number 8		
Treasure 1 Monument 🗆	219	OS Grid E	318677
Listed Building		OS Grid N	170948
		Participanti and a second seco	
Built in 1885, to designs by Town Plan of 1878. First o			

Penarth	
Penarth - Marine Parade - Number 9	
Treasure 1218 Monument	OS Grid E 318669
Listed Building	OS Grid N 170928
Built in the 1880's with a splendid baronial ent The home was built on a large, filled in pond, or	
Penarth plateau, pre-urbanization. To the rear complex have been tastefully converted to livir	of number 9, the stable and coach house
Penarth	
Penarth - Marine Parade - Number 10	
Treasure 1217 Monument	OS Grid E 318648 OS Grid N 170867

Built in the mid 1880's, first occupant as yet unknown. Samuel Hern, solicitor took up residence C1890. In about 1920 W.E. Hinde ship-owner bought the house.

Penarth	
Penarth - Marine Parade - Number 12	
Treasure 1215	
Monument 🗆	OS Grid E 318705
Listed Building	OS Grid N 170838

This is an interesting design by Seddon and Coates Carter, architects, 1896. Well provided for outdoor relaxation by means of verandas and balconies as a shield against the full glare of the summer sun. Formerly with half timbering in gable.

25.3

Penarth				
Penarth - Marine Pa	arade - Number 13			
Treasure	874			
Monument 🗌		OS G	rid E	318620
Listed Building 🛛 🗹	13.20.00	13356 OS G	rid N	170767
Built 1888 in a Fren	ch Renaissance style a p	air of semi-detach	ed vi	llas with asymmetrical

Built 1888 in a French Renaissance style a pair of semi-detached villas with asymmetrical plan contrived to give impression of single large house. Two storeys plus attics; grey stone with bathstone copings, dressings and slate roofs; yellow brick chimneys and foundations of bay windows.

Penarth					
Penarth - Marine Pa	arade - Number 1	4			
Treasure	2281				
Monument			OS Grid	E 318619	
Listed Building 🔽	13.20.01	13357	OS Grid	170758	
					borings Citi Walis
Built 1888 in the Fre asymmetrical plan c attics; grey stone wi and foundations of b	contrived to give i th bathstone cop	impression of si	ngle large hou	se. Two stor	eys plus

 Penarth

 Penarth - Marine Parade - Skomer

 Treasure
 1502

 Monument
 OS Grid E
 318698

 Listed Building
 OS Grid N
 170795

Built as a private residence for a ship-owning family before conversion to residential home for the elderly. Arts and Crafts style with Cotswold influences.



Built 1868 as 'Penarth Hotel' by Taff Vale Railway Company. Four storeys over basement; seven bays. Two attached parallel blocks with lower block to left. Grey stone (rusticated basement), bathstone dressings, quoins, copings, some banding and quoins in Radyr stone and red brick, course of blue bricks below cornice. Slate roof; prominent chimneys in red brick with yellow brick banding on bases of blue-grey bricks.

Penarth		
Penarth - Paget Place - Northcliffe	Cottage	
Treasure 556		
Monument	OS Gri	de 318775
Listed Building	OS Gri	d N 172316
	Alorment Gar Back TERACE	The form of the fo

Built as the lodge for Cliff Villa, latter built 1840's and later became North Cliff in the late C19. Cliff Villa Lodge was also later renamed to Northcliff Lodge. It was not shown on the Waring's map of 1808, but appears on maps of the 1870's, this plus the design suggests a building date approx 1870. One notable resident in 1880's was Shadrach Alfred Smith, later to start the Smith dynasty at Cogan Hall Farm.

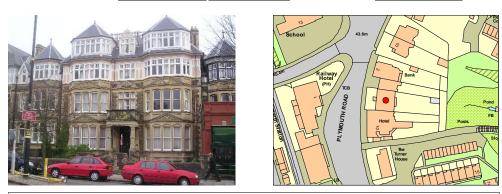
Penarth			
Penarth - Plassey Street -	Bethel Chapel		
Treasure	884		
Monument 🗆		OS Grid E	318308
Listed Building		OS Grid N	171950
Eate C19 Chapel in neo-cl large balcony window and			rs on either side of
Penarth			
Penarth - Plassey Street -	Holy Nativity Church	۱	
Treasure 2	2473		
Monument		OS Grid E	317962
Listed Building		OS Grid N	
1894, Gothic style chapel	with bell tower. Cons	structed in local stone	with bathstone
dressings. Nave and roof	destroyed by fire bon	nbs, 1941. Restored	in 1952.

Penarth			
Penarth - Plassey S	treet - Tabernacle Baptist	Church	
Treasure	910		
Monument 🗌		OS Grid E	318388
Listed Building		OS Grid N	172914
	in neo-classical style, with extension to front following		

Penarth		
Penarth - Plymouth Rd - Number 2		
Treasure 2289		
Monument 🗆	OS Grid E	318561
Listed Building 🔽 13.22.02	13359 OS Grid N	171554
Dating from 1886 part of an imposing compo	chool difference of ping bays, three	Page storays (four to

Dating from 1886, part of an imposing composition of nine bays, three storeys (four to centre bays) on basement. Grey brown Pennant stone with bathstone dressings (C16 Flemish style relief's in pediments); with half-timbering to second floor; slate roofs (some replacement), yellow and red brick chimneys and quoins. Neo-classical single storey banking hall extension to front.

Penarth					
Penarth - Plymouth	Rd - Number 4				
Treasure	2290				
Monument			OS Grid E	318537	
Listed Building 🔽	13.22.04	13360	OS Grid N	171532]
Dating from 1886, p centre bays) on bas Flemish style relief replacement), yello	sement. Grey brow s in pediments); w	vn Pennant stone vith half-timbering	nine bays, three with bathstor	ne dressings (C16	5
Penarth					
Penarth - Plymouth	Rd - Number 6				
Treasure	2291				
Monument			OS Grid E	318532]
l isted Ruilding 🔽	13.22.06	13361	AS Grid N	171518]



Dating from 1886, part of an imposing composition of nine bays, three storeys (four to centre bays) on basement. Grey brown Pennant stone with bathstone dressings (C16 Flemish style relief's in pediments); with half-timbering to second floor; slate roofs (some replacement), yellow and red brick chimneys and quoins.

Penarth							
	ا ماند.						
Penarth - Plymo	utri	Ku - Number o					
Treasure		2292					
Monument				0	S Grid E	318523	
Listed Building	✓	13.22.08	133	362	S Grid N	171498	
				School Start Rail			Part of the second seco
centre bays) on Flemish style re	base lief's	ement. Grey brow in pediments); v	wn Pennant s vith half-timb	stone with t ering to se	oathstor cond flo	ee storeys (four to ne dressings (C16 or; slate roofs (so form one building.	
Penarth							
Penarth - Plymo	uth	2d - Number 10					
Treasure		2293					
Monument		1		0	S Grid E	318519	
Listed Building	✓	13.22.10	133	363 D	S Grid N	171490	



Dating from 1886, part of an imposing composition of nine bays, three storeys (four to centre bays) on basement. Grey brown Pennant stone with bathstone dressings (C16 Flemish style relief's in pediments); with half-timbering to second floor; slate roofs (some replacement), yellow and red brick chimneys and quoins. 8 and 10 form one building.

Penarth		
Penarth - Plymouth Road - The Rail	way Hotel Public House	
Treasure 1207		
Monument 🗌	OS Gri	d E 318459
Listed Building	OS Gri	d N 171451
	Configure can Configure can Config	Soloci So
Built on the site of an early building, Jefferies. The present pub built C18	90, first landlord a MR W.J. I	Bond. The pub an unusual
design in the Penarth context has be	een described as an 'elephar	ntine cottage orne'

Penarth		
Penarth - Plymouth Road - Turner House Art	Gallery	
Treasure 919		
Monument 🗆	OS Grid E	318509
Listed Building 🔽 13.23.00	13664 OS Grid N	171409
Puilt 1999 og getabaurg to 'Davburgh' (dame		Robustine for our parts and

Built 1888 as gatehouse to 'Roxburgh' (demolished) with first floor museum for owners' art collection. Built of red brick with moulded brick string courses and dentil cornice; red sandstone detailing in Italianate early Renaissance style; red tiled roof with longitudinal light. Projecting arched centre bay with a plain semi-circular panel with painted inscription 'Turner House Gallery'.

Penarth		
Penarth - Raisdale Road - "Ra	isdale"	
Treasure 891		J
Monument 🗌	OS Gr	id E 318591
Listed Building	OS Gr	id N 170662
A fine 10th Contury House bui	It for Lewis Turnbull in the 1880s.	Paider 28 and 4 an

A fine 19th Century House built for Lewis Turnbull in the 1880s. The Turnbull's were a preeminent maritime family from Whitby. Formerly Raisdale Hotel, now converted to flats and extended.

Penarth	
Penarth - Raisdale Road - Modern House	
Treasure 892	
Monument 🗆	OS Grid E 318540
Listed Building	OS Grid N 170676
This super winning house /DIPA Designed Auto	the 2000 by least are bit at least and on its
This award winning house (RIBA Regional Awar a C21 take on the modern house as developed architects like Le Corbusier and Mies Van de Ro	in the 1920s by foremost European
architeota inte Le Corbusier and Miles Vall de Ru	אוכ.

Penarth	
Penarth - Rectory Road - The Old Rectory	
Treasure 899	
Monument	OS Grid E 318646
Listed Building	OS Grid N 171631
It would appear that the first incumbent was Rev. Jam	Research Res

It would appear that the first incumbent was Rev. James Evans, who died in 1862. Alternatively, Rev. Charles Parsons was in residence by 1863. Parsons held the living of Penarth with Lavernock. Parsons was followed by the well remembered Revd William Sweet-Escott.By the 1920s the Rectory had been converted into separate residences. Reputedly constructed on the axis of the St. Augustines Church to the North East.

Penarth			
Penarth - Redlan Road - Number 1	ds Road - Numbers 47	and 49 and Earl	
Treasure	1342		
Monument		OS Grid	E 317595
Listed Building \Box		OS Grid	N 171211
	The set		



Group of Arts and Crafts style houses by well known local architect J. Coates Carter. Complex and clever plan turns corner between roads.

Penarth					
Penarth - Royal Build Stanwell Road	dings East and Statior	n Approach, Off			
Treasure	917				
Monument 🗌	L	OS Gri	d E	318393	
Listed Building \Box		OS Gri	d N	171422	
			Westword		an and a second se
		Speed. Impressive te h balconies and continue			

dormers to roof; projecting shop fronts with balconies and continuous balustrading; Half timbering to second floor; slated roofs, clay tile hanging; substantial red brick stacks. British Legion club on Station Approach also of group significance.

Penarth	
Penarth - Royal Buildings West, Off Stanwell Road	t
Treasure 923	
Monument	OS Grid E 318350
Listed Building	OS Grid N 171437

Designed and built by local entrepreneur F. Speed. Impressive terrace of three stories with dormers to roof; projecting shop fronts with balconies and continuous balustrading; Half timbering to second floor, slated roofs, substantial red brick stacks. Provides a lively and consistent impression of this shopping area leading to the railway station on Station Approach.

Penarth					
Penarth - St. Augus	tino's Placa St	Augustino's Ch	urch		
Fenarin - Si. Augus	diffe s Flace - St. /	Augustine's Ch	urch		
Treasure	880				
Monument			OS Grid E	318842	
Listed Building 🔽	13.10.00	13347	OS Grid N	172041	
Outstanding examp Butterfield, in spare South transept orga saddleback tower a bands, red Staffords patterns of diaper b	Early English styl in chamber and N nd NW porch. Leo shire tiles, some F	le with distinctiv orth vestry ove ckwith limeston	ve saddleback to r boiler room; ai e facings, baths	ower. Chancel wit sled nave with SV tone dressings ar	N nd
Penarth					
Penarth - St. Augus Penarth Churchyard			ırch -		
Treasure	2300				
Monument 🗸	21/1811/GM227	(GLA)	OS Grid E	318848	
Listed Building			OS Grid N	172037	



Scheduled Monument - in 1982 a socket stone, holding a shaft-stump, 0.3m high, was left upon the recent base, the remainder of the restored monument having been removed into the Church.

Penarth			
Penarth - St. August Joseph Parry Memo	tines Place - St. Augustin orial Stone	e's Churchyard -	
Treasure	881		
Monument		OS Grid E	318858
Listed Building		OS Grid N	172023
	ar and productive Welsh		erthyr Tydfil) one of the
completed whilst res	ted residents; composed sident in Penarth. At the s nantic operas. Died 1903.		

Penarth			
Penarth - Stanwell F	Road - Public Library and	Former Cottage	
Treasure	920		
Monument 🗌		OS Grid E	318536
Listed Building 🛛 🔽	13.25.00	13366 OS Grid N	171594
Built 1004.6 in the E	Free Jacobathan style to	design by H. Spell. Co	received and the second
Duilt 1904-6 in the F	Free Jacobethan style to	uesign by H. Shell. Co	mprises main 2-storey

Built 1904-6 in the Free Jacobethan style to design by H. Snell. Comprises main 2-storey and basement range of rubble masonry laid in thin courses and with partially dressed quoins and stringcourses; freestone frontispiece and clock tower on main range and also to window dressings and gable parapets throughout. The composition is dominated by the square tower set into the extruded corner beside the main entrance.

Penarth	
Penarth - Stanwell Road - Stanwell Road Bapt	ist Church
Treasure 937 Monument	OS Grid E 318318 OS Grid N 171425
	A CARL ROLL CARL
Baptist Church designed in 1895 in Gothic styl	e. See also Sunday School Rooms (921)
Penarth	

Penarth - Stan	well F	Road - Telephone	e Call-Bo	х			
Treasure		2294				0.4.0.470	-1
Monument					OS Grid E	318478	
Listed Building	\checkmark	13.24.00		13365	OS Grid N	171463	
				M 45.46m		Nos Oro u Hindel	
Gilbert Scott, a	archite	are, red kiosk of c ect of London. De arron and Compa	esign intr	oduced by			Giles

Penarth				
Penann				
Penarth - Stanwell F	Road - Trinity Methodist	Church		
Treasure	916			
Monument		OS Grid E	318195	
Listed Building 🔽	13.26.00	13367 OS Grid N	171517	
Non-conformist chu	rch with imprassive spir	e in C19 version of Perr	bendicular Style. Church	
in grey-brown stone	with bathstone dressin	gs, slate roofs, some sh	afts in polished granite.	
Hall in grey stone with bathstone dressings (rear elevation has dressings and quoins in				

yellow brick). See 2295.

Penarth Penarth - Stanwell Road - Trinity Methodist Church Hall 2295 Treasure 318213 Monument OS Grid E ✓ 13.26.01 13368 **Listed Building OS Grid N** 171524 PENARTI Trinity Church War

Non-conformist church with impressive spire in C19 version of Perpendicular Style. of greybrown stone with bathstone dressings, slate roofs, some shafts in polished granite. Hall in grey stone with bathstone dressings (rear elevation has dressings and quoins in yellow brick). Upper floor reconstructed in recent years following major fire.

Penarth			
Penarth - Stanwell R	oad - Washington Gallery	/	
Treasure	903		
Monument 🗌		OS Grid E	318493
Listed Building		OS Grid N	171590
		Restance of the second se	
Powell, who was cha	ema was opened on April airman of the Penarth Urba lace. The cinema was des	an District Council who	o resided at 'the

Penarth			
Penarth - Stanwell	Road - Washington Hotel (Complex	
Treasure	902		
Monument 🗌		OS Grid E	318497
Listed Building		OS Grid N	171523
	and the second second		STATUS STATUS



Washington Flats built as numbers 18 and 19 Stanwell Road, 1880's in design by H. Blessley, renumbered 9 and 11, 1900. Number 9 became the Penarth Tutorial College 1905, run by Mr. Jones who had the school at number 2 Albert Crescent. At number 11 was A.J.H Boyton, physician and surgeon.During 1917-19 both houses were a Military Hospital. In 1921 number 9 was occupied by Oliver Willmore and number 11 by Captain W.H. Beaven. During October 1922 Beaven opened the Washington Hotel having converted the two houses. In 1929 it was advertised as the Washington Hotel (Private) and Restaurant. During the 1930's the Willmore brothers, Laurence and Oliver turned the hotel into flats.

[
Penarth			
Penarth - Stanwell R	load- West House		
T	1265		
Treasure	1365		
Monument		OS Grid E	318332
Listed Building		OS Grid N	171496
Late Victorian mansi Town Council.	ion of local stone with bat		Royal Royal

Penarth			
Penarth - Station Ap	proach - Telephone Ca	ll-Box	
Treasure	2296		
Monument		OS Grid	E 318399
Listed Building 🔽	13.26.00	13369 OS Grid	N 171413
		DAD DAD DAD DAD Paget Rooms Paget Pag	TOB STATUCH APPENDENT
Gilbert Scott, archite	re, red kiosk of cast-iro ect of London. Design ir rron and Company, Sti	troduced by GPO in 19	

Penarth				
Penarth - Tower Hill - Coa	st Guard Storage Build	ding		
Treasure	1349			
Monument 🗌		OS Grid E	318657]
Listed Building		OS Grid N	171058]

A unique building in the context of Victorian architecture in Penarth. There isn't another building of this size and design in the town. Its position, proportions (especially the small window) suggests it was used to store explosive charges - the coastguard rocket apparatus house that contained the rocket carriage (pulled by men in harness) and mortars was further up the lane. Kept separate for safety reasons!

Penarth	
Penarth - Tower Hill - Coastguard Look-out	Tower
Treasure 934	
Monument 🗆	OS Grid E 318647
Listed Building	OS Grid N 171059
Converted to residential use with contempo	brary extension but still able to see original tower

Penarth			
Penarth - Tower Hill	- Coastguard Rocket Carria	ge House	
Treasure	1501		
Monument 🗌		OS Grid E	318654
Listed Building \Box		OS Grid N	171046
	t in limestone with ashlar qu illuminates the roofspace ar gmental arch.		

Penarth				
Penarth - Tower Hil	l Avenue - Number 1			
Treasure	1074			
Monument		OS Grid E	318666	
Listed Building 🔽	13.29.01	13371 OS Grid N	171076	
			Tower Hill Avenue	
Built ca 1840 by the	Admiralty for the Coasto	uard staff. Late Georgia	an. 2-storev houses	

Built ca 1840 by the Admiralty for the Coastguard staff. Late Georgian, 2-storey houses built of snecked local rubble with freestone quoins, gable parapets with kneelers and window dressings. Slate roof and yellow brick chimney stacks with red brick cornice bands.

Penarth			
Penarth - Tower Hill	Avenue - Number 3		
Treasure	1076		
Monument 🗌		OS Grid E	318677
Listed Building 🛛 🔽	13.29.03	13373 OS Grid N	171078
		relation Tower House	
Built ca 1840 by the	Admiralty for the Coasto	juard staff. Late Georgia	an, 2-storey houses

Built ca 1840 by the Admiralty for the Coastguard staff. Late Georgian, 2-storey houses built of snecked local rubble with freestone quoins, gable parapets with kneelers and window dressings. Slate roof and yellow brick chimney stacks with red brick cornice bands.

–			
Penarth			
Penarth - Tower Hill	Avenue - Number 4		
Treasure	1077		
Monument 🗌		OS Grid	E 318684
Listed Building 🔽	13.29.04	13374 OS Grid	N 171077
		I Kongo I Kongo I Kongo I Kongo I Dower Hull Contact Contact I Dower Hull Contact I Dower Hull	
	Admiralty for the Coast al rubble with freestone		
			h red brick cornice bands.

Penarth		
Penarth - Tower Hill Avenue - Number 5		
Treasure 1078		
Monument 🗆	OS Grid E 318688	
Listed Building 🔽 13.29.05	13375 OS Grid N 171077	
Puilt on 1840 by the Admirality for the Coasta	HOLMSDALEPLACE	

Built ca 1840 by the Admiralty for the Coastguard staff. Late Georgian, 2-storey houses built of snecked local rubble with freestone quoins, gable parapets with kneelers and window dressings. Slate roof and yellow brick chimney stacks with red brick cornice bands.

Penarth	
Penarth - Victoria Road - Baptist Church Sunday Sc	hool
Treasure 921	
Monument 🗆	OS Grid E 318323
Listed Building	OS Grid N 171389
	A 2 A Control of the second of
The Sunday School pre-dates the actual church. Th designs by architects Jones, Richards and Budgen	
temporary church / chapel was built in Stanwell Roa	

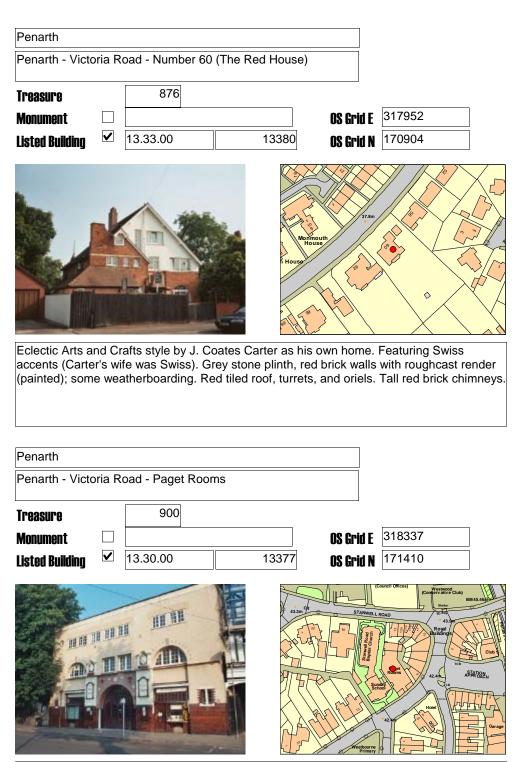
1895/6.

Penarth			
Penarth - Victoria Ro	oad - Number 20		
Treasure	877		
Monument 🗌		OS Grid	E 318189
Listed Building 🔽	13.31.00	13378 OS Grid	N 171237

House of two storeys plus ample attics, by well known local architect J. Coates Carter. Red brick ground floors with some bathstone dressings (painted), upper floors half-timbered with red fish-scale tile hanging; slate roofs. Central chimney in red brick. Centre of composition has two boldly projecting semi-octagonal bays with splayed hipped roofs at attic level; horned sash windows (small-pane in upper sashes). Fish-scale tiling to front and sides.

Deporth Misteria D					
Penartn - Victoria R	oad - Number 22 (St.Mar	garets)			
Treasure	2282				
Monument 🗌			Grid E	318184	
Listed Building 🔽	13.31.01	13379 D S	Grid N	171231	
	Crafts style, by local arc above red brick ground fi				
Penarth Penarth - Victoria R	oad - Number 25				
Penarth - Victoria R					
Penarth - Victoria R Treasure	oad - Number 25			219065	
Penarth - Victoria R Treasure Monument	870		Grid E	318065	
Penarth - Victoria R Treasure			Grid E Grid N	318065 171152	

25 Victoria Road, together with 24 Archer Road, form a pair of non-identical semi detached villas. The buildings are of two-storey height but have a third floor of habitable accommodation within the roof space. Built primarily of Lias limestone with Bathstone dressings and half timbering at upper floor, the properties present a large frontage to both Victoria Road and Archer Road. (See also 872).



Eclectic hall by J. Coates Carter of roughcast render (painted) over brown glazed brick plinth. Upper storey has row of seven small pane casement windows with small round window to left. Parapet above.Central main entrance consists of low round arch flanked by lonic columns with exaggerated capitals. Paired glazed wooden doors with multi-paned transom. Above arch, pair of small-pane casement windows flanked by aedicules enclosing cartouches.

1				
Penarth				
Penarth - Victoria S	quare - All Saints Church			
Treasure	922			
Monument 🗌		OS Grid E	318147	
Listed Building		OS Grid N	171296	
This building origina	ally designed by Seddon ar	nd Carter in 1889 was	burnt out in 1926	and

This building originally designed by Seddon and Carter in 1889 was burnt out in 1926 and repaired by Carter. It was then bombed in the Second World War and restored by Sue Perry Thomas and Son. During the course of these events the original design lost the original roof form and also the fleche and the bell turret. It is constructed with pennant coursed sandstone and ashlar facings.

Penarth					
Penarth - Victoria S	quare - All Saints Church	Hall			
Treasure	935				
Monument 🗌		OS G	irid E	318202	
Listed Building 🔽	13.34.00	13381 OS G	rid N	171319	
					Server Server

Original and outstanding church hall by J. Coates Carter (1906) with possible influence of American architect H. H. Richardson. Snecked rubble masonry with steep Roman-tile roof, overhanging eaves and blue brick chimney stacks; small-pane glazing throughout. The main front has open-fronted Italianate loggia, central entrance and round stair tower to right; behind is a foyer with flanking service rooms and the whole is contained under one cross roof that joins the main roof just below the apex with gallery window.

Development	
Penarth	
Penarth - Westbourne Road - Number 75	
Treasure 897	
Monument 🗆	OS Grid E 318322
Listed Building	OS Grid N 170673

Late C19, built of red brick with a slate hipped roof. Bathstone is used for the lintels, mullions and sills to door and window openings, the lintels are curved. Featuring an unusual faux church tower marking the entrance, giving a remarkable prominence to the house.

Penarth			
Penarth - Windsor Gardens -	Gardens and Bandstand		
Treasure 1324	4		
Monument 🗆		OS Grid E 318	838
Listed Building		OS Grid N 171	172
		Advertised of the second	
A well preserved late Victorian	n public park which was orig		

A well preserved late Victorian public park which was originally laid out not only for the benefit of the general public but also of the villas that were built adjoining it, all of which originally had private access to the gardens. The park is in a maginificent position on the cliff top and has remained substantially unaltered. Listed Grade II in Register of Landscapes, Parks and Gardens of Special Interest in Wales, it features an excellent bandstand.

Penarth					
Penarth - Windsor C	Gardens - North Lodge (F	Pier Master's	Lodge)		
Treasure	2286				
Monument 🗌			OS Grid E	318902	
Listed Building 🔽	13.08.00	13345	OS Grid N	171331	
		Prove	Car Park Basitis 14.bm		Shingle

Single storey plus attic built of red pressed brick with moulded brick cornice and frieze; pale stone sills; hipped roof in banded red and brown tiles. Compact plan with central chimney stack with moulded brick cornice. Central projecting bay with hipped two-window dormer to attic.

Penarth			
Penarth - Windsor Gardens - S	outh Lodge		
Treasure 540			
Monument 🗌		OS Grid E	318736
Listed Building		OS Grid N	170794

Lord Windsor directed H. Snell to design and lay out the Windsor Gardens. The first section, Bridgeman Road to the path from the Coastguard Barracks, opened in 1880. A lodge was built at the north entrance and the public were charged one penny for entry. A bridge laid across the dingle at the southern end of the gardens opened in 1881, when the South Lodge was also provided.

Rock

Penarth			
Penarth - Windsor Road - Lloyds TSB Bank I	ouilding		
Treasure 904			
Monument	OS I	Grid E 318513	
Listed Building 🗹 13.16.00	13383 OS	Grid N 171756	
Puilt in 1909 as one black together with the V		Building Buildings	

Built in 1898 as one block together with the Windsor Arcade in the Free Classical style, ashlar fronted 3-storey block with channelled ground floor; slate roof with yellow brick chimney stacks. The bays on the main front are slightly narrower than on the Windsor Arcade but the strong horizontal emphasis in the design is repeated by continuing the cornices and deep bands between the floors.

Penarth							
Penarth - Wind	lsor F	toad - Windso	or Arcade				
Treasure		879					
Monument					OS Grid E	318498	
Listed Building	✓	13.35.00		13382	OS Grid N	171766	
					C C C C C C C C C C C C C C C C C C C	LUDLOWLANC 50	

Dated 1898; designed by Edward Webb as development for Solomon Andrews, the Cardiff entrepreneur, on Plymouth Estate land, previously occupied by a large farm. Contemporary with the building of the main arcades in Cardiff. Initial occupants of the Arcade shops included, fronting Windsor Road H William's Premier Restaurant and the Temperance Hotel.

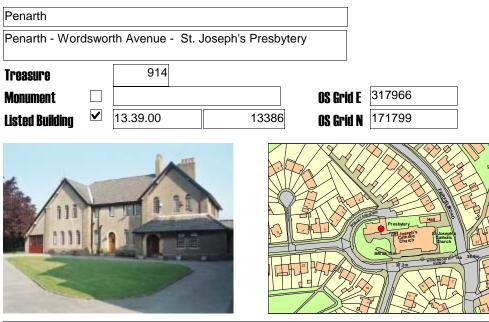
Penarth			
Penarth - Windsor Te Box	errace and Rectory Roa	id - Royal Mail Post	
Treasure	924		
Monument 🗌		OS Grid E	318677
Listed Building		OS Grid N	171650
Early C20 GR post b	invox set in stone wall.		
Penarth			
	Place - Woodland Hall		
Treasure	878		
Monument 🗌		OS Grid E	318189
Listed Building 🔽 🛛	13.37.00	13384 OS Grid N	171561

Former Church to design by J. Coates Carter in free Arts and Crafts style; slate roof, pebble dash first floor, red brick ground floor with bathstone banding and dressings. L-shaped plan with main frontage facing roughly south. Two gables face street and each has a large round-arched multi-paned window. Right hand gable has overhanging bell housing. Now converted to residential use.

PENARTE

43.3m

Trinity Church



Substantial two-storey presbytery. Central block with cross gables to ends. Slate roof, roughcast render, exposed stone quoins, bathstone dressings and sills. Three round-headed windows on first floor, four on ground floor. Central section has four square-headed windows at eaves (asymmetrically placed). On ground floor shallow round-arched porch with original entrance door.

			_	
Penarth				
Penarth - Wordswor	rth Avenue - St. Joseph's	Church		
Treasure	913			
Monument 🗌		OS Gr	id E	318000
Listed Building 🔽	13.38.00	13385 OS Gr	id N	171789
Plans data from 101	2 but construction interr	upted by Eist West	37.2	norman and a second sec
Plans date from 191	3 but construction interr	upted by First Wor	ld W	ar and church in

Plans date from 1913, but construction interrupted by First World War and church in present form not completed until late 1920's. Basilican plan with aisled nave, North and South transepts, sanctuary at East end with flanking apsidal chapels. Walls in grey-brown stone with rendered panels and bathstone dressings; slate roofs.

Penarth					
Penarth Dock - Cust	tom House Building				
Treasure	554				
Monument 🗌			OS Grid E	318848	
Listed Building 🛛 🔽	13.13.00	13350	OS Grid N	172496	

Built 1865 in the Wrenaissance style. 2-storey plus attic 5-bay symmetrical front with central bell tower and advanced pedimented end bays. Yellow brick with bathstone dressings, rusticated ground floor and red brick left side elevation; slate roofs; yellow brick chimneystacks. Plinth, sill band and overall plain entablature with heavily moulded eaves course. Swagged Ionic coupled pilasters to outer bays containing bracketed pedimented windows.

Penarth	
Penarth Dock - Marine Building	
Treasure 555	
Monument	OS Grid E 318934
Listed Building ☑ 13.14.00	13351 OS Grid N 172429

Built circa 1865 as 'Marine Hotel' in the French Renaissance style. Three-storey and attic, wide symmetrical domestic block, yellow brick facings with bathstone dressings and red rusticated plinth. Slate roof (now partially removed), with French pavilion roofs to ends with ornamental railings, mid roof parapets with brick chimneys. 15-window front divided into 5 sections of 3-window, squat second floor pilasters support roll-moulded eaves cornice, raised segmental dormer-heads with twin lights to centres of bays.