

Vale of Glamorgan County Treasures

Pendoylan



Heritage Lottery Fund Suite 5A, Hodge House, Guildhall Place, Cardiff, CF10 1DY



Directorate of Economic and Environmental Regeneration, Docks Office, Barry Dock, Vale of Glamorgan, CF63 4RT



Conservation and Design Team, Docks Office, Barry Dock, Vale of Glamorgan, CF63 4RT



CADW
Welsh Assembly Government
Plas Carew
Unit 5/7 Cefn Coed
Parc Nantgarw
Cardiff
CF15 7QQ



Barry Community Enterprise Centre Skomer Road, Barry CF62 9DA

Civic Trust for Wales

Civic Trust for Wales 3rd Floor, Empire House, Mount Stuart Square Cardiff CF10 5FN



The Penarth Society 3 Clive Place, Penarth, CF64 1AU

Vale of Glamorgan County Treasures

Foreword

For many years now the recording and protection afforded to the historic environment has been bound within the provisions of a number legislative Acts of Parliament. Indeed, the Vale of Glamorgan has over 100 Scheduled Ancient Monuments, over 700 Listed Buildings and 38 Conservation Areas that are afforded statutory protection by legislation.

However, this system of statutory recognition, by its nature, only takes account of items of exceptional significance. Often there are locally important buildings that although acknowledged not to be of 'national' or 'exceptional' importance, are considered key examples of vernacular architecture or buildings, which have an important local history. It is these buildings which are often the main contributors to local distinctiveness, but which have to date, remained un-surveyed and afforded little recognition or protection.

The original County Treasures project was published by the then South Glamorgan County Council in the late 1970's. It was conceived as a locally adopted inventory of 'special features' in the former County area.

However, as a result of local government restructuring, the changes to local authority boundaries, as well as changes in responsibilities and funding mechanisms the survey was never completed, and as a consequence was not comprehensive in its coverage.

In the three decades that have passed since the original survey was attempted, the loss of a number of local buildings and landmarks, and the redevelopment of unprotected sites make the County Treasures project as relevant today as it was then. This publication is the culmination of the efforts of many individuals and groups who have been generously giving of their knowledge, time and commitment over a nearly ten year period, and without whom the County Treasures project would never have been possible. To all those involved, I extend my heart felt thanks in recognition of a job well done.

We should be proud, therefore, that this version of the County Treasures survey is complete, robust and comprehensive. It is in another respect even more valuable than its predecessor, in that this Inventory has not been compiled by the local authority, but by the communities of the Vale themselves.

Each of the 27 community areas within the Vale were surveyed by a volunteer workforce of local people, teachers, history society members, local Councillors and other interested individuals, who gave willingly and freely of their time to reveal and record the very many items that could conceivably be of architectural and historic interest; and which, further to detailed scrutiny, research and qualification, were considered worthy of inclusion. This inventory, therefore, more than any other provides an account of what is considered of local importance by local people.

The complete Treasures Inventory contains some 1200 entries. It contains a schedule giving the name of each treasure, its description, its current means of statutory protection (where relevant), a grid reference, map and photograph.

This 2007 Inventory should not however be seen as a 'final product', and although it indeed provides an excellent account and record at a fixed point in time, it also provides a framework for future additions and amendments, as more or new buildings become apparent, new information or change occurs.

It is hoped that the Vale of Glamorgan County Treasures Inventory will serve several purposes:

- It will stimulate local, and wider interest, and promote care and maintenance of identified treasures.
- It will act as a valuable educational resource, perhaps allowing local schoolchildren to research locally as well as nationally significant events and buildings.
- It will ensure that treasures are fully regarded in the planning process where they are threatened by development pressures.
- It will stimulate protectionist policies within forthcoming development plans and perhaps the recognition of further areas for statutory designation.

The Vale of Glamorgan Council, Cadw, The Civic Trust for Wales, The Penarth Society, and The Vale Council for Voluntary Services have supported this project.

Every attempt has been made to ensure that this document is as accurate as possible. The survey was undertaken between 2002 and 2007.

All content is © copyright of the Vale of Glamorgan Council and all rights are reserved.

All maps are © Crown copyright and all rights are reserved. Published by the Vale of Glamorgan Council under Licence No. 100023424 2007.

Rhagair

Ers llawer o flynyddoedd bellach, mae'r gwaith o gofnodi ac amddiffyn yr amgylchedd hanesyddol yn cael ei reoli o dan amodau nifer o ddeddfau seneddol. Mae dros 100 o Henebion Rhestredig, dros 700 o Adeiladau Rhestredig a 38 o Ardaloedd Cadwraeth ym Mro Morgannwg sy'n cael eu hamddiffyn o dan y gyfraith yn y modd yma.

Serch hynny, mae'n anochel bod system fel hon sydd wedi'i seilio ar gydnabyddiaeth statudol, yn rhoi ystyriaeth i eitemau o bwysigrwydd eithriadol yn unig. Mae hynny'n golygu bod llawer o adeiladau lleol sydd, er nad oes ganddynt unrhyw statws cenedlaethol nac eithriadol, yn dal yn nodedig am eu pensaernïaeth frodorol neu'n bwysig i hanes yr ardal. Yn amlach na pheidio, dyma'r union adeiladau sy'n rhoi cymeriad i ardal er na ddaeth neb i'w hadolygu erioed ac nad oes ganddynt fawr o statws na chynlluniau ar gyfer eu gwarchod.

Hen Gyngor Sir De Morgannwg oedd yn gyfrifol am brosiect gwreiddiol Trysorau'r Sir a gyhoeddwyd ar ddiwedd y 1970au. Bwriad y prosiect oedd llunio rhestr leol o'r holl nodweddion arbennig rhwng ffiniau'r hen sir.

Serch hynny, bu ad-drefnu llywodraeth leol, newid ffiniau awdurdodau lleol a newid cyfrifoldebau staff a threfniadau nawdd yn rhwystr i'r gwaith, ac am na chafodd yr arolwg ei gwblhau erioed, mae'r rhestr yn bell o fod yn gyflawn.

Yn ystod y tri degawd ers cynnal yr arolwg gwreiddiol, mae nifer o adeiladau a nodweddion lleol amlwg wedi diflannu, a safleoedd diamddiffyn wedi'u datblygu, sy'n golygu bod y prosiect yn fwy perthnasol heddiw nag erioed. Ffrwyth ymdrech nifer o unigolion a grwpiau ymroddgar a fu'n rhoi'n hael o'u hamser a'u gwybodaeth am bron i ddeng mlynedd, yw'r cyhoeddiad hwn. Heb eu cymorth, ni fuasai'n bosibl cynnal prosiect Trysorau'r Sir o gwbl, a hoffwn ddiolch o galon i bawb am ddod i ben â'r gwaith mor dda.

Mae pob rheswm i ni fod yn falch o'r fersiwn cyflawn, cadarn a chynhwysfawr hwn o'r arolwg ar Drysorau'r Sir. Mae'n fwy gwerthfawr fyth na'r un flaenorol hefyd am mai cymunedau'r Fro eu hunain a fu'n ei lunio'n hytrach na'r awdurdod lleol.

Cafodd pob un o'r 27 cymuned yn y Fro ei hadolygu gan dîm gwirfoddol o bobl leol, athrawon, aelodau cymdeithasau hanesyddol, Cynghorwyr lleol a rhai eraill â diddordeb yn y maes. Rhoesant yn hael o'u hamser heb dâl er mwyn dod o hyd i'r holl eitemau a allai fod o ddiddordeb pensaernïol neu hanesyddol, a'u cofnodi. Cafodd y rhai teilwng eu hychwanegu at y rhestr ar ôl llawer o waith ymchwil ac archwilio manwl. Dyma'r rhestr felly sy'n adlewyrchu orau'r eitemau sydd o bwys gan bobl yn eu hardaloedd eu hunain.

Mae 1200 o eitemau i gyd ar y rhestr drysorau gyflawn. Mae pob cofnod yn cynnwys enw'r eitem, disgrifiad ohoni, y ddarpariaeth sydd ar gael o dan y gyfraith ar gyfer ei gwarchod (pan fo hynny'n berthnasol), cyfeirnod grid, map a llun.

Serch hynny, ni ddylid ystyried rhestr 2007 yn rhestr gyflawn o bell ffordd. Er ei bod yn adroddiad ardderchog ar y sefyllfa ar adeg benodol, mae'n bwysig ei gweld hefyd fel fframwaith ar gyfer addasu'r rhestr wrth i'r sefyllfa newid neu i adeiladau neu wybodaeth newydd ddod i'r golwg.

Rydym yn gobeithio y bydd rhestr Trysorau Sir Bro Morgannwg yn:

- ennyn diddordeb y gymuned leol a'r gymuned ehangach yn y trysorau hyn ac yn annog pobl i ofalu amdanynt a'u cadw mewn cyflwr da.
- helpu'n sylweddol gydag addysg plant ysgol drwy roi cyfle iddynt ymchwilio i ddigwyddiadau ac adeiladau sydd o bwys lleol yn ogystal â chenedlaethol.
- sicrhau bod pob ystyriaeth yn cael ei rhoi i'r trysorau wrth gynllunio pan fo perygl i waith datblygu amharu arnynt.
- atgyfnerthu'r polisïau gwarchod yn y cynlluniau datblygu nesaf a helpu i sicrhau bod mwy o ardaloedd yn cael eu dynodi'n statudol.

Mae Cyngor Bro Morgannwg, Cadw, Ymddiriedolaeth Ddinesig Cymru, Cymdeithas Penarth a Chyngor Gwasanaethau Gwirfoddol y Fro i gyd wedi cefnogi'r prosiect hwn..

Gwnaethpwyd pob ymgais i sicrhau bod y ddogfen hon yn fanwl gywir.

Mae pob map yn cael ei ddiogelu gan hawlfraint y Goron (H) a chedwir pob hawl. Cyhoeddwyd y ddogfen gan Gyngor Bro Morgannwg o dan Rif Trwyddedu 100023424 2007.

List of Contributors

Steering Group Ray Caple (Chairman)

Audrey Poole

Graham Robertson

Richard Cole Nick Lloyd Gareth Kiddie

Community Volunteer Correspondent

Barry Alun Thomas

Gerald Gracey-Cox

Peta Goodwin
Paul Goodwin

Colwinston Robert Gwyn Thomas

Cowbridge Stan Lane

Dinas Powys Dr.Peter Elmes

Betti Digby

Robin Digby

Ewenny Cllr.Guy Shackell

Cllr.Lyn Ware

Llancarfan John Gunson

Llandough Cllr.Michael Edwards

Cllr.Brian Hill

Llandow Robert Gwyn Thomas

LlanfairHilary ThomasLlanganRay CapleLlanmaesNigel WilliamsLlantwit MajorVivian Kelly

Lyn Rees

Michaelston-le-Pit Joanne Powell
Penarth Dr.Sam Romaya

Audrey Poole
Bill Simpson
Diana Mead
Mike Evans

Pendoylan Dr.Edward Coles

Dr.Lisa Coles

Penllyn Ray Caple

Brian Gillard Cathie Brooks

Ann Jarvis

Peterston-super-Ely Dennis Nottage

Mike Ponting

Rhoose Barry Atkinson St.Athan Barry Atkinson

St.Brides Major Cllr.Pat Bevan Morgan

Cllr.Kathleen Mepham
Cllr.Peter Mepham

St.Donats John Morgan
St.Georges & St.Brides Maureen Glover
St.Nicholas Wendy Lowe

Suzanne Palmer

Sully Cllr.Raymond Cox

Cllr.Janice Bolland

Welsh St.Donats Liam Ginn

Vicky Pearce

Wenvoe Stephen Jones

Wick Cllr.Philip Thomas

Pauline Thomas

Other contributors Lindsay Cuddy

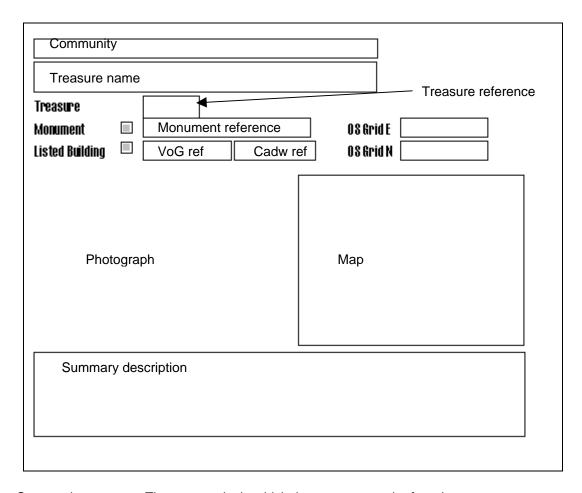
Sue Gell

Oliver Leonard Gareth Scott Bev Searle

Peter D J Thomas

Janet West Chris Williams

Explanation of entries



Community The community in which the treasure can be found

Treasure Name The name of the treasure. This is broken down to include the locality,

the street and the individual building where applicable.

Treasure Unique reference number for each treasure.

Reference

Monument Reference number given to scheduled monuments by Cadw.

Listed Building Reference numbers given to listed buildings by the Vale of Glamorgan

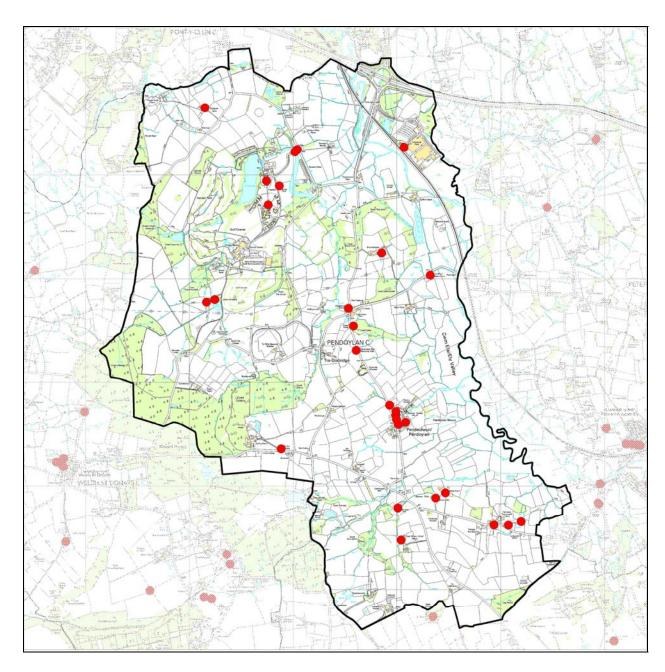
Council and Cadw.

OS Grid The eastings and northings of each treasure.

Photograph A photograph of each treasure.

Map A map of each treasure.

Summary A brief description of each treasure. Description



Pendoylan



Pendoylan	
Hensol Castle - Castle (Including Attached Courtyard R	anges)

Treasure		323			1	
II Gaəui G		020				
Monument				OS Gr	id E	304743
Listed Building	~	14.07.00	13482	OS Gr	id N	178942

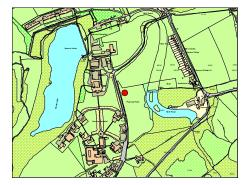




Hensol Castle is a major Welsh country house which retains 18th century fabric of national importance in the development of the Gothic style whilst also representing a fine example of early Victorian remodelling. It is set within a landscaped park with lake and tree lined drive. Later 18th and 19th century military gothic incorporating the remains of a 17th century mansion. Three-storey battlemented main part. Mullioned casements with drip moulds. Attached courtyard and ranges to north. Formerly used as a hospital, now closed. Includes former walled kitchen garden to the North.

Pendoylan					
Hensol Castle	- He	nsol Park			
Treasure		2462			
Monument				OS Grid	E 304623
Listed Building				OS Grid	N 179092

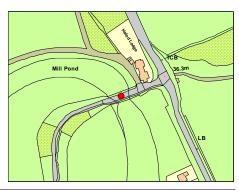




The survival more or less intact of the main features of an important mid C18 landscape park, including a large lake and a serpentine pond, associated with a major house that is an early example of the Gothic style in Wales. The park contains some good bridges and an interesting island folly. Listed Grade II in Register of Landscapes, Parks and Gardens of Special Interest in Wales.

Pendoylan						
Hensol Castle	- Bri	dge on Main Dri	/e			
Treasure		1128				
Monument				OS Grid E	305017	
Lieted Duilding	~	14 08 00	13/83	OC Cold N	170221	_





Probably contemporary with the 1840's enlargement and remodelling of Hensol Castle which was carried out by T. H. Wyatt and D. Brandon, architects of London for the industrialist Rowland Fothergill who bought the estate in 1838. Broad and ramped 4-arch stone bridge of coursed rubble construction with part-balustraded parapets. This unusual, even number, gives the bridge an ornamental character which is strengthened by the deliberately over-size nature of these arches, suggesting a major river rather than a slow leet to a mill.

Pendoylan

Hensol Castle - Former Concert Hall and Ward Blocks to Former County Mental Institution

 Treasure
 2492

 Monument
 □
 OS Grid E
 304760

 Listed Building
 ✓
 14.07.00
 13482
 OS Grid N
 178711





Laid out in formal, oval plan to the south of the former concert hall. Six stone ward blocks 1930-5. Three rendered ward blocks of lesser architectural significance from 1964-75.

Pendoylan	
Hensol Castle - Hafod Lodge (Bottom Lodge)	

 Treasure
 1126

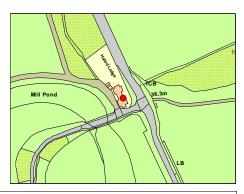
 Monument
 □

 Listed Building
 ✓

 14.09.00
 13467

OS Grid E 305039 **OS Grid N** 179245





Tudor Gothic lodge in a less picturesque style than that of Hensol Castle but almost certainly by the same architects. Possible influence of John Nash whose much publicised 'cottage style' buildings had become models for individual small scale dwellings and lodges to landscaped parks. Substantially extended to North.

Pendoylan

Pendoylan - Church of St. Cadoc (St. Cattwg)

 Treasure
 321

 Monument
 □

 Listed Building
 ✓

 14.01.00
 13613

OS Grid E 305987 **OS Grid N** 176684

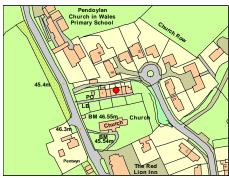




Parish church. 14th 15th 16th century perpendicular with 19th century alterations. Nave, chancel, South porch and large embattled tower containing a ring of six bells. There are some interesting features of the Church which can be definitely assigned to pre-Reformation times, the chancel arch being in the early perpendicular style of the 14th century. The stairs to the rood loft are perfectly preserved, and in the chancel there is a priest's door which is walled up within. Despite the fact that the surviving parish registers date back only to 1727, it has been possible to compile a fairly complete list of incumbents from Elizabethan times onwards. The first record of a priest of Pendoylan 'Sacredos de Pondewelin' was of one 'Urban' who sometime prior to the year 1205 had given 12 acres of land to the monks of Margam, his gift being confirmed by King John in that year. Listed at grade II* for its medieval origins and special historic significance to the parish of Pendoylan.

Pendoylan					
Pendoylan - 0	Churc	h Row - Pendoyl	an Cottages		
Treasure		1127			
Monument				OS Grid E	305990
Listed Buildina	~	14.02.00	13473	OS Grid N	176719

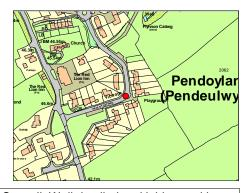




Row of 6 cottages built in 1817 as almshouses. No 1 rebuilt as school, now a dwelling. The cottages were of very basic one up, one down plus kitchen construction with a fireplace stair. There was no running water, but the use of a standpipe outside. In 1995, the cottages were extensively renovated. A large tablet on the north wall of the chancel of the parish church names the benefactors and describes the way in which the cottages were built for the poor of the parish.

Pendoylan					
Pendoylan - H	Heol S	t. Cattwg			
Treasure		2493			
Monument				OS Grid E	306086
Listed Building				OS Grid N	176615





Housing commisioned by former Rural District Council. Well detailed and laid out, with formal green to the North-West.

Pendoylan	
Pendoylan - Heol St. Cattwg - Telephone Call-Box	

 Treasure
 1125

 Monument
 □

 Listed Building
 ✓

 14.03.00
 13454

OS Grid E 306012 **OS Grid N** 176593





K6 type square, red kiosk of cast iron construction to the standard design of Giles Gilbert Scott, architect of London. Design introduced by the GPO in 1936; this example dates from the reign of Queen Elizabeth II. Foundry plate inscribed: "Carron Company, Stirlingshire". Domed roof with four lunettes containing embossed crowns over red lettered opals and ventilation slits. Raised surrounds to sides and door with marginal bars to horizontal glazing. Blank rear, moulded plinth. Listed for prominent location within Pendoylan Conservation Area.

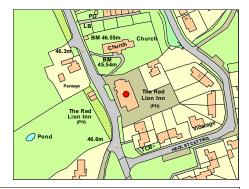
Pendoylan		
Pendoylan - Re	d Lion Inn	
_	4247	

Treasure 1347

Monument OS Grid E 305988

Listed Building OS Grid N 176651





T J Hopkins states that the length of time during which there has been an inn on the present site is unknown, but one has probably stood there for many centuries. The Alehouse Recognizances of 16 September 1824 show the innkeeper as being William Burton with Llewellyn Yorath of Llanharry standing surety. The censuses between 1841 and 1871 show the proprietor as Thomas Llewellyn, 'Agricultural Labourer' in 1841, 'Publican and Farmer of 20 acres' in 1851, 'Farmer of 32 acres and Publican' in 1861 and 'Farmer of 25 acres and Publican' in 1871. In 1881 and 1891 it was in the hands of David Williams 'Publican and Farmer of 60 acres'. It is now a local village inn with restaurant.

Davida davida is	
Pendoylan	
Outlying - Bethania Chapel	
Treasure 1321	
Monument	OS Grid E 305580
Listed Building	OS Grid N 177543
	Cougar We will sam





Presbyterian Church of Wales. The present building was completed in 1871, the foundation stone having been laid by Judge Gwilym Williams of Miskin Manor in 1870. The powerful and lasting effects of the 1859 revival necessitated a larger building than the prefabricated building in front of Clawdd Coch farmhouse which preceded it. One of the elders of the chapel was Mr William Evans of Tyfry who was the maternal grandfather of Dame Clara Novello Davies and great grandfather of Ifor Novello.

Pendoylan					
Outlying - Bol	goed				
Treasure		330			
Monument				OS Grid E	304150
Listed Building				OS Grid N	179647





Early C18 farmhouse with two-room plan, lobby entry, with additions uphill and byre downhill (now kitchen).

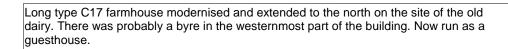
Pendoylan Outlying - Bryn Heligan Treasure Monument Us Grid E 305853 Listed Building Os Grid N 178246
Monument OS Grid E 305853
C16 farmhouse modernised. Small in filled medieval window in gable wall.
Pendoylan
Outlying - Caer Wigau Isaf
Treasure 325 Monument □ Listed Building 14.04.00 13596 0\$ Grid N 175788





Late 16th century single unit gable-end-entry farm house situated in a non-defensive position and with no evidence of fortification, though it has been proposed by Rees to be the site of a 14th century fortified manor house or castle with a church of the same date sited to the North-west. The present house is a stone rubble building forming an L-shaped plan with a modern extension to the Northwestern side. It retains square mullioned windows with dripstones on both floors of the Nnortheastern face, and one similar window on the Southwestern face.

Pendoylan							
Outlying - Cae	r Wig	au Uchaf					
Treasure		1227					
Monument					OS Grid E	306040	
Listed Building	✓	14.05.00		2211	OS Grid N	175475	
Long type farm platformed site north.	nhouse to th	e set in ope e east of the	n countryside Caer Wiga	e to south of u moated site	Pendoylan e. Modernis	Caer Wigau Uchaf Farr	to the
Pendoylan							
Outlying - Clav	wdd C	och Farmho	ouse				
Treasure Monument Listed Building		1			OS Grid E OS Grid N	305531 177713	
	I	1			Well Clawdd-coch Fa	57.3m Clawdd-coch Cottages	The Chester



Pendoylan
Outlying - Cooking Mound East of Tyn y Pwll (1 of 2)

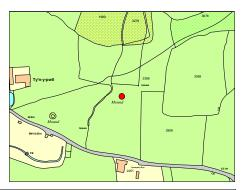
Treasure 2301

Listed Building

Monument ✓ 21/3261/GM365 (GLA)

OS Grid E 307195 **OS Grid N** 175663





A circular mound, 7.0m in diameter and 0.4m high, where fragments of burnt stone have been noted, having a stream running close by on the W.

Pendoylan

Outlying - Cooking Mound East of Tyn y Pwll (2 of 2)

Treasure 2302

Monument

21/3261/GM365 (GLA)

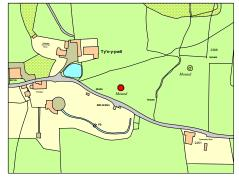
OS Grid E

307073

Listed Building

OS Grid N 175618





A circular mound, 11m in diameter and 0.5m high, set against a relict stream channel.

Pendoylan					
Outlying - Dyff	ryn M	lawr			
Treasure		1123			
Monument				OS Grid E	306320
Listed Building	✓	14.06.00	2212	OS Grid N	178033

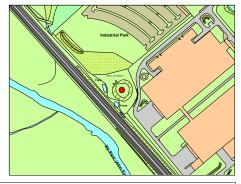




Two-storey farmhouse dating from the first half of the 17th century - modernised. Listed notwithstanding external alterations for the importance of the mid C17 interior which is unusually complete, with two original spiral stone stairs and internal joinery details.

Pendoylan				
Outlying - Feli	n Isaf	Mound		
Treasure Monument	✓	16 21/3272/GM370 (GLA)	OS Grid E	306068
Listed Building			OS Grid N	179267





Probable motte. A mound with a surrounding ditch is almost certainly a motte. The sides of the mound are steep and the height varies. Faint indication of an attached bailey found during survey work.

Pendoylan							
Outlying - Ffynnon Deilo (House)							
Treasure		1348					
Monument					OS Grid	E 306373	
Listed Building					OS Grid	N 175884	





Direct-entry 17th century house. Dated to 1693 by a cast iron fire-back. Now modernised and extended. Featuring projecting chimneys and fireplace-hoods; diagonal-cut stops on medium-chamfered ceiling timbers; gable-entry stone stairs without outshut, although this latter and the projecting chimney on the west end have been demolished in the modernisation work. It was at this house that Howell Harris, the great Welsh revivalist, was given hospitality when he visited the district in the years 1751 and 1752. Ffynnon Deilo spring rises in the garden, feeding an ornamental pond.

Treasure	1129		
Outlying - Llwyn Rhy	ddid		
Pendoylan			

Monument ☐ OS Grid E 304164

Listed Building ☑ 14.10.00 3026 OS Grid N 177772



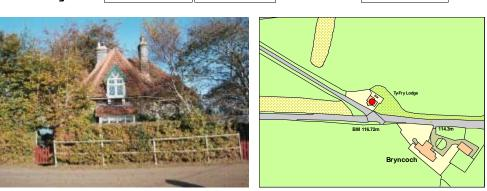


Good example of early 19th century gentry farmhouse set within landscaped parkland with serpentine driveway, now sub-divided into two dwellings. Formerly the principal farmhouse to the Hensol estate which was let by the Talbot family to Mr Samuel Richardson, High Sheriff of Glamorgan in 1798. Richardson was a great agricultural improver and it is likely that this commodious farmhouse dates from Richardson's occupancy. Listed grade II as a good example of an early C19th gentry farmhouse of unaltered and unextended plan, with important historic links to the Hensol estate.

Pendoylan	auddid Dara Camplay		
Outlying - Liwyn Rr	nyddid Barn Complex		
Treasure	2391		
Monument		OS Grid E	304242
Listed Building	14.10.00	3026 OS Grid N	177796
south of the comple	ex is a large mill pond w of the mill are still in pla	farm is arranged around a thich served the mill location. Listed as curtilage built	ed south west corner.
Pendoylan			
Outlying - Maes yr	Haul		
Treasure	326		
Monument \Box		OS Grid E	306465
Listed Building		OS Grid N	175932

Post-medieval direct-entry house with gable chimney and winding stair. Featuring lateralentry and stone stairs.

Pendoylan							
Outlying - Treh	edyn	House					
Treasure		331					
Monument					OS Grid E	306933	
Listed Building					OS Grid N	175620	
		pir l		Pol.		Tyray	© tourist
	ed. It i	s said to be	the birthpla	ce in 1761 d		. Has been exter greatest of Wels	
Pendoylan							
Outlying - Ty F	ry Lo	dge					
Treasure		1124					
Monument					OS Grid E	304884	
Listed Building	✓	14.11.00		3027	OS Grid N	176357	



Late C19th lodge to the Ty Fry Estate, situated adjacent to the entrance driveway to Ty Fry Farm and House. The property was the lodge to the country estate of the Insole family of The Court, Llandaff. One and a half storeys, constructed of local random rubble with Bathstone dressings and quoins, beneath a pitched roof of picturesque composition. Listed Grade II as a good example of an eclectic, picturesque lodge, retaining original fenestration and with definite architectural character.

Pendoylan				
Outlying - War				
Treasure	9			
Monument			OS Grid E	305607
Listed Building			OS Grid N	177307





This building was opened in approximately 1932 in memory of parishioners who had served in the first world war. The site is approximately equidistant from the hamlets of Pendoylan, Tre-Dodridge and Clawdd Coch. It was financed by a door-to door collection which raised a total of £87.00 It was refurbished with new external cladding both on the walls and the roof in 2000.