

Vale of Glamorgan County Treasures

Penllyn



Heritage Lottery Fund Suite 5A, Hodge House, Guildhall Place, Cardiff, CF10 1DY



Directorate of Economic and Environmental Regeneration, Docks Office, Barry Dock, Vale of Glamorgan, CF63 4RT



Conservation and Design Team, Docks Office, Barry Dock, Vale of Glamorgan, CF63 4RT



CADW
Welsh Assembly Government
Plas Carew
Unit 5/7 Cefn Coed
Parc Nantgarw
Cardiff
CF15 7QQ



Barry Community Enterprise Centre Skomer Road, Barry CF62 9DA

Civic Trust for Wales

Civic Trust for Wales 3rd Floor, Empire House, Mount Stuart Square Cardiff CF10 5FN



The Penarth Society 3 Clive Place, Penarth, CF64 1AU

Vale of Glamorgan County Treasures

Foreword

For many years now the recording and protection afforded to the historic environment has been bound within the provisions of a number legislative Acts of Parliament. Indeed, the Vale of Glamorgan has over 100 Scheduled Ancient Monuments, over 700 Listed Buildings and 38 Conservation Areas that are afforded statutory protection by legislation.

However, this system of statutory recognition, by its nature, only takes account of items of exceptional significance. Often there are locally important buildings that although acknowledged not to be of 'national' or 'exceptional' importance, are considered key examples of vernacular architecture or buildings, which have an important local history. It is these buildings which are often the main contributors to local distinctiveness, but which have to date, remained un-surveyed and afforded little recognition or protection.

The original County Treasures project was published by the then South Glamorgan County Council in the late 1970's. It was conceived as a locally adopted inventory of 'special features' in the former County area.

However, as a result of local government restructuring, the changes to local authority boundaries, as well as changes in responsibilities and funding mechanisms the survey was never completed, and as a consequence was not comprehensive in its coverage.

In the three decades that have passed since the original survey was attempted, the loss of a number of local buildings and landmarks, and the redevelopment of unprotected sites make the County Treasures project as relevant today as it was then. This publication is the culmination of the efforts of many individuals and groups who have been generously giving of their knowledge, time and commitment over a nearly ten year period, and without whom the County Treasures project would never have been possible. To all those involved, I extend my heart felt thanks in recognition of a job well done.

We should be proud, therefore, that this version of the County Treasures survey is complete, robust and comprehensive. It is in another respect even more valuable than its predecessor, in that this Inventory has not been compiled by the local authority, but by the communities of the Vale themselves.

Each of the 27 community areas within the Vale were surveyed by a volunteer workforce of local people, teachers, history society members, local Councillors and other interested individuals, who gave willingly and freely of their time to reveal and record the very many items that could conceivably be of architectural and historic interest; and which, further to detailed scrutiny, research and qualification, were considered worthy of inclusion. This inventory, therefore, more than any other provides an account of what is considered of local importance by local people.

The complete Treasures Inventory contains some 1200 entries. It contains a schedule giving the name of each treasure, its description, its current means of statutory protection (where relevant), a grid reference, map and photograph.

This 2007 Inventory should not however be seen as a 'final product', and although it indeed provides an excellent account and record at a fixed point in time, it also provides a framework for future additions and amendments, as more or new buildings become apparent, new information or change occurs.

It is hoped that the Vale of Glamorgan County Treasures Inventory will serve several purposes:

- It will stimulate local, and wider interest, and promote care and maintenance of identified treasures.
- It will act as a valuable educational resource, perhaps allowing local schoolchildren to research locally as well as nationally significant events and buildings.
- It will ensure that treasures are fully regarded in the planning process where they are threatened by development pressures.
- It will stimulate protectionist policies within forthcoming development plans and perhaps the recognition of further areas for statutory designation.

The Vale of Glamorgan Council, Cadw, The Civic Trust for Wales, The Penarth Society, and The Vale Council for Voluntary Services have supported this project.

Every attempt has been made to ensure that this document is as accurate as possible. The survey was undertaken between 2002 and 2007.

All content is © copyright of the Vale of Glamorgan Council and all rights are reserved.

All maps are © Crown copyright and all rights are reserved. Published by the Vale of Glamorgan Council under Licence No. 100023424 2007.

Rhagair

Ers llawer o flynyddoedd bellach, mae'r gwaith o gofnodi ac amddiffyn yr amgylchedd hanesyddol yn cael ei reoli o dan amodau nifer o ddeddfau seneddol. Mae dros 100 o Henebion Rhestredig, dros 700 o Adeiladau Rhestredig a 38 o Ardaloedd Cadwraeth ym Mro Morgannwg sy'n cael eu hamddiffyn o dan y gyfraith yn y modd yma.

Serch hynny, mae'n anochel bod system fel hon sydd wedi'i seilio ar gydnabyddiaeth statudol, yn rhoi ystyriaeth i eitemau o bwysigrwydd eithriadol yn unig. Mae hynny'n golygu bod llawer o adeiladau lleol sydd, er nad oes ganddynt unrhyw statws cenedlaethol nac eithriadol, yn dal yn nodedig am eu pensaernïaeth frodorol neu'n bwysig i hanes yr ardal. Yn amlach na pheidio, dyma'r union adeiladau sy'n rhoi cymeriad i ardal er na ddaeth neb i'w hadolygu erioed ac nad oes ganddynt fawr o statws na chynlluniau ar gyfer eu gwarchod.

Hen Gyngor Sir De Morgannwg oedd yn gyfrifol am brosiect gwreiddiol Trysorau'r Sir a gyhoeddwyd ar ddiwedd y 1970au. Bwriad y prosiect oedd llunio rhestr leol o'r holl nodweddion arbennig rhwng ffiniau'r hen sir.

Serch hynny, bu ad-drefnu llywodraeth leol, newid ffiniau awdurdodau lleol a newid cyfrifoldebau staff a threfniadau nawdd yn rhwystr i'r gwaith, ac am na chafodd yr arolwg ei gwblhau erioed, mae'r rhestr yn bell o fod yn gyflawn.

Yn ystod y tri degawd ers cynnal yr arolwg gwreiddiol, mae nifer o adeiladau a nodweddion lleol amlwg wedi diflannu, a safleoedd diamddiffyn wedi'u datblygu, sy'n golygu bod y prosiect yn fwy perthnasol heddiw nag erioed. Ffrwyth ymdrech nifer o unigolion a grwpiau ymroddgar a fu'n rhoi'n hael o'u hamser a'u gwybodaeth am bron i ddeng mlynedd, yw'r cyhoeddiad hwn. Heb eu cymorth, ni fuasai'n bosibl cynnal prosiect Trysorau'r Sir o gwbl, a hoffwn ddiolch o galon i bawb am ddod i ben â'r gwaith mor dda.

Mae pob rheswm i ni fod yn falch o'r fersiwn cyflawn, cadarn a chynhwysfawr hwn o'r arolwg ar Drysorau'r Sir. Mae'n fwy gwerthfawr fyth na'r un flaenorol hefyd am mai cymunedau'r Fro eu hunain a fu'n ei lunio'n hytrach na'r awdurdod lleol.

Cafodd pob un o'r 27 cymuned yn y Fro ei hadolygu gan dîm gwirfoddol o bobl leol, athrawon, aelodau cymdeithasau hanesyddol, Cynghorwyr lleol a rhai eraill â diddordeb yn y maes. Rhoesant yn hael o'u hamser heb dâl er mwyn dod o hyd i'r holl eitemau a allai fod o ddiddordeb pensaernïol neu hanesyddol, a'u cofnodi. Cafodd y rhai teilwng eu hychwanegu at y rhestr ar ôl llawer o waith ymchwil ac archwilio manwl. Dyma'r rhestr felly sy'n adlewyrchu orau'r eitemau sydd o bwys gan bobl yn eu hardaloedd eu hunain.

Mae 1200 o eitemau i gyd ar y rhestr drysorau gyflawn. Mae pob cofnod yn cynnwys enw'r eitem, disgrifiad ohoni, y ddarpariaeth sydd ar gael o dan y gyfraith ar gyfer ei gwarchod (pan fo hynny'n berthnasol), cyfeirnod grid, map a llun.

Serch hynny, ni ddylid ystyried rhestr 2007 yn rhestr gyflawn o bell ffordd. Er ei bod yn adroddiad ardderchog ar y sefyllfa ar adeg benodol, mae'n bwysig ei gweld hefyd fel fframwaith ar gyfer addasu'r rhestr wrth i'r sefyllfa newid neu i adeiladau neu wybodaeth newydd ddod i'r golwg.

Rydym yn gobeithio y bydd rhestr Trysorau Sir Bro Morgannwg yn:

- ennyn diddordeb y gymuned leol a'r gymuned ehangach yn y trysorau hyn ac yn annog pobl i ofalu amdanynt a'u cadw mewn cyflwr da.
- helpu'n sylweddol gydag addysg plant ysgol drwy roi cyfle iddynt ymchwilio i ddigwyddiadau ac adeiladau sydd o bwys lleol yn ogystal â chenedlaethol.
- sicrhau bod pob ystyriaeth yn cael ei rhoi i'r trysorau wrth gynllunio pan fo perygl i waith datblygu amharu arnynt.
- atgyfnerthu'r polisïau gwarchod yn y cynlluniau datblygu nesaf a helpu i sicrhau bod mwy o ardaloedd yn cael eu dynodi'n statudol.

Mae Cyngor Bro Morgannwg, Cadw, Ymddiriedolaeth Ddinesig Cymru, Cymdeithas Penarth a Chyngor Gwasanaethau Gwirfoddol y Fro i gyd wedi cefnogi'r prosiect hwn..

Gwnaethpwyd pob ymgais i sicrhau bod y ddogfen hon yn fanwl gywir.

Mae pob map yn cael ei ddiogelu gan hawlfraint y Goron (H) a chedwir pob hawl. Cyhoeddwyd y ddogfen gan Gyngor Bro Morgannwg o dan Rif Trwyddedu 100023424 2007.

List of Contributors

Steering Group Ray Caple (Chairman)

Audrey Poole

Graham Robertson

Richard Cole Nick Lloyd Gareth Kiddie

Community Volunteer Correspondent

Barry Alun Thomas

Gerald Gracey-Cox

Peta Goodwin
Paul Goodwin

Colwinston Robert Gwyn Thomas

Cowbridge Stan Lane

Dinas Powys Dr.Peter Elmes

Betti Digby

Robin Digby

Ewenny Cllr.Guy Shackell

Cllr.Lyn Ware

Llancarfan John Gunson

Llandough Cllr.Michael Edwards

Cllr.Brian Hill

Llandow Robert Gwyn Thomas

LlanfairHilary ThomasLlanganRay CapleLlanmaesNigel WilliamsLlantwit MajorVivian Kelly

Lyn Rees

Michaelston-le-Pit Joanne Powell
Penarth Dr.Sam Romaya

Audrey Poole
Bill Simpson
Diana Mead
Mike Evans

Pendoylan Dr.Edward Coles

Dr.Lisa Coles

Penllyn Ray Caple

Brian Gillard Cathie Brooks

Ann Jarvis

Peterston-super-Ely Dennis Nottage

Mike Ponting

Rhoose Barry Atkinson St.Athan Barry Atkinson

St.Brides Major Cllr.Pat Bevan Morgan

Cllr.Kathleen Mepham
Cllr.Peter Mepham

St.Donats John Morgan
St.Georges & St.Brides Maureen Glover
St.Nicholas Wendy Lowe

Suzanne Palmer

Sully Cllr.Raymond Cox

Cllr.Janice Bolland

Welsh St.Donats Liam Ginn

Vicky Pearce

Wenvoe Stephen Jones

Wick Cllr.Philip Thomas

Pauline Thomas

Other contributors Lindsay Cuddy

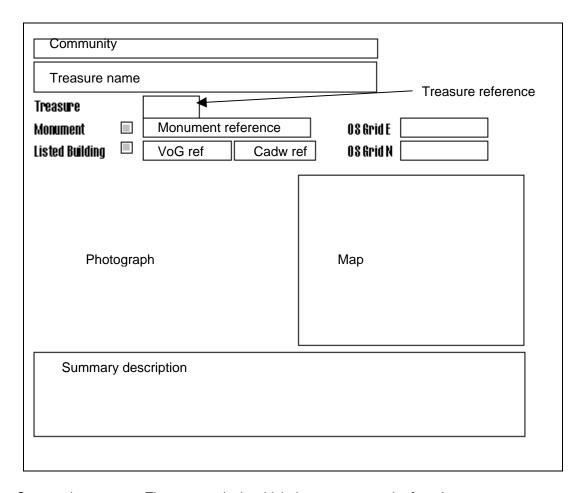
Sue Gell

Oliver Leonard Gareth Scott Bev Searle

Peter D J Thomas

Janet West Chris Williams

Explanation of entries



Community The community in which the treasure can be found

Treasure Name The name of the treasure. This is broken down to include the locality,

the street and the individual building where applicable.

Treasure Unique reference number for each treasure.

Reference

Monument Reference number given to scheduled monuments by Cadw.

Listed Building Reference numbers given to listed buildings by the Vale of Glamorgan

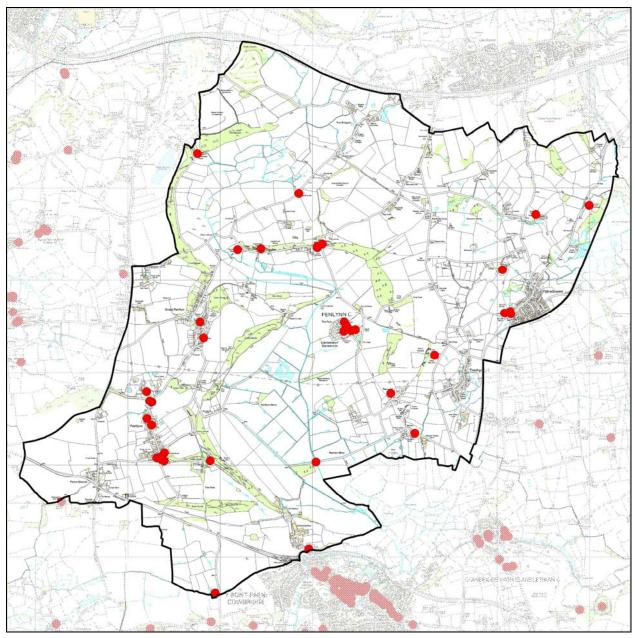
Council and Cadw.

OS Grid The eastings and northings of each treasure.

Photograph A photograph of each treasure.

Map A map of each treasure.

Summary A brief description of each treasure. Description



Penllyn

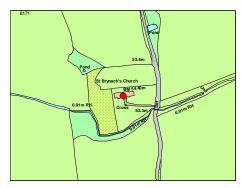


Penllyn	
City - Royal M	ail Post Box
Tnacoumo	177
Treasure	
Monument	
Listed Building	OS Grid N 178370
	d post-box, clearly displaying the letters V R, contained within the wall of the emains the only post-box in the village.
Penllyn City - The Old	Rectory
Treasure	2305
Monument	OS Grid E 299050
Listed Building	✓ 15.03.03 82692 OS Grid N 178356
	9642 Guart (disused) Fe Moore Fo Moore Fe Moore Fo
Built in c1855,	extended on the north and west sides in the late C20. It is not shown on

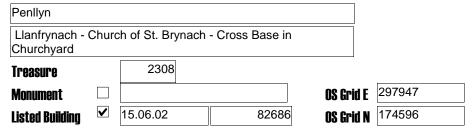
the1845 tithe map.

Penllyn					
Llanfrynach -	Chur	ch of St Brynach			
Treasure		1298			
Monument				OS Grid E	297944
Listed Building	✓	15.06.01	13164	OS Grid N	174609

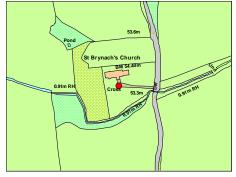




Church of stone and slate construction dedicated to St Brynach. The existing structure dates from C13 with later alterations and windows dating from C16 & C17. The Church, which remains relatively un-restored, contains many post medieval wall tablets and there are traces of wall painting. Archaeology within churchyard following damaged trees revealed traces of C13 / 14 domestic buildings.



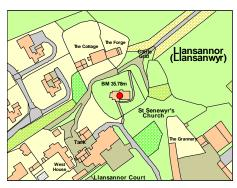




The base and socket stone are probably late C15 or early C16, the baluster and crown finial are probably C17. It is not known when it was completed in its present form.

Penllyn						
Llansannor - 0	Churc	h of St. Ser	newyr			
Treasure		161				
Monument					OS Grid E	299363
Listed Ruildina	✓	15.01.01		13162	NS Grid N	177507

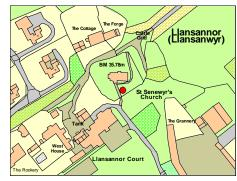




A C12 church which was rebuilt most recently in Elizabethan times, refurbished in Victorian times and rededicated in 1976. The church is a modest building of Early English style consisting of a chancel, nave, western tower with a gable on each face and South porch. Above the porch is a replica of the sundial crafted by Thomas Truman of Pant-y-Lliwyddfarm. Perhaps the most interesting feature inside the church is the circa C14 effigy located within the sanctuary. Other features include wall paintings uncovered in 1968 during restoration work.

Penllyn			
Llansannor - Ch	nurch of St. Senewyr - Cross		
Treasure	165		
Monument		Ne Cnid	299368





The large cross by the South Gate of Llansannor Church was restored in the early C20 but the base of the cross was present in the churchyard as early as the C13. The original cross is said to have been sited at St Mary Hill and linked with crosses at Llangan and Coychurch.

Penllyn	
Llansannor - Court Farm - Cartshed and Granary	

 Treasure
 1122

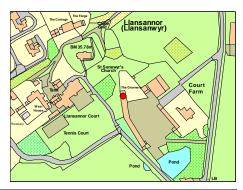
 Monument
 □

 Listed Building
 ✓

 15.01.07
 13462

OS Grid E 299416 **OS Grid N** 177454





Rubble building with slate roof. 5-bay interior has standard C19 kingpost roof with diagonal struts. The cart shed and granary is early C19.Included for group value with the Corn Barn as a well preserved range of farm buildings.

Penllyn

Llansannor - Court Farm - Tithe Barn

Treasure 178

Monument □
Listed Building ✓ 15.01.03 13461

OS Grid E 299462 **OS Grid N** 177465





This Grade II 8 bay barn with collared roof trusses was part of the Home Farm of Llansannor Court Estate and was valued at £20 in the Evaluation of Llansannor Parish Poor Rate in 1690. It is a substantial stone built corn barn with slate roof and high gable parapets. The barn is listed for its special interest as an unusually large example to have survived from this period in the Vale of Glamorgan.

Penllyn	
Llansannor - Crofta	
Treasure 342 Monument Listed Building	OS Grid E 301414 OS Grid N 178718
	2278 4284 5682 2278 81.20 1.20 1.20 1.20 1.20 1.20 1.20 1.20
House with stonewalls and slate roof. Two entries t stairs. C15 doorway arched with bullnosed stops. L original form.	
Penllyn	
Llansannor - Is-y-Coed Farm	



Treasure

Monument

169



298187

178334

OS Grid E

OS Grid N

Thought to date from around 1650 Is-y-Coed is one of the oldest farmhouses in Llansannor. Famous for its connections with Lewis Hopkin, the Bard. It also contains an unusual carved lintel commemorating Evan and Ann Williams who carried out a major refurbishment in 1730. Isycoed was originally built to a two-room plan with an entry behind the chimney, through an arched doorway to winding stairs. It has been extended at either end more than doubling its original size and now has slate roof and brick stacks.

Penllyn					
Llansannor - I	Llans	annor Court			
Treasure		56			
Monument				OS Grid	E 299349
Listed Building	✓	15.01.02	13137	OS Grid	N 177464





Llansannor Court was built by Richard Gwyn in the middle years of the reign of Queen Elizabeth I and until the mid C18th the house was a Gwyn family home. The Elizabethan manor house has a formal façade with a central porch and stoned mullioned windows. The hall is oak panelled with a carved frieze of strange animals. It has a fine renaissance style fireplace. The West wing was an earlier manor house probably C15, with a central stone staircase. Extended in the nineteenth century when it was purchased by Sir Joseph Bailey and in 1905 purchased by Herbert Watson.

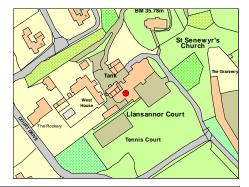
Penllyn	
Llansannor - I	Llansannor Court - West Wing
T	2202

 Treasure
 2303

 Monument
 OS Grid E
 299337

 Listed Building
 ✓
 15.01.05
 82694
 OS Grid N
 177446

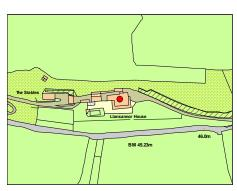




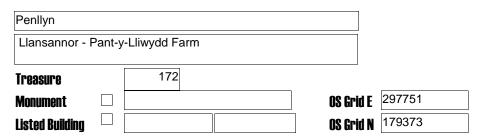
The history of this house should be read in conjunction with that of Llansannor Court of which it used to form a part. The house is principally C17 and later, especially late C19. It was separated off from Llansannor Court in 1979 and became a separate property.

Penllyn					
Llansannor - I	lansa	annor House			
Treasure		170			
Monument				OS Grid	E 298439
Listed Building	~	15.03.02	82689	OS Grid	N 178342

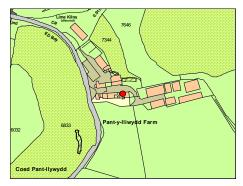




A large country residence built by local landowners, the Griffiths family. The house was renowned as one of the first in Glamorgan to use electricity, from a local generator, for lighting. A 'producer gas' system heated the house and associated buildings. The house contains an 'ice house' and extensive cellars where the original wet acid cells for servants' electric bells are found. A ram pump was installed to draw water from a pond in the Warren, the field below the house, to supply the stone tank on the steep hillside high above the house. The Hayes family installed a Walker pipe organ in1966 and the house was used for divine services during the redecoration of Llansannor Church.







The original farm on this site was owned by a leading figure in the parish and well-known historian, Thomas Truman (b 1713). Thomas Truman was the grandson of a Cromwellian soldier of fortune, Church Warden at Llansannor Church and, as a monumental stonemason designed and made a sundial which was installed above the front porch of Llansannor Church. The 1745 'Valuation of Farms of Llansannor for the Poor Rate' shows four farmsteads along the valley: Pant-y-Lliwydd Ucha; Isha; Ganol; Fach. Pant-y-Lliwydd, meaning Dyer's Valley, suggests a farm-linked cottage industry.

Penllyn	
Llansannor - The Cottage, Llansannor Court	

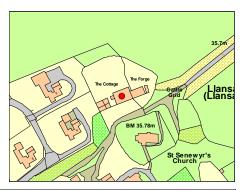
 Treasure
 2304

 Monument
 □

 Listed Building
 ✓

 15.01.06
 82691





299342

177546

OS Grid E

OS Grid N

A probably early C18 house, though the unevenly spaced windows could suggest the inclusion of earlier fabric. All the stonework appears the same, however, and the generous floor heights and the gable chimneys point to the C18. The house appears on the 1845 Tithe Map.

Penllyn - Castle Lodge Cottage

 Treasure
 1119

 Monument
 □
 OS Grid E
 297359

 Listed Building
 ✓
 15.02.03
 13433
 OS Grid N
 176063





'Tudorbethan' style entrance lodge to Penllyn Castle Estate, constructed by J Homfrey as part of the reconstruction of the estate between 1846-60. The lodge is built of Bridgend Sandstone and rubble construction with freestone dressings. Listed for its group value with Penllyn Castle and other listed features within the grounds.

Penllyn					
Penllyn - Cas	tle Lo	dge Ruin			
Treasure		1302			
Monument				OS Grid E	297344
Listed Ruilding				NS Grid N	176079





The ruined remains of C11 hall house. A masonry cross wall of a first floor hall and adjacent foundations in the garden of the Castle Lodge. Part of a group of medieval dwellings including C15 chapel of ease.

Penllyn

Penllyn - Church of St. John the Evangelist (Previously Chapel of Ease)

 Treasure
 1284

 Monument
 □
 OS Grid E
 297345

 Listed Building
 ✓
 15.02.09
 82683
 OS Grid N
 176921





C15 chapel of ease largely rebuilt in 1846 except for external walling. Features include stained glass windows by C Powell 1913 dedicated to Marian Homfrey, wife of John Homfrey who financed the reconstruction valued at £1100 in 1846. Chalice dated 1636 and octagonal font dated 1682, on rim of bowl, may have come from St. Brynach's.

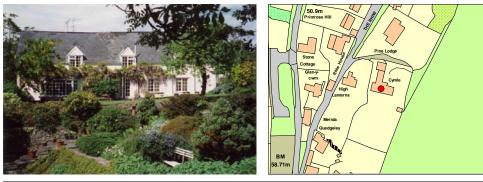
Penllyn					
Penllyn - Coffi	in Stiles				
Treasure		1276			
Monument				OS Grid E	297899
Listed Building				OS Grid N	174299





The Chapel of Penlline lies close to one mile north of the mother Church of St. Brynach where all parish burials take place. To facilitate carrying coffins along the direct footpath each stone boundary appears to have a stile comprising three stone piers on which to rest a standard coffin whilst bearers cross. The present stiles which were replaced by the Estate in the C19 reputedly replace the traditional form; the origin of which is not recorded.

Penllyn					
Penllyn - Cym	le				
Treasure		1288			
Monument				OS Grid E	297819
Listed Building				OS Grid N	177377



C16/17 stone cottage. Shown on the 1799 map as "Kimred" and also on the Tithe Map of 1846. The name means "on the edge of common land". The building originally comprised two rooms with central door and cross wall internal stack. Now much extended with later external stack. There is also a range of earlier barns at this site that are possibly medieval.

Penllyn		
Penllyn - Fferm Go	ch Pwll Meyrich Agricultural House	5
Treasure	1366	
Monument		NS Crid F 296933



Listed Building



178082

OS Grid N

A group of twenty houses built around three sides of village green (Fferm Goch) and ten houses at Pwll Meyrich. The houses were built with small agricultural holdings to provide potential employment opportunities for unemployed miners. Designed by T Alwyn Lloyd the scheme has architectural merit as well as social and political significance.

Penllyn		
Penllyn - Grea	at House	
Treasure Monument	1118 OS Gr	
Listed Building	✓ 15.02.01 13420 OS Gr	id N 176074





Three storey detached house with rubble walls and slate roof originally built as a two storey cottage with thatched roof. When the house was raised to three storeys the roof was changed to stone tile or slate and the windows changed to a Georgian style. The attached two storey house to the West was used as the village bake house and has C17 features. Also on the site is a large underground cistern for the collection of rainwater. The building was modernised in 1990, the front porch was added and re-roofed in slate.

Penllyn			
Penllyn - Old Scho	ol House		
Treasure	1280		
Monument \Box		0	S Grid E 297394
Listed Building 🔽	15.02.11	82693	S Grid N 176132
C19 cottage in cast	le grounds erected between	Great House Farm	BS 60. Extended in 1860-1900.
Penllyn			
Penllyn - Penllyn C	astle		
Treasure	1117		
Monument □ Listed Building ✓	15.02.02		S Grid N 297890 S Grid N 176045
		0 7500	Pening Cast Occ 1970 Coed y C

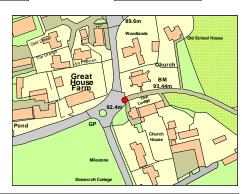
Late C18 mansion attached to and perhaps also embodying remains of mediaeval castle. The house frontage has cornice, embattled parapet, radiused angles, and hipped slate roof. The squared rubble battlemented tower is a mid Victorian water tower erected above stables which are C18. Internally the highly decorated reception rooms are a feature. The mansion has been continuously occupied since C11 by the following well known families; Norris, Turbervilles, Seys, Stradling, Mansell, Lady Veron, Gwinett, Villiers, Hayton (Clarendon), John Homfrey, Corry. Includes stable block with important internal fixtures.

Penllyn							
Penllyn - Penl Walls	llyn Ca	astle - Gate	es, Gatepiei	s and Bo	oundary		
Treasure		22					
Monument					OS Grid	ΙE	297351



15.02.05

~



OS Grid N 176074

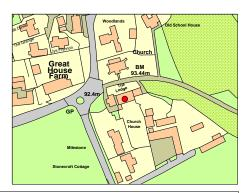
Ornate wrought iron gates of unique design, possibly by the architect Matthew Digby Wyatt. Constructed about 1860 together with the stonewalls that enclose the Chapel of Ease (St Johns Church) and Castle Lodge at the Penllyn Estate. Gateway feature includes freestone square gate piers with crenellated caps and finials.

13435

Penllyn Penllyn - Penllyn Castle - Penllyn Cottage

1120 **Treasure OS Grid E** 297372 Monument ✓ 15.02.04 **Listed Building** 13434 176065 OS Grid N

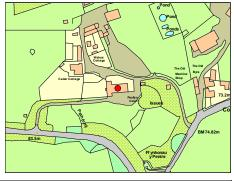




Probably later C18 with mid to late C19 alterations including heightening. 2-storey, 4-bay rubble front with slate roof (M-shaped) and rubble end chimney stacks.

Penllyn					
Penllyn - Penl	llyn Co	ourt			
Treasure		11			
Monument				OS Grid E	297200
Listed Building				OS Grid I	176796





Composite dwelling C17 to C19 with many outbuildings. The house served as the Manor for a division of the original family. First recorded owner was Morgan in C16, late owners were Deere, Salmon, Lewis and Homfray, each making substantial alteration.

Penllyn					
Penllyn - Villa	ge Fa	armhouse			
Treasure		1286			
Monument				OS Grid E	297256
Listed Building	~	15.02.07	13488	OS Grid N	176431



C17 stone built farmhouse end onto village street with Tudor arch, cross passage and dining hall to west. Original beams and underground main water cisterns. Oval moulded windows. The farmhouse was part of large self contained farm complex where the outbuildings have since been removed to allow new houses to be built.

Penllyn						
Penllyn - Villa	ge Ho	use				
Treasure		1285				
Monument				OS Grid E	297207	
Listed Building				OS Grid N	176502	





Cottage of C17 origin. Still retains projecting stair turret and stone staircase. Main walls are battered at base. Original beams and possible bread oven.

Penllyn				
Ystradowen -	Ash F	lall		
Treasure		1310		
Monument			OS Grid E	301055
Listed Building			OS Grid N	178116

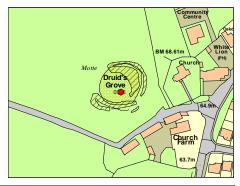




Double pile structure incorporated in building modernised in the C19 by Deere family. Originally built for Matthew Deare in 1745 by William Jones. Passed to Aubrey family about 1780 and via various owners to Owen family in 1866 and they held it to 1920, then via various owners to Phillips. In First World War it was a Red Cross Hospital. Landscaped garden of C19.

Penllyn				
Ystradowen -	Castl	e Mound		
Treasure		1307		
Monument	~	21/6069/GM228 (GLA)	OS Grid E	301089
Lietod Ruildina			NS Crid N	177649

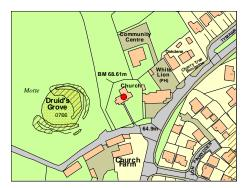




C12 Norman motte, 20ft high, 75ft diameter, with incomplete ditch. Attributed to the St. Quentin family who reputedly used the Tal y Fan site later. The site was associated with druidical ceremonies up to 1721. It is the second largest motte in Glamorgan and a rare example.

Penllyn						
Ystradowen - Church of St. Owain						
Treasure		1306				
Monument					OS Grid E	301137
Listed Building	✓	15.05.01	826	884	OS Grid N	177663

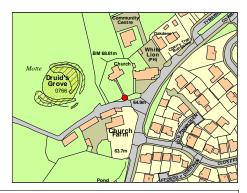




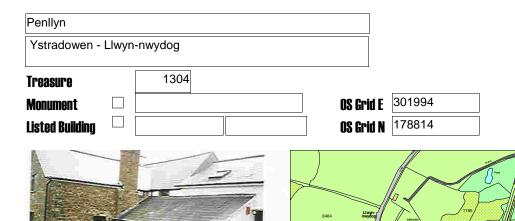
Recorded as a possession of Tewkesbury Abbey in 1173 the church was completely rebuilt in 1865 on the site of an earlier medieval church. Designed by the architect John Pritchard it was opened 1868. Features include stained glass of good quality and design. The pulpit is of classic design by Pritchard and Seddon.

Penllyn					
Ystradowen - Church of St. Owain - Churchyard Wall and Gates					
Treasure		2307			
Monument				OS Grid	E 301155
Listed Building	~	15.05.02	82685	OS Grid	N 177667





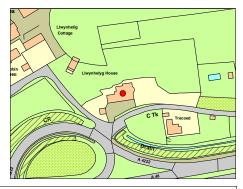
The churchyard is much older than the present church and circular churchyards are believed to be early in date. The surviving wall is, however, mostly Victorian, as are the gate piers and gates, and most of it probably dates from the rebuilding of the church in 1865-8.




Completely refurbished C17 two storey cottage with period features retained. Some C19 extensions and many C19 farm buildings adjacent. Now recently refurbished as a group of modern holding homes for letting.

Penllyn							
Outlying - Llwynhelig House							
Treasure		2306					
Monument				OS Grid E	298957		
Listed Buildina	✓	15.04.01	82690	OS Grid N	175088		





A probably C17 house in origin, but very completely rebuilt and enlarged in the early to mid C19 so as to give an external appearance only of that date, although the window spacing does give a clue to the two builds. It is shown in the present outline on the tithe map of 1839. The house has not been altered externally since the mid C19 except for the addition of a porch in circa 2000 which re-established a previously recorded feature of similar design.



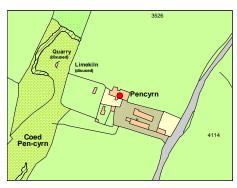




Bridge over the river Thaw that was erected in the 1860's when the marshes were drained and a new road constructed between Newton and Penllyn.

Penllyn					
Outlying - Pen	cyrn				
Treasure		1311			
Monument		1		OS Grid E	300319
Listed Building				OS Grid N	177189





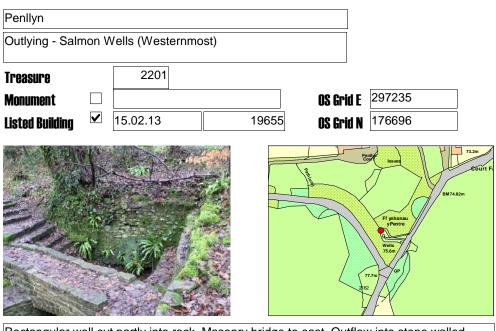
This is a largish sub regional cottage with lobby entry and back to back fireplaces facing entry. It has three rooms at ground floor and first floor. Fenestration has been changed with Victorian and C20 windows and brick but many original features retained. These include open stopped chamfered on ground floor, timber and reed mouldings to hall ceiling timbers. It retained some framed timber interior partitions. It has lateral entry stone stairs and bake oven built into fireplace.



Rectangular well covered by rubble hut circa 2m high, set into rising bank to rear. Flight of stone steps to left is part of the Millennium repairs. Outflow into stone walled channel.

Penllyn			
Outlying - Salmon V	Vells (Easternmost)		
Treasure	1121	_	
Monument \Box		OS Grid E	297259
Listed Building 🔽	15.02.08	19655 OS Grid N	176682
			BM 74.82m FF Inhonas

Group of three wells. In 1883 Dr William Salmon, concerned for the public health of the area, dedicated and conserved the wells to serve the public. A stone plaque bears the inscription, "Dwr Rhudd Yr Hollalluog Dduw" (Water, the Gift Of Almighty God). Two of the masonry well heads are above enclosed springs and probably date from C14 and C16. The central C16 wellhead has dedicatory niche for statue. The third well is a masonry enclosed basin and bridge above a spring constructed in 1911. The stonework was restored in 2000.



Rectangular well cut partly into rock. Masonry bridge to east. Outflow into stone walled channel.