

# Vale of Glamorgan County Treasures

Rhoose




Heritage Lottery Fund Suite 5A, Hodge House, Guildhall Place, Cardiff, CF10 1DY



Directorate of Economic and Environmental Regeneration, Docks Office, Barry Dock, Vale of Glamorgan, CF63 4RT



Conservation and Design Team, Docks Office, Barry Dock, Vale of Glamorgan, CF63 4RT



CADW
Welsh Assembly Government
Plas Carew
Unit 5/7 Cefn Coed
Parc Nantgarw
Cardiff
CF15 7QQ



Barry Community Enterprise Centre Skomer Road, Barry CF62 9DA

# Civic Trust for Wales

Civic Trust for Wales 3rd Floor, Empire House, Mount Stuart Square Cardiff CF10 5FN



The Penarth Society 3 Clive Place, Penarth, CF64 1AU

# Vale of Glamorgan County Treasures

### **Foreword**

For many years now the recording and protection afforded to the historic environment has been bound within the provisions of a number legislative Acts of Parliament. Indeed, the Vale of Glamorgan has over 100 Scheduled Ancient Monuments, over 700 Listed Buildings and 38 Conservation Areas that are afforded statutory protection by legislation.

However, this system of statutory recognition, by its nature, only takes account of items of exceptional significance. Often there are locally important buildings that although acknowledged not to be of 'national' or 'exceptional' importance, are considered key examples of vernacular architecture or buildings, which have an important local history. It is these buildings which are often the main contributors to local distinctiveness, but which have to date, remained un-surveyed and afforded little recognition or protection.

The original County Treasures project was published by the then South Glamorgan County Council in the late 1970's. It was conceived as a locally adopted inventory of 'special features' in the former County area.

However, as a result of local government restructuring, the changes to local authority boundaries, as well as changes in responsibilities and funding mechanisms the survey was never completed, and as a consequence was not comprehensive in its coverage.

In the three decades that have passed since the original survey was attempted, the loss of a number of local buildings and landmarks, and the redevelopment of unprotected sites make the County Treasures project as relevant today as it was then. This publication is the culmination of the efforts of many individuals and groups who have been generously giving of their knowledge, time and commitment over a nearly ten year period, and without whom the County Treasures project would never have been possible. To all those involved, I extend my heart felt thanks in recognition of a job well done.

We should be proud, therefore, that this version of the County Treasures survey is complete, robust and comprehensive. It is in another respect even more valuable than its predecessor, in that this Inventory has not been compiled by the local authority, but by the communities of the Vale themselves.

Each of the 27 community areas within the Vale were surveyed by a volunteer workforce of local people, teachers, history society members, local Councillors and other interested individuals, who gave willingly and freely of their time to reveal and record the very many items that could conceivably be of architectural and historic interest; and which, further to detailed scrutiny, research and qualification, were considered worthy of inclusion. This inventory, therefore, more than any other provides an account of what is considered of local importance by local people.

The complete Treasures Inventory contains some 1200 entries. It contains a schedule giving the name of each treasure, its description, its current means of statutory protection (where relevant), a grid reference, map and photograph.

This 2007 Inventory should not however be seen as a 'final product', and although it indeed provides an excellent account and record at a fixed point in time, it also provides a framework for future additions and amendments, as more or new buildings become apparent, new information or change occurs.

It is hoped that the Vale of Glamorgan County Treasures Inventory will serve several purposes:

- It will stimulate local, and wider interest, and promote care and maintenance of identified treasures.
- It will act as a valuable educational resource, perhaps allowing local schoolchildren to research locally as well as nationally significant events and buildings.
- It will ensure that treasures are fully regarded in the planning process where they are threatened by development pressures.
- It will stimulate protectionist policies within forthcoming development plans and perhaps the recognition of further areas for statutory designation.

The Vale of Glamorgan Council, Cadw, The Civic Trust for Wales, The Penarth Society, and The Vale Council for Voluntary Services have supported this project.

Every attempt has been made to ensure that this document is as accurate as possible. The survey was undertaken between 2002 and 2007.

All content is © copyright of the Vale of Glamorgan Council and all rights are reserved.

All maps are © Crown copyright and all rights are reserved. Published by the Vale of Glamorgan Council under Licence No. 100023424 2007.

## Rhagair

Ers llawer o flynyddoedd bellach, mae'r gwaith o gofnodi ac amddiffyn yr amgylchedd hanesyddol yn cael ei reoli o dan amodau nifer o ddeddfau seneddol. Mae dros 100 o Henebion Rhestredig, dros 700 o Adeiladau Rhestredig a 38 o Ardaloedd Cadwraeth ym Mro Morgannwg sy'n cael eu hamddiffyn o dan y gyfraith yn y modd yma.

Serch hynny, mae'n anochel bod system fel hon sydd wedi'i seilio ar gydnabyddiaeth statudol, yn rhoi ystyriaeth i eitemau o bwysigrwydd eithriadol yn unig. Mae hynny'n golygu bod llawer o adeiladau lleol sydd, er nad oes ganddynt unrhyw statws cenedlaethol nac eithriadol, yn dal yn nodedig am eu pensaernïaeth frodorol neu'n bwysig i hanes yr ardal. Yn amlach na pheidio, dyma'r union adeiladau sy'n rhoi cymeriad i ardal er na ddaeth neb i'w hadolygu erioed ac nad oes ganddynt fawr o statws na chynlluniau ar gyfer eu gwarchod.

Hen Gyngor Sir De Morgannwg oedd yn gyfrifol am brosiect gwreiddiol Trysorau'r Sir a gyhoeddwyd ar ddiwedd y 1970au. Bwriad y prosiect oedd llunio rhestr leol o'r holl nodweddion arbennig rhwng ffiniau'r hen sir.

Serch hynny, bu ad-drefnu llywodraeth leol, newid ffiniau awdurdodau lleol a newid cyfrifoldebau staff a threfniadau nawdd yn rhwystr i'r gwaith, ac am na chafodd yr arolwg ei gwblhau erioed, mae'r rhestr yn bell o fod yn gyflawn.

Yn ystod y tri degawd ers cynnal yr arolwg gwreiddiol, mae nifer o adeiladau a nodweddion lleol amlwg wedi diflannu, a safleoedd diamddiffyn wedi'u datblygu, sy'n golygu bod y prosiect yn fwy perthnasol heddiw nag erioed. Ffrwyth ymdrech nifer o unigolion a grwpiau ymroddgar a fu'n rhoi'n hael o'u hamser a'u gwybodaeth am bron i ddeng mlynedd, yw'r cyhoeddiad hwn. Heb eu cymorth, ni fuasai'n bosibl cynnal prosiect Trysorau'r Sir o gwbl, a hoffwn ddiolch o galon i bawb am ddod i ben â'r gwaith mor dda.

Mae pob rheswm i ni fod yn falch o'r fersiwn cyflawn, cadarn a chynhwysfawr hwn o'r arolwg ar Drysorau'r Sir. Mae'n fwy gwerthfawr fyth na'r un flaenorol hefyd am mai cymunedau'r Fro eu hunain a fu'n ei lunio'n hytrach na'r awdurdod lleol.

Cafodd pob un o'r 27 cymuned yn y Fro ei hadolygu gan dîm gwirfoddol o bobl leol, athrawon, aelodau cymdeithasau hanesyddol, Cynghorwyr lleol a rhai eraill â diddordeb yn y maes. Rhoesant yn hael o'u hamser heb dâl er mwyn dod o hyd i'r holl eitemau a allai fod o ddiddordeb pensaernïol neu hanesyddol, a'u cofnodi. Cafodd y rhai teilwng eu hychwanegu at y rhestr ar ôl llawer o waith ymchwil ac archwilio manwl. Dyma'r rhestr felly sy'n adlewyrchu orau'r eitemau sydd o bwys gan bobl yn eu hardaloedd eu hunain.

Mae 1200 o eitemau i gyd ar y rhestr drysorau gyflawn. Mae pob cofnod yn cynnwys enw'r eitem, disgrifiad ohoni, y ddarpariaeth sydd ar gael o dan y gyfraith ar gyfer ei gwarchod (pan fo hynny'n berthnasol), cyfeirnod grid, map a llun.

Serch hynny, ni ddylid ystyried rhestr 2007 yn rhestr gyflawn o bell ffordd. Er ei bod yn adroddiad ardderchog ar y sefyllfa ar adeg benodol, mae'n bwysig ei gweld hefyd fel fframwaith ar gyfer addasu'r rhestr wrth i'r sefyllfa newid neu i adeiladau neu wybodaeth newydd ddod i'r golwg.

Rydym yn gobeithio y bydd rhestr Trysorau Sir Bro Morgannwg yn:

- ennyn diddordeb y gymuned leol a'r gymuned ehangach yn y trysorau hyn ac yn annog pobl i ofalu amdanynt a'u cadw mewn cyflwr da.
- helpu'n sylweddol gydag addysg plant ysgol drwy roi cyfle iddynt ymchwilio i ddigwyddiadau ac adeiladau sydd o bwys lleol yn ogystal â chenedlaethol.
- sicrhau bod pob ystyriaeth yn cael ei rhoi i'r trysorau wrth gynllunio pan fo perygl i waith datblygu amharu arnynt.
- atgyfnerthu'r polisïau gwarchod yn y cynlluniau datblygu nesaf a helpu i sicrhau bod mwy o ardaloedd yn cael eu dynodi'n statudol.

Mae Cyngor Bro Morgannwg, Cadw, Ymddiriedolaeth Ddinesig Cymru, Cymdeithas Penarth a Chyngor Gwasanaethau Gwirfoddol y Fro i gyd wedi cefnogi'r prosiect hwn..

Gwnaethpwyd pob ymgais i sicrhau bod y ddogfen hon yn fanwl gywir.

Mae pob map yn cael ei ddiogelu gan hawlfraint y Goron (H) a chedwir pob hawl. Cyhoeddwyd y ddogfen gan Gyngor Bro Morgannwg o dan Rif Trwyddedu 100023424 2007.

### **List of Contributors**

Steering Group Ray Caple (Chairman)

**Audrey Poole** 

**Graham Robertson** 

Richard Cole Nick Lloyd Gareth Kiddie

Community Volunteer Correspondent

Barry Alun Thomas

Gerald Gracey-Cox

Peta Goodwin
Paul Goodwin

Colwinston Robert Gwyn Thomas

Cowbridge Stan Lane

Dinas Powys Dr.Peter Elmes

Betti Digby

Robin Digby

Ewenny Cllr.Guy Shackell

Cllr.Lyn Ware

Llancarfan John Gunson

Llandough Cllr.Michael Edwards

Cllr.Brian Hill

Llandow Robert Gwyn Thomas

LlanfairHilary ThomasLlanganRay CapleLlanmaesNigel WilliamsLlantwit MajorVivian Kelly

Lyn Rees

Michaelston-le-Pit Joanne Powell
Penarth Dr.Sam Romaya

Audrey Poole
Bill Simpson
Diana Mead
Mike Evans

Pendoylan Dr.Edward Coles

Dr.Lisa Coles

Penllyn Ray Caple

Brian Gillard Cathie Brooks

Ann Jarvis

Peterston-super-Ely Dennis Nottage

Mike Ponting

Rhoose Barry Atkinson St.Athan Barry Atkinson

St.Brides Major Cllr.Pat Bevan Morgan

Cllr.Kathleen Mepham
Cllr.Peter Mepham

St.Donats John Morgan
St.Georges & St.Brides Maureen Glover
St.Nicholas Wendy Lowe

Suzanne Palmer

Sully Cllr.Raymond Cox

Cllr.Janice Bolland

Welsh St.Donats Liam Ginn

Vicky Pearce

Wenvoe Stephen Jones

Wick Cllr.Philip Thomas

Pauline Thomas

Other contributors Lindsay Cuddy

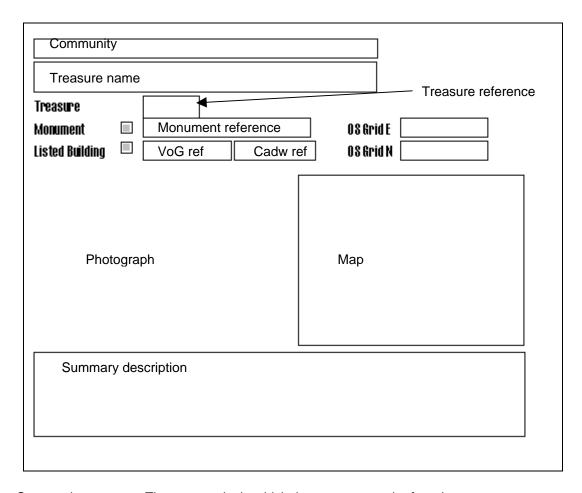
Sue Gell

Oliver Leonard Gareth Scott Bev Searle

Peter D J Thomas

Janet West Chris Williams

## **Explanation of entries**



Community The community in which the treasure can be found

Treasure Name The name of the treasure. This is broken down to include the locality,

the street and the individual building where applicable.

Treasure Unique reference number for each treasure.

Reference

Monument Reference number given to scheduled monuments by Cadw.

Listed Building Reference numbers given to listed buildings by the Vale of Glamorgan

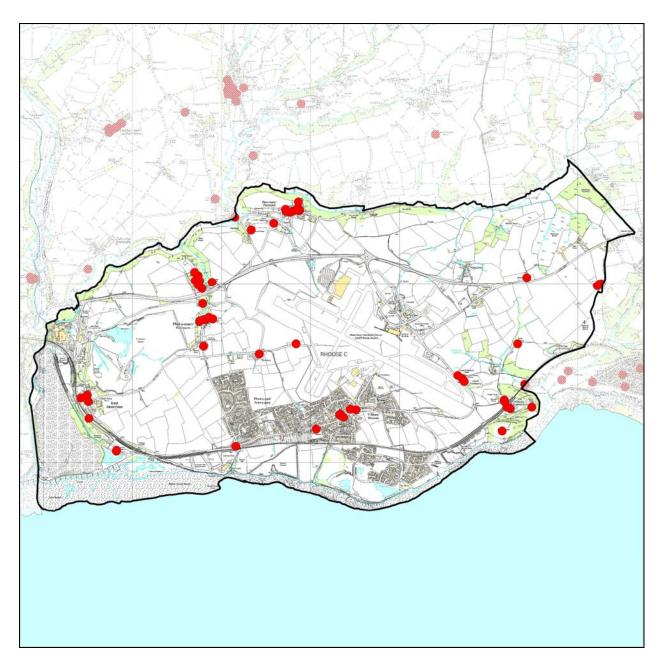
Council and Cadw.

OS Grid The eastings and northings of each treasure.

Photograph A photograph of each treasure.

Map A map of each treasure.

Summary A brief description of each treasure. Description



# Rhoose



Rhoose						
East Aberthav	w - Ab	erthaw Signal	Box			
Treasure		2313				
Monument					OS Grid E	303511
Listed Ruilding	<b>✓</b>	17.02.03		83145	As Grid N	166494

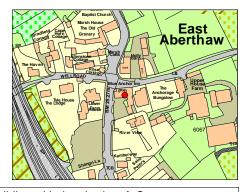




Standing on the platform of the demolished Aberthaw High Level station about 100m to the West of Station Terrace in East Aberthaw. Opened in 1897 as a part of the Vale of Glamorgan Railway from Barry to Bridgend, and this was incorporated into the Great Western Railway at the 1923 Grouping. This structure is a Barry Railway Type 2 signal box, a type individual to the Vale of Glamorgan Railway, and now one of only two of its kind surviving and in use (the other example is the Operator's Cabin of 1889 at the sliding bridge, Barry Docks). It still works the junctions and sidings for Aberthaw Cement Works and Aberthaw Power Station.

Rhoose							
East Aberthav	v - Blu	ie Anchor In	in				
Treasure		445				]	
Monument					OS Gr	id E	303504
Listed Building	<b>✓</b>	17.02.04		13614	OS Gr	id N	166682





Originally C14, thick walled two-storey rubble building with thatched roof. Casement windows, central pointed arched stone doorframe. Thatch roof destroyed by fire in 2004 but replaced on a like for like basis. Some original ceiling beams remain at ground floor. A very attractive building and a key component in East Aberthaw Conservation Area.

Rhoose East Aberthaw - Early Lime and Cement Works

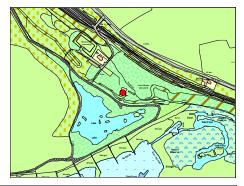
464 Treasure

21/3009/GM318 (GLA) **Monument ~ ✓ Listed Building** 

17.02.01 83144

**OS Grid E** 303815 **OS Grid N** | 166116





Built of local limestone rubble with red brick dressings to the openings and chimney, the works feature a large rectangular block with two kilns in line on the seaward side and the mill behind. Open from 1888 to 1926 bringing in a new scale of working to the lime industry. Aberthaw lime was famous for its hydraulic qualities. It was a 1 to 1 mixture of pozzolana and Aberthaw lime that was instrumental in the construction of the Eddystone lighthouse.

Rhoose East Aberthaw - Kilns at Early Lime and Cement Works

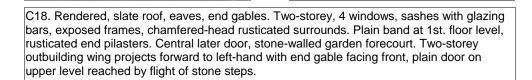
2312 **Treasure** 303821 **Monument** OS Grid E **~** 17.02.02 **Listed Building** 83152 **OS Grid N** 166137





The main limeworks was opened in 1888 but did not include these kilns which must have been added fairly soon afterwards. They ceased working in 1926. They brought a new scale of working to the lime industry which was a cottage industry in the area previously. Aberthaw lime had been famous for centuries, particularly for its eminently hydraulic qualities (of being able to set under very damp/wet conditions).

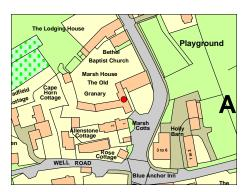
Rhoose			
East Aberthaw - Ma	rsh Cottages - Number	1 and 2	
Treasure	448		
Monument $\Box$		OS G	<b>rid E</b> 303475
Listed Building		OS G	<b>rid N</b> 166730
	a. Rendering on thick wane to No. 1. Of group var	all probably medieva	Bethef Bapits Church Marsh House The Old Granary Oldage Blue Anchor Inn Blue Anchor Inn But (PH) But (
Rhoose			
East Aberthaw - Ma	rsh House and Attache	d Garden Wall	
Treasure	446		
<b>Monument</b>		OS G	<b>rid E</b> 303490
Listed Building 🔽	17.02.06	13615 <b>0S G</b>	<b>rid N</b> 166756
		AP 5.25	Burton Terrace



East Aberthaw

Rhoose					
East Aberthav	v - Th	e Granary			
<b>Treasure</b>		1591			
Monument				OS Grid	<b>E</b> 304797
<b>Listed Building</b>	✓	17.02.05	83162	OS Grid	N 167301





Stone built, with quoins on gable end, entrance by the same gable. Extension on South elevation, rendering on gable and visible elevations.

Rhoose				
East Aberthav	w - Th	e Haven		
Treasure		447		
Monument			OS Grid E	303420
Listed Buildina			OS Grid N	166722





Two room, gable entry house with C18 third room, stone doorways, and winding stair, diagonal stops. Substantial modern, flat roofed extension.

Rhoose					
Fonmon - For	nmon	Castle			
Treasure		450			
Monument				OS Grid	<b>E</b> 304741
Listed Building	<b>✓</b>	17.03.01	13597	OS Grid	N 168090

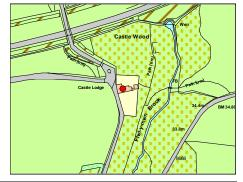




Late C12 "keep" and two C13 towers. C16-C17 extensions made to the North. The latter is mainly two storeys, roughcast, and has sash windows and battlements. Its importance architecturally and historically is recognised by its grade I listing.

Rhoose		
Fonmon - Fonmon Castle - Loc	dge Near Entrance	
Treasure 452		
Monument	OS Grid	<b>E</b> 304787
Listed Building	OS Grid	N 167784





Large farmhouse on the Fonmon Estate. The front has had extensions, mostly in-keeping with contemporary build, though the original part of the lodge has eyebrow mouldings both back and front. There may have been an extension in height over all to increase ceiling height. Three chimneys, suggest overall heating in most rooms.

Rhoose					
Fonmon - Fo	nmon	Castle - Retai	ning Walls at South	n Gardens	
Treasure		2316			
Monument				OS Grid E	304751
<b>Listed Building</b>	<b>✓</b>	17.03.05	83159	OS Grid N	168039
			4		





Probably mainly mid/late C19 in design, but incorporating earlier fragmentary walls from the Castle and from the late C17 'Keep Garden'. There have been alterations, additions and strengthening in the C20.

Rhoose								
Fonmon - Fo	nmon	Castle - St	ables					
Treasure		451						
Monument					0	S Grid E	304702	
Listed Ruilding	<b>✓</b>	17.03.02		13616	ſ	N hirî 2	168038	





Dating from circa 1500 and shown on the 1622 estate map. Converted to a stable block in the mid C18 and little altered since then. Built of local random lias limestone with dressed quoins. Also featues a medieval chimney which is thought to have been reused from East Orchard, St. Athan.

Rhoose						
Fonmon - Fo	nmon	Castle - Walls	of Walled Gardens			
Treasure		2315				
Monument				OS Grid E	304697	
Listed Building	<b>✓</b>	17.03.04	83164	OS Grid N	168107	





Probably mostly late C17, and a part of the 1656-85 improvements to the castle undertaken by Colonel Philip Jones and Oliver Jones, though they may incorporate some changes; and they have been repaired and extended in the C19. The outer walls of the main rectangle are the older part.

Rhoose	
Fonmon - Fon	non Castle - Watch Tower
Troseuro	449

**OS Grid E** 304779 **Monument** 17.03.03 13597 **Listed Building** OS Grid N





167950

Tall medieval rubble embattled tower, oblong in plan. Of two periods, the first is probably late C16 and the second late C18.

Rhoose							
Fonmon - Fo	nmon	Castle Garder	าร				
Treasure		2461					
Monument					OS Grid E	304588	
Listed Building	<b>✓</b>				OS Grid N	168148	
						Capti wods	of the latest and the
	cupied ich wa	since the med as once set in i	dieval perion its own gar	od. The grou den. Listed	unds incorpo Grade II in F	his ancient castle, trate an interesting Register of	
Rhoose							
Fonmon - For	mon	East Hall - aka	'Roseden	e' Cottage			
Treasure		453					
Monument					OS Grid E	304856	
Listed Building	<b>✓</b>	17.03.06		83151	OS Grid N	167629	
		121.10.1			Mary Mary	33.8m	

C17/C18, later alterations. Rendered, thatched roof with "eyebrows" over upper windows. Two-storey.

Rhoose	
Fonmon - Fonr	non Well
Treasure	2314
Monument	OS Grid E 304755
Listed Building	✓ 17.03.08 83153 OS Grid N 167589
	the first half of the C19 but really undatable. The basin is stained red as if high iron content.
Rhoose Fonmon - Roya	al Mail Post Box adjoining Village Pond
Treasure	1140
Monument	OS Grid E 304801
<b>Listed Building</b>	OS Grid N 167605
Victorion poet h	Spring  29.9m  Rose Dare  Wedside Formon  Chapter  La  La  La  La  La  La  La  La  La  L
victorian post b	ox set in wall adjacent to village pond.

Rhoose			
Fonmon - Woodho	ouse		
Thecaume	456		
Treasure Management	430	00 0-14 5	304892
Monument		OS Grid E	168023
Listed Building		OS Grid N	100023
		Figures 1 Cast 1 Weil Weil 1 Weil Weil 1	Catalia Grid
Rhoose Fonmon - Woodsi	ms of the dwelling are of C16		
1 Onlinon - Woodsi	ue Collage		
Treasure	1589		
Monument		OS Grid E	304863
Listed Building $\Box$		OS Grid N	167604
		Welf Tolk Tolk Tolk Tolk Tolk Tolk Tolk Tolk	Spring 23.5m Reac Lone  Fonm (Ffwl-y-r

Reversed 'L' shape cottage with thatched roof. Two fireplaces both on gables. Central entrance with detached roof. Rendered exterior throughout.

Rhoose					
Fontygary - K	enilwo	orth			
Treasure		1593			
Monument				OS Grid E	305422
<b>Listed Building</b>				OS Grid N	167215

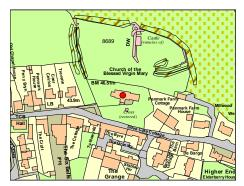




Stone built farmhouse with central entrance and porch. Roof tiles set in diamond style, porch appears to be added at a later date. Structure may have been increased in height at a later date.

Rhoose								
Penmark - Ch	urch	of St. Mary						
Treasure		435						
Monument						OS Grid	ΙE	305850
Listed Building	<b>✓</b>	17.05.01		13617	•	OS Grid	IN	168844





C12/13 origin, features mainly C15. Perpendicular. Nave, chancel, South porch, unbuttressed West tower, battlemented parapet, single perpendicular bell-chamber windows. Pointed-arch perpendicular windows, some restored, to nave and chancel. Churchyard cross consists of restored head, shaft and socket on base of 4 original square steps.

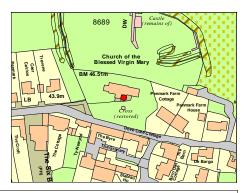
Rhoose	
Penmark - Church of St. Mary - Casberd Family Tomb in Churchyard	

Treasure 2317

Monument ☐ Listed Building ✓ 17.05.03 83146

**OS Grid N** 305851 **OS Grid N** 168840





The first death is recorded 1844 and the design would suggest that the memorial dates from very soon after that. The Rev. John Thomas Casberd was Vicar of Penmark 1799-1843 (see tablet in church).

Rhoose

Penmark - Church of St. Mary - Churchyard Cross

Treasure 436

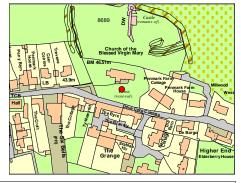
**Listed Building** 

Monument

17.05.02 83148

**OS Grid E** 305853 **OS Grid N** 168830





Modern base, socket stone and cross shaft set on medieval steps. An inscription on the socket stone records that in 1888 "these ancient steps were by subscription restored, and this cross set thereon, the old cross having disappeared from a date beyond living memory".

Rhoose	
Penmark - Church of St. Mary - Memorial to John and Mary Jenkins in Churchyard	

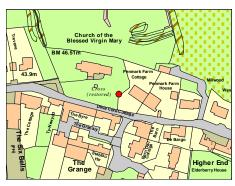
2318 Treasure

**Monument** 

✓ 17.05.04 83156 **Listed Building** 

305870 OS Grid E OS Grid N 168824





Probably erected very soon after the earliest inscribed death in 1854. A Bath stone ashlar memorial in the form of a Roman altar, surrounded by a coped stone square dwarf wall.

### Rhoose

Penmark - Church of St. Mary - Sarah Elizabeth Jones Memorial Cross in Churchyard

2319 Treasure

**Monument Listed Building** 

305873 OS Grid E 17.05.05 83161 168839 OS Grid N





This is an early example of Celtic Revival design in Wales and probably dates from immediately after the recorded death in 1869. The form of the cross is Celtic but the decoration is not.

Rhoose			
Penmark - Holly C	ottage		
Treasure	1585		
<b>Monument</b>		OS Grid	<b>1E</b> 305725
Listed Building $\Box$		OS Grid	168855
			nape





Central entrance cottage with Tudor style arched doorway. Two dormers either end of cottage with later alterations to rear. To the rear of the property is an interesting outbuilding - a single-storey bakehouse.

Rhoose								
Penmark - Ke	nson	Bridge						
Treasure		2320						
Monument					I	OS Grid E	305150	
Listed Building	<b>✓</b>	17.05.06		83154		OS Grid N	168750	





An early C19 bridge which appears to be as built except for minor repairs. Built of local limestone rubble with dressed voussoirs to the segmental arch ring. Narrow single span bridge which was originally more hump-backed but has been flattened out by the addition of a stone causeway at either end

Rhoose			
Penmark - Old	Vicarage		
Treasure	2435		
Monument		<b>OS Grid E</b> 305586	
Listed Building		<b>OS Grid N</b> 168683	
Estmos viscos de	e dating from C19.	House Platforms  BM 22.56m  BM 22.56m  The Old Vicar age  41.5m	Penmark
Rhoose			
Penmark - Per	nmark Castle		
Treasure Monument Listed Building	438 21/1836/GM229 (GLA)	OS Grid E 305862 OS Grid N 168920	
		Seaso a Carale of Carales of Cara	AMO WOJOO

Built by Sir Gilbert Umfreville who was one of the Norman Lords of Glamorgan given land after the conquest. Remains of medieval walling with two round towers. Many buried walls and banks and ditches. The Castle is referred to in 1362. In the West the curtain wall stands five metres. At its northern end is a circular tower of two-storeys with two angular turret-like features.

Rhoose					
Penmark - Pe	nmark	k Village Hall			
Treasure		441			
Monument				OS Grid E	305733
Listed Building				OS Grid N	168814





Built 1895. Formerly the village school used until 1931. Barge boarding, rendered. Round headed door opening, gable chimney.

Rhoose

Penmark - Telephone Call-Box in Centre of Village

 Treasure
 1141

 Monument
 □

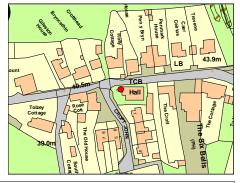
 Listed Building
 ✓

 17.05.07
 13450

 OS Grid F
 305734

 OS Grid N
 168819





Design introduced by the GPO in 1936 to the standard design of Giles Gilbert Scott, architect of London. This example may well have been installed after WWII.

Rhoose						
Penmark - Th	e Cott	age				
Treasure		1586				
Monument				OS Grid E	305794	
Listed Building				OS Grid N	168817	
C17 dwelling o	compri	sing hall, inner room	TCB		43.9m	Blessed Virgin M 5.51m  Chas (restored) Dove Con The Granary  The Granary
Rhoose Porthkerry - C	hurch	Farmhouse 'Glebe'	Farm			
Treasure		469				
Monument				OS Grid E	308178	
<b>Listed Building</b>	<b>✓</b>	17.06.03	83147	OS Grid N	166683	
1			Farm	Glebe Farm	BM 54.26m	

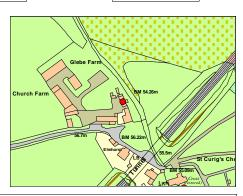




C16 farmhouse with Tudor doorways and staircase. Formerly the rectory but converted into a farmhouse when a new rectory was built in 1841, for the Revd Paul Ashmore.

Rhoose					
Porthkerry - C	hurch	n Farmhouse- Ou	tbuildings to Nor	th	
Treasure		2323			
Monument				OS Grid E	308173
Listed Building	<b>✓</b>	17.06.04	83157	OS Grid N	166699

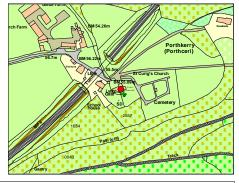




This was a late medieval detached kitchen which is probably contemporary with the main farmhouse. It was converted to a bakehouse probably in the mid C19 when the house stopped being the Rectory and became a farmhouse. It also had what is probably a donkey stable added to the North gable at that time. It was then converted again to a washhouse

Rhoose							
Porthkerry - Church of St. Curig							
Treasure		467					
Monument		1			OS Grid E	308236	
<b>Listed Building</b>	<b>✓</b>	17.06.01		13619	OS Grid N	166610	

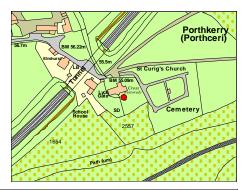




C13, chancel, nave, porch and embattled West tower. Much altered in 1867, when the building was re-roofed and the chancel arch re-built. Inside Holy water stoup and an oak rood screen of Tudor date, both relics of the pre-Reformation period. C17 monument in memory of Ronald Portrey, a physician. The churchyard contains a C15 cross.

Rhoose							
Porthkerry - Cross in Church of St. Curig							
<b>Treasure</b>		2322					
Monument				OS Grid E	308242		
Listed Building	<b>✓</b>	17.06.02	83149	OS Grid N	166601		





Probably C15 in origin and all the elements appear to be medieval, but the steps (and presumably the whole structure) have been taken down and rebuilt at a time unknown. This must have been after 1874 when it is recorded as having been blown down in a storm.

Rhoose
Porthkerry - Cwm Ciddy Farm Barn Conversion (No1)

 Treasure
 1139

 Monument
 □
 OS Grid E
 309204

 Listed Building
 ✓
 17.01.01
 13397
 OS Grid N
 167967





Cwm Ciddy Farm was built first in c1835 by Edward Romilly of Porthkerry House. This portion comprised the barn and wings round the South-west yard. The engine house and the eastern yard were added in c1858. No. 1 is part of the original build.

Rhoose					
Porthkerry - C					
Treasure		2310			
Monument				OS Grid E	309221
Listed Building	<b>✓</b>	17.01.02	83163	OS Grid N	167984





Cwm Ciddy Farm was built first in c1835 by Edward Romilly of Porthkerry House. This portion comprised the barn and wings round the South-west yard. The engine house and the eastern yard were added in c1858. No. 2 is mostly part of the original build.

Rhoose
Porthkerry - Cwm Ciddy Farm Barn Conversion (No3)
- 0044

 Treasure
 2311

 Monument
 □
 OS Grid E
 309241

 Listed Building
 ✓
 17.01.03
 83150
 OS Grid N
 168003

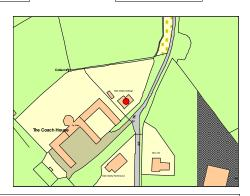




Cwm Ciddy Farm was built first in c1835 by Edward Romilly of Porthkerry House. This portion comprised the barn and wings round the South-west yard. The engine house and the eastern yard were added in c1858. No. 3 is mostly part of the second build.

Rhoose					
Porthkerry - C	wm C	Ciddy Farm Cottag	ge		
Treasure		473			
Monument				OS Grid E	309266
Listed Building	<b>✓</b>	17.01.04	13396	OS Grid N	168005





Mid C19 or earlier. One storey. Stonewalls. Slate gabled roof; bargeboard. Cast-iron windows with glazing bars, the centre portions opening; stone lintels. Centre door. A two-light window in Northeast gable end.

Rhoose							
Porthkerry - Lower Porthkerry Farm Cottage							
Treasure		477					
Monument						OS Grid E	307656
Listed Building	✓	17.04.01			19576	OS Grid N	166982

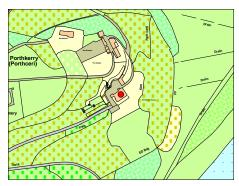




West part of building originated c1600 as two-unit end entry house, with hall and inner room. Extended later, probably in the mid C19 at the entry end (East) and extended again to incorporate the in-line barn since listing in 1998.

Rhoose				
Porthkerry - P				
Treasure	470			
Monument	1		OS Grid E	308484
Listed Building			OS Grid N	166621





1840. A Victorian mansion built by Edward, second son of Sir Samuel Romilly, the jurisconsultant, statesman and philanthropist.

Rhoose
Porthkerry - Porthkerry Viaduct (Partly in Barry Community)

Treasure		2321				
Monument				OS Grid E	308405	
Listed Buildina	<b>✓</b>	17.06.06	83158	OS Grid N	166872	





An impressive structure carrying two railway lines 110ft above the valley floor constructed in rock faced stone and comprising sixteen semi-circular headed arches with imposts and parapets. The viaduct spans Porthkerry Country Park and was built to connect Barry with collieries in Mid Glamorgan and to the agricultural region of the Vale. The line opened on 1st December 1897, but disaster struck on 10th January the following year when one of the piers slipped and that part of the line was closed at once. A loop line was made 2½ miles to the north and this was used while repairs were made. It was passed fit to use with goods trains on 8 January 1900, and passengers on 9 April 1900.

Rhoose						
Porthkerry - T	he Bu	ılwarks				
Treasure		472				
Monument	<b>✓</b>	21/1912/GM029 (GLA) R		OS Grid	<b>E</b> 308150	
Listed Buildina					OS Grid	N 166350





An Iron Age fortification, one of a series along the coast. Its ramparts enclose some 4 hectares and the western defences are well preserved. The site was excavated in 1968, and two buildings of the Roman period and one probably of the Iron Age period were discovered.

Rhoose	
Porthkerry - The Old Church House (The Old School)	

 Treasure
 468

 Monument
 □

 Listed Building
 ✓

 17.06.05
 13398

 OS Grid F
 308209

 0S Grid N
 166616





Large house with steep gables to all roofs. Plan is a 'T' shape with smaller extensions added, one of which is an entrance. Slate roofs throughout, rendered.

Prothkerry - Upper Porthkerry Farm Stables  Treasure  Probably contemporary with Upper Porthkerry Farm House with which it has group value.  Rhoose  Porthkerry - Upper Porthkerry Farmhouse  Treasure  Monument  Listed Building  Scrid E  307725  166908  Rhoose  Porthkerry - Upper Porthkerry Farmhouse  Treasure  474  Monument  Listed Building  17.04.02  13621  Scrid E  307702  Use Frid	Rhoose					
Rhoose Porthkerry - Upper Porthkerry Farmhouse  Treasure Monument Listed Building  OS Grid F  166908  Probably contemporary with Upper Porthkerry Farm House with which it has group value.  Rhoose Porthkerry - Upper Porthkerry Farmhouse  Treasure Monument Listed Building  17.04.02  13621  OS Grid F  307702  OS Grid N  166940		pper Porthkerry	Farm Stables			
Monument Listed Building  Rhoose Porthkerry - Upper Porthkerry Farmhouse  Treasure Monument Listed Building  Rhoose Porthkerry - Upper Porthkerry Farmhouse  Treasure Monument Listed Building  17.04.02  13621  08 Grid F  307702  08 Grid N  166940  166940	Treasure	475				
Rhoose Porthkerry - Upper Porthkerry Farm House with which it has group value.  Rhouse Treasure Monument Listed Building  17.04.02  13621  08 Grid F  307702 08 Grid N  166940					NS Grid F	307725
Probably contemporary with Upper Porthkerry Farm House with which it has group value.  Rhoose Porthkerry - Upper Porthkerry Farmhouse  Treasure Monument Listed Building 17.04.02 13621 08 Crid E 08 Crid N 166940						166908
Porthkerry - Upper Porthkerry Farmhouse  Treasure  Monument Listed Building  17.04.02  13621  OS Grid E  307702  OS Grid N  166940  Lower Porthkerry Farm  1000  1	Probably conte	emporary with U	oper Porthkern	ry Farm Hou	use with which	pook Portikerry Fryn Lower Porthkerry  10 10 10 10 10 10 10 10 10 10 10 10 10
Monument Listed Building  17.04.02  13621  OS Grid N  166940  Lower Porthkerry  Lower Porthkerry  Porthkerry  Porthkerry  Porthkerry  Porthkerry  Lower Porthkerry  Porthkerry  Recently rendered.	Porthkerry - U		-			
Listed Building 17.04.02 13621 0S Grid N 166940  Lower Porthkerry Farm  Tool					NS Crid F	307702
Lower Porthkerry Lower Porthkerry Farm  7000  Upper Porthkerry  Lower Porthkerry  Lower Porthkerry  Porthkerry  Lower Porthkerry  Lower Porthkerry  Lower Porthkerry  Lower Porthkerry  Lower Porthkerry  Rem  Lower Porthkerry  Lower Porthkerry  Rem  Lower Porthkerry  Lower Porthkerry  Rem  Lower Porthkerry  Lower Porth		<b>✓</b> 17.04.02		13621		
Many original features, including ceiling timbers.	Large multi-per	riod cottage with	thatched roof	f over all the	wer Porthkerry	Ower Porthkerry Farm 7000 7000 Upply Porthkerry Farm Upply Porthkerry Lower Porthkerry 1000 1000 1000 1000 1000 1000 1000 1

Rhoose						
Rhoose - Brer			- Lower Fai	m Cottage ar	nd	
Attached Gard	len W		T			
Treasure		2324				
Monument					OS Grid E	306335
Listed Building	✓	17.07.02		83155	OS Grid N	166541
				Par	The Bendy  The Three Thr	Fisher State of the Control of the C
A probably ear Farmhouse (q						med part of Lower
Rhoose	h	Dood Fo				
Rhoose - Fon	tygary	Road - Fo	ontygary Inn			
	tygary	Road - Fo	T			
Rhoose - Fon	tygary		T		OS Grid E	305158
Rhoose - Fon	tygary		T		OS Grid E OS Grid N	305158 166179
Rhoose - Fon  Treasure  Monument  Listed Building	tygary		T			
Rhoose - Fon  Treasure  Monument  Listed Building	NI TGARY INN	462			OS Grid N	
Rhoose - Fon  Treasure  Monument  Listed Building	NI TGARY INN	462		To The Late of the	OS Grid N	

Rhoose							
Rhoose - Font	tygary	Road - Lo	wer Fa	armhou	se		
Treasure Monument		457				OS Grid E	306329
Listed Building	<b>✓</b>	17.07.01			13428	OS Grid N	

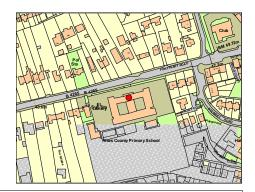




Probably early C19. Porch and dormers are C20 additions. Two stories with attic. Central entrance plan. Attached to Lower Farm Cottage (See 2324).

Rhoose						
Rhoose - Fon						
Treasure		2325				
Monument				OS Gri	d E	306063
<b>Listed Building</b>	<b>✓</b>	17.07.03	83160	OS Gri	d N	166371





Built in 1931 (inscription) and probably designed by D Pugh Jones, Glamorgan County Education Architect. One of an impressive series of Glamorgan County Council schools of the period.

Rhoose	
Rhoose - Fontygary Road - Rhoose Farm Ho	use
Treasure 1596 Monument	<b>OS Grid E</b> 306444
Listed Building U	<b>OS Grid N</b> 166605
AND STURY.	St. As.  St.
Stone built farmhouse. C17. Main house is Vio	ctorian.
Rhoose	
Rhoose - Fontygary Road - Village Pump	
Treasure 1592  Monument	<b>OS Grid E</b> 306369 <b>OS Grid N</b> 166505
Listed Building	OS Grid N 166505

3h C		
Rhoose - Greystone	es	
reasure	1594	
onument $\Box$		<b>OS Grid E</b> 306509
isted Building $\Box$		OS Grid N 166591
		St Arthur's Starthur's Stoneleigh Stoneleigh
	imney stack on north gabl	ed roof, catslide roof to north-east. Rendering le.
Outlying - The Highw	<i>r</i> ayman	
reasure	463	
onument $\Box$		<b>OS Grid E</b> 305839
isted Building $\ \Box$		<b>OS Grid N</b> 167328
Vis de Feren	no 200	
<b>在是自我的</b>		

Rhoose							
Outlying - Welf	ord Farm I	House					
Treasure		458					¬
Monument			11		OS Grid E	308428	
<b>Listed Building</b>					OS Grid N	168076	
		1 1					
farm outbuildin		iering, siate	e roor, ena g	ables. Forr	ns an imp	oortant group with	n the
Rhoose							
Outlying - Welf	ord Farm I	House - Ou	tbuildings				
Treasure		459				Г	¬
Monument			11		OS Grid E	308464	
<b>Listed Building</b>					OS Grid N	168069	
				Welfc	ord H		issues

