


# Vale of Glamorgan



#### Heritage Treftadaeth LOTTERY FUNDED ARIENNIR GAN Y LOTERI

VALE of GLAMORGAN







CADW



## **Civic Trust for Wales**



Heritage Lottery Fund Suite 5A, Hodge House, Guildhall Place, Cardiff, CF10 1DY

Directorate of Economic and Environmental Regeneration, Docks Office, Barry Dock, Vale of Glamorgan, CF63 4RT

Conservation and Design Team, Docks Office, Barry Dock, Vale of Glamorgan, CF63 4RT

CADW Welsh Assembly Government Plas Carew Unit 5/7 Cefn Coed Parc Nantgarw Cardiff CF15 7QQ

Barry Community Enterprise Centre Skomer Road, Barry CF62 9DA

Civic Trust for Wales 3rd Floor, Empire House, Mount Stuart Square Cardiff CF10 5FN

The Penarth Society 3 Clive Place, Penarth, CF64 1AU

# Vale of Glamorgan County Treasures

#### Foreword

For many years now the recording and protection afforded to the historic environment has been bound within the provisions of a number legislative Acts of Parliament. Indeed, the Vale of Glamorgan has over 100 Scheduled Ancient Monuments, over 700 Listed Buildings and 38 Conservation Areas that are afforded statutory protection by legislation.

However, this system of statutory recognition, by its nature, only takes account of items of exceptional significance. Often there are locally important buildings that although acknowledged not to be of 'national' or 'exceptional' importance, are considered key examples of vernacular architecture or buildings, which have an important local history. It is these buildings which are often the main contributors to local distinctiveness, but which have to date, remained un-surveyed and afforded little recognition or protection.

The original County Treasures project was published by the then South Glamorgan County Council in the late 1970's. It was conceived as a locally adopted inventory of 'special features' in the former County area.

However, as a result of local government restructuring, the changes to local authority boundaries, as well as changes in responsibilities and funding mechanisms the survey was never completed, and as a consequence was not comprehensive in its coverage.

In the three decades that have passed since the original survey was attempted, the loss of a number of local buildings and landmarks, and the redevelopment of unprotected sites make the County Treasures project as relevant today as it was then. This publication is the culmination of the efforts of many individuals and groups who have been generously giving of their knowledge, time and commitment over a nearly ten year period, and without whom the County Treasures project would never have been possible. To all those involved, I extend my heart felt thanks in recognition of a job well done.

We should be proud, therefore, that this version of the County Treasures survey is complete, robust and comprehensive. It is in another respect even more valuable than its predecessor, in that this Inventory has not been compiled by the local authority, but by the communities of the Vale themselves.

Each of the 27 community areas within the Vale were surveyed by a volunteer workforce of local people, teachers, history society members, local Councillors and other interested individuals, who gave willingly and freely of their time to reveal and record the very many items that could conceivably be of architectural and historic interest; and which, further to detailed scrutiny, research and qualification, were considered worthy of inclusion. This inventory, therefore, more than any other provides an account of what is considered of local importance by local people.

The complete Treasures Inventory contains some 1200 entries. It contains a schedule giving the name of each treasure, its description, its current means of statutory protection (where relevant), a grid reference, map and photograph.

This 2007 Inventory should not however be seen as a 'final product', and although it indeed provides an excellent account and record at a fixed point in time, it also provides a framework for future additions and amendments, as more or new buildings become apparent, new information or change occurs.

It is hoped that the Vale of Glamorgan County Treasures Inventory will serve several purposes:

- It will stimulate local, and wider interest, and promote care and maintenance of identified treasures.
- It will act as a valuable educational resource, perhaps allowing local schoolchildren to research locally as well as nationally significant events and buildings.
- It will ensure that treasures are fully regarded in the planning process where they are threatened by development pressures.
- It will stimulate protectionist policies within forthcoming development plans and perhaps the recognition of further areas for statutory designation.

The Vale of Glamorgan Council, Cadw, The Civic Trust for Wales, The Penarth Society, and The Vale Council for Voluntary Services have supported this project.

Every attempt has been made to ensure that this document is as accurate as possible. The survey was undertaken between 2002 and 2007.

All content is © copyright of the Vale of Glamorgan Council and all rights are reserved.

All maps are © Crown copyright and all rights are reserved. Published by the Vale of Glamorgan Council under Licence No. 100023424 2007.

#### Rhagair

Ers llawer o flynyddoedd bellach, mae'r gwaith o gofnodi ac amddiffyn yr amgylchedd hanesyddol yn cael ei reoli o dan amodau nifer o ddeddfau seneddol. Mae dros 100 o Henebion Rhestredig, dros 700 o Adeiladau Rhestredig a 38 o Ardaloedd Cadwraeth ym Mro Morgannwg sy'n cael eu hamddiffyn o dan y gyfraith yn y modd yma.

Serch hynny, mae'n anochel bod system fel hon sydd wedi'i seilio ar gydnabyddiaeth statudol, yn rhoi ystyriaeth i eitemau o bwysigrwydd eithriadol yn unig. Mae hynny'n golygu bod llawer o adeiladau lleol sydd, er nad oes ganddynt unrhyw statws cenedlaethol nac eithriadol, yn dal yn nodedig am eu pensaernïaeth frodorol neu'n bwysig i hanes yr ardal. Yn amlach na pheidio, dyma'r union adeiladau sy'n rhoi cymeriad i ardal er na ddaeth neb i'w hadolygu erioed ac nad oes ganddynt fawr o statws na chynlluniau ar gyfer eu gwarchod.

Hen Gyngor Sir De Morgannwg oedd yn gyfrifol am brosiect gwreiddiol Trysorau'r Sir a gyhoeddwyd ar ddiwedd y 1970au. Bwriad y prosiect oedd llunio rhestr leol o'r holl nodweddion arbennig rhwng ffiniau'r hen sir.

Serch hynny, bu ad-drefnu llywodraeth leol, newid ffiniau awdurdodau lleol a newid cyfrifoldebau staff a threfniadau nawdd yn rhwystr i'r gwaith, ac am na chafodd yr arolwg ei gwblhau erioed, mae'r rhestr yn bell o fod yn gyflawn.

Yn ystod y tri degawd ers cynnal yr arolwg gwreiddiol, mae nifer o adeiladau a nodweddion lleol amlwg wedi diflannu, a safleoedd diamddiffyn wedi'u datblygu, sy'n golygu bod y prosiect yn fwy perthnasol heddiw nag erioed. Ffrwyth ymdrech nifer o unigolion a grwpiau ymroddgar a fu'n rhoi'n hael o'u hamser a'u gwybodaeth am bron i ddeng mlynedd, yw'r cyhoeddiad hwn. Heb eu cymorth, ni fuasai'n bosibl cynnal prosiect Trysorau'r Sir o gwbl, a hoffwn ddiolch o galon i bawb am ddod i ben â'r gwaith mor dda.

Mae pob rheswm i ni fod yn falch o'r fersiwn cyflawn, cadarn a chynhwysfawr hwn o'r arolwg ar Drysorau'r Sir. Mae'n fwy gwerthfawr fyth na'r un flaenorol hefyd am mai cymunedau'r Fro eu hunain a fu'n ei lunio'n hytrach na'r awdurdod lleol.

Cafodd pob un o'r 27 cymuned yn y Fro ei hadolygu gan dîm gwirfoddol o bobl leol, athrawon, aelodau cymdeithasau hanesyddol, Cynghorwyr lleol a rhai eraill â diddordeb yn y maes. Rhoesant yn hael o'u hamser heb dâl er mwyn dod o hyd i'r holl eitemau a allai fod o ddiddordeb pensaernïol neu hanesyddol, a'u cofnodi. Cafodd y rhai teilwng eu hychwanegu at y rhestr ar ôl llawer o waith ymchwil ac archwilio manwl. Dyma'r rhestr felly sy'n adlewyrchu orau'r eitemau sydd o bwys gan bobl yn eu hardaloedd eu hunain.

Mae 1200 o eitemau i gyd ar y rhestr drysorau gyflawn. Mae pob cofnod yn cynnwys enw'r eitem, disgrifiad ohoni, y ddarpariaeth sydd ar gael o dan y gyfraith ar gyfer ei gwarchod (pan fo hynny'n berthnasol), cyfeirnod grid, map a llun.

Serch hynny, ni ddylid ystyried rhestr 2007 yn rhestr gyflawn o bell ffordd. Er ei bod yn adroddiad ardderchog ar y sefyllfa ar adeg benodol, mae'n bwysig ei gweld hefyd fel fframwaith ar gyfer addasu'r rhestr wrth i'r sefyllfa newid neu i adeiladau neu wybodaeth newydd ddod i'r golwg.

Rydym yn gobeithio y bydd rhestr Trysorau Sir Bro Morgannwg yn:

- ennyn diddordeb y gymuned leol a'r gymuned ehangach yn y trysorau hyn ac yn annog pobl i ofalu amdanynt a'u cadw mewn cyflwr da.
- helpu'n sylweddol gydag addysg plant ysgol drwy roi cyfle iddynt ymchwilio i ddigwyddiadau ac adeiladau sydd o bwys lleol yn ogystal â chenedlaethol.
- sicrhau bod pob ystyriaeth yn cael ei rhoi i'r trysorau wrth gynllunio pan fo perygl i waith datblygu amharu arnynt.
- atgyfnerthu'r polisïau gwarchod yn y cynlluniau datblygu nesaf a helpu i sicrhau bod mwy o ardaloedd yn cael eu dynodi'n statudol.

Mae Cyngor Bro Morgannwg, Cadw, Ymddiriedolaeth Ddinesig Cymru, Cymdeithas Penarth a Chyngor Gwasanaethau Gwirfoddol y Fro i gyd wedi cefnogi'r prosiect hwn..

Gwnaethpwyd pob ymgais i sicrhau bod y ddogfen hon yn fanwl gywir.

Mae pob map yn cael ei ddiogelu gan hawlfraint y Goron (H) a chedwir pob hawl. Cyhoeddwyd y ddogfen gan Gyngor Bro Morgannwg o dan Rif Trwyddedu 100023424 2007.

#### **List of Contributors**

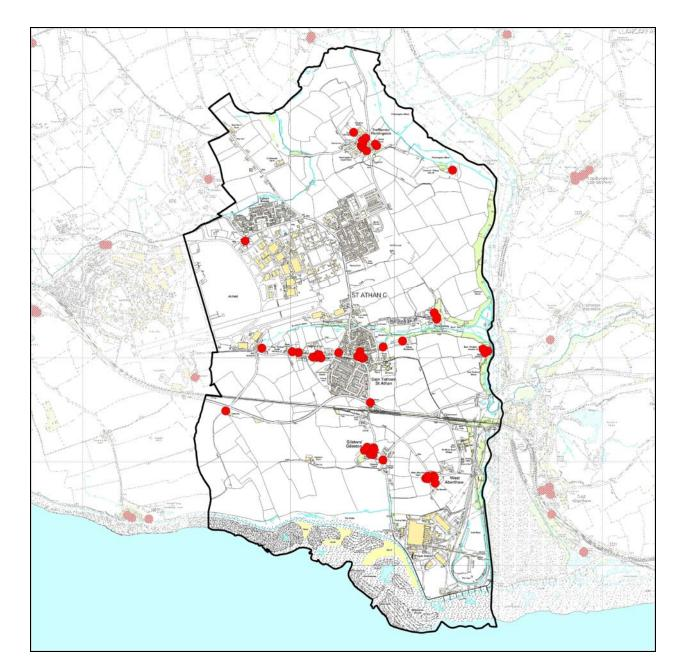
Steering Group	Ray Caple (Chairman) Audrey Poole Graham Robertson Richard Cole Nick Lloyd Gareth Kiddie
Community	Volunteer Correspondent
Barry	Alun Thomas
	Gerald Gracey-Cox
	Peta Goodwin
	Paul Goodwin
Colwinston	Robert Gwyn Thomas
Cowbridge	Stan Lane
Dinas Powys	Dr.Peter Elmes
	Betti Digby
	Robin Digby
Ewenny	Cllr.Guy Shackell
	Cllr.Lyn Ware
Llancarfan	John Gunson
Llandough	Cllr.Michael Edwards
	Cllr.Brian Hill
Llandow	Robert Gwyn Thomas
Llanfair	Hilary Thomas
Llangan	Ray Caple
Llanmaes	Nigel Williams
Llantwit Major	Vivian Kelly
	Lyn Rees
Michaelston-le-Pit	Joanne Powell
Penarth	Dr.Sam Romaya
	Audrey Poole
	Bill Simpson
	Diana Mead
	Mike Evans
Pendoylan	Dr.Edward Coles
	Dr.Lisa Coles

Penllyn	Ray Caple
	Brian Gillard
	Cathie Brooks
	Ann Jarvis
Peterston-super-Ely	Dennis Nottage
	Mike Ponting
Rhoose	Barry Atkinson
St.Athan	Barry Atkinson
St.Brides Major	Cllr.Pat Bevan Morgan
	Cllr.Kathleen Mepham
	Cllr.Peter Mepham
St.Donats	John Morgan
St.Georges & St.Brides	Maureen Glover
St.Nicholas	Wendy Lowe
	Suzanne Palmer
Sully	Cllr.Raymond Cox
	Cllr.Janice Bolland
Welsh St.Donats	Liam Ginn
	Vicky Pearce
Wenvoe	Stephen Jones
Wick	Cllr.Philip Thomas
	Pauline Thomas
Other contributors	Lindsay Cuddy
	Sue Gell
	Oliver Leonard
	Gareth Scott
	Bev Searle
	Peter D J Thomas
	Janet West
	Chris Williams

### **Explanation of entries**

Community	
Treasure name	Treasure reference
Treasure Monument   Monument Monument reference   Listed Building VoG ref Cadwing	OS Grid E
Photograph	Мар
Summary description	

Community	The community in which the treasure can be found
Treasure Name	The name of the treasure. This is broken down to include the locality,
	the street and the individual building where applicable.
Treasure	Unique reference number for each treasure.
Reference	
Monument	Reference number given to scheduled monuments by Cadw.
Listed Building	Reference numbers given to listed buildings by the Vale of Glamorgan
	Council and Cadw.
OS Grid	The eastings and northings of each treasure.
Photograph	A photograph of each treasure.
Мар	A map of each treasure.
Summary Description	A brief description of each treasure.



St Athan




St Athan					
Eglwys Brewis - Ch	urch of St. Brise				
Treasure	661		00 0-id F	300562	
Monument Listed Building	18.05.01	13142	OS Grid E OS Grid N		
			St Browies Ch Bit 48.90m	-46.3m	
Interesting small chu Square stone castell font and inscriptions	lated bell-cot at V				)
L					

St Athan			
Flemingston - "Y H	en Fferm Dy"		
Treasure	1574		
Monument		OS Grid E	301720
Listed Building 🛛 🗹	18.06.07	25605 <b>OS Grid N</b>	170116
Earm Building C47		Cader Idris BM 46.96m	40.5m
Farm Building C17 i rendered and painte	in origin but remodelled in ed.	n the C18 and C19 buil	t of local rubble,

St Athan							
Flemingston -	Chur	ch of St. Michae	I the Arcl	hangel			
Treasure		662					
Monument					OS Grid E	301693	
Listed Building	$\checkmark$	18.06.01		83115	OS Grid N	170065	
					Cader Idris	Flemingstone Court Farm	
Stone church v some good C1		late roof on C11 tures.	foundatio	ons. Much	restored in t	he C19. Still re	tains

St Athan		
Flemingston - Flemingston Court Farr	n	
Treasure 660		
Monument 🗆	OS Gri	d E 301693
Listed Building 🔽 18.06.02	13130 <b>os gr</b> i	d N 170023
		Horn Carl Carl Carl Carl Carl Carl Carl Carl
C16. Rubble, recently rough cast, slate	e roof, eaves, end gables.	stone end stacks and tall


C16. Rubble, recently rough cast, slate roof, eaves, end gables, stone end stacks and tall square font stack on exposed chimney breast. Two storey, 4 windows, 2-light casements with moulded stone mullions, 4-centred lights, drip-moulds. Moulded pointed-arch stone doorframe. Some similar windows in rear.



Mid C19 planned farmyard group including an earlier C19 barn serving the C16 Flemingston Court; the lower ranges are contemporary with similar model farm complexes in the Vale of Glamorgan; modern alterations.Included for group value with Flemingston Court.

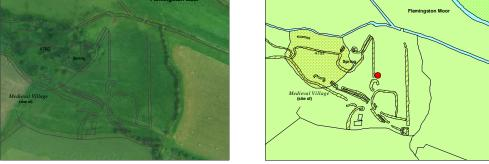
St Athan		
Flemingston - Flemingston Court Farm - D	Detached Kitchen	
Treasure 2332		
Monument 🗆	OS Grid E	301679
Listed Building 🔽 18.06.03	83117 <b>OS Grid N</b>	170043
	ader idris Bingri Ivys	Flemingstone Court Farm Penningstone Court Farm Penningstone Court Farm

Early C16 detached kitchen contemporary with the main house. The kitchen was probably moved into the house in the later C17 when the existing north wing was built, and this one declined in use, perhaps to a bakehouse. Its more recent use is not known but it has been re-roofed and the chimney removed. Very similar in appearance to the detached kitchen at Church Farm, Porthkerry (qv Rhoose Community).



The date of this building is probably contemporary with the main house and is from the first half of the C16, and the secondary building also appears to be C16 or possibly early C17. There is no evidence of any new building after that date. If the house part was indeed a pre-Reformation rectory it may have been downgraded at that time or perhaps became something like the steward or farm manager's house. It is not known when the process of ruination and stone robbing began, but it was clearly long ago, and it seems unlikely that it continued as the Rectory until the C19. The Rectory previous to the Victorian one may not have been this house, but its situation and appearance similar to other such rectories (e.g. Church Farm, Porthkerry, see Rhoose Community) strongly suggests that it was originally built as such. RCAHMW consider the attached walling to be C17 but it is difficult to imagine why it should be necessary at that time.





Earthworks of relict field boundaries and settlement elments occupy an area, c.420m E-W by 50m. Site has produced 12-13th c. pottery.

St Athan	
Flemingston - Rose Cottage	
Treasure 2483	
Monument 🗆	<b>OS Grid E</b> 301826
Listed Building	<b>OS Grid N</b> 170040
	Glebe Farm Flemingston (Trefflemin)



St Athan						
Flemingston - the Parish Chu		phone Call-Box	on the Verge to th	e N. of		
Treasure		1131				
Monument				OS Grid E	301690	
Listed Building	✓	18.06.06	13439	OS Grid N	170092	
			936 to the standar may well have bee	rd design of Gil		40.5m

St Athan			
Flemingston - The Recto	ry		
Treasure	2482		
Monument 🗌		OS Grid E	301606
Listed Building		OS Grid N	170170
			Despay years
Set deep within a wooded largely unaltered, and with			
the tranquil character of t			

St Athan					
Gileston - Church	of St Giles				
Treasure	380				
Monument	]		OS Grid E	301786	
Listed Building $\checkmark$	18.07.01	13143	OS Grid N	167081	
Small church mai	nly perpendicular. Nave,	ļ	Gilesto Silstw	St Giles's Church 8307 BM 15.36m DN RM 15.36m N RM 15.36m	
saddleback West		chancel, Sou	ith porch, sh	nall-empattled	

St Athan					
Gileston - Church o	f St. Giles - Chur	chyard Cross			
Treasure	381				_
Monument			OS Grid E	301794	
Listed Building 🛛 🗹	18.07.02	83116	OS Grid N	167067	]
		(?	Silesto Silesto	1) 7600 Aver Mor	415.38m
Restored, four mass side of the churchya		t stone, shaft and	cross head. S	Situated on the So	outh

St Athan					
Gileston - Gileston	Manor				
Treasure	383				
Monument 🗌			OS Grid E	301768	]
Listed Building 🛛 🔽	18.07.03	13131	OS Grid N	167071	]
A fine Queen Anne	bause with capaciad par	ch and emb	Giles (Silst	ston twn) 7600	Glies's Church 8307 BM
	house with canopied por hich has arched braced			e North wing par	t of a

St Athan					
Gileston - Gileston	Manor - Cheese	house			
Treasure Monument Listed Building	2335	83114	OS Grid E OS Grid N		
			Gileso	ton Ch	siles's urch 8307 BM 1
Probably late C18 c bakehouse/laundry					ien the

St Athan							
Gileston - Gile	ston N	Aanor - Garde	en Walls Al	ong Roads	ide		
Treasure		2338					
Monument		<b>`</b>			OS Grid E	301805	]
Listed Building		18.07.08		83121	OS Grid N	167087	]
				R C	The Coach Hose Hose Gileston Manor	Pond St Giles's Church 8307	long of the second seco
Mostly C19 in c	constru	uction but of a	several dat	es and pos	sibly incorpo	prating some ear	ier

Mostly C19 in construction but of several dates and possibly incorporating some earlier work. It fronts the gardens and stable yard of Gileston Manor (qv) and the churchyard of the Church of St. Giles (qv).

St Athan					
Gileston - Gileston	Manor - Kitche	n Ggarden Wall			
Treasure	2339				
Monument			OS Gria	<b>IE</b> 301814	
Listed Building 🔽	18.07.09	8312	3 OS Gria	167080	
Mostly C19 in constr work. It fronts the for				st Gless Church Sarr Sarr Sarr Sarr Sarr Sarr Sarr Sar	earlier

St Athan							
Gileston - Gile	eston	Manor - Pigsty	,				
Treasure		2337					
Monument					OS Grid E	301736	
Listed Building	✓	18.07.07		83124	OS Grid N	167140	
				2012		Pond The Cosch House HOUSE HOUSE HOUSE HOUSE HOUSE HOUSE HOU	St Gliess Church 8307
Built probably i	in the	e mid C19 and	stands in t	the home pa	addock of Gi	ileston Manor (qv	v).

St Athan			
Gileston - Gileston	Manor - Stable Block		
Treasure	2334		
Monument		OS Grid E	301789
Listed Building 🛛 🗹	18.07.04	83127 <b>OS Grid N</b>	167121
FFG		Coach Hou Piper	Pond The St Giles's Church 8307

Dated 1812 and externally little altered except for the introduction of some different windows in the Edwardian period and in the late C20 when the building was probably partly converted to garage and chauffeur's house.

St Athan				
Gileston - Gile of Walled Gard	ston Manor - Walls and lens	Attached Summerho	use	
Treasure	2336			
Monument		0	S Grid E	30741
Listed Building	✔ 18.07.06	83129	S Grid N	167107
Built probably in	n the mid C19 and stand	ds in the home paddo	2 ck of G	elleston Manor (qv).

St Athan					
Gileston - Rose Co	ttage				
Treasure	384				
Monument 🗌			OS Grid	IE 301898	
Listed Building 🔽	18.07.10	24537	OS Grid	166996	
T			SM 15.36m SM 15.36m Y Gileston Ker Cileston Farm 8500	GF 14.9m Rose Cotige	Gileston Cottage
A small, two unit C1 and with a winding s			oorway to the	side of a g	able fireplace

St Athan					
Gilestone - Telepho of Village	ne Call-Box at Ro	oad Junction in	the Centre		
Treasure	1130				
Monument 🗌	<u>_</u>		OS Grid E	301888	
Listed Building 🛛 🗹	18.07.11	13451	OS Grid N	167018	
Decign introduced b	atto CPO in 192		BM 15.36m 7600 Xmi olesion yer olesion Gileston Farm 8500		Viceson Viceso
Design introduced b architect of London.					Scott,

St Athan					
St. Athan - Ho	owell's Well				
Treasure Monument Listed Building	370 		OS Grid E OS Grid N	301889 168103	
Stone circular	well which has bec	rome overgrown w		Proveit's Well	

St Athan						
St. Athan - Lla	ntwit	Road - Aderyn				
Treasure		2327				
Monument				OS Grid E	301275	
Listed Building	✓	18.02.04	83108	OS Grid N	168029	
			Higher	Surger Control of Cont	The state of the s	Friendship Koddeburn
	2001	ut extended in th . Local limestone . complex.				

St Athan							
St. Athan - Lla	antwit Roa	ad - Porth C	Glyndwr a	nd Swallows	Rest		
Treasure		1580					
Monument					OS Grid E	301256	
Listed Building					OS Grid N	168004	
	1			New Chimney House Chimney	Fairos		The Croft ANTWIN ROAD GROUP Barn O Line Job
					_		

Stone built barn with steps to upper floor on North elevation. Dormer on East elevation, with short extension on South elevation. Catslide roof on West elevation. Gabled roof; dormer. Group value with rest of former West Orchard Farm complex.

St Athan		
St. Athan - Llantwit Road - The Wagon Barn		
Treasure 1581		
Monument 🗆	OS Grid E	301292
Listed Building	OS Grid N	167999
		LANTWE ROAD The Croft The Croft The Croft The Wagon Barro Down The Wagon Barro Down The Croft The Cro
Barn conversion. Stone built structure with slate preserved in southern elevation possibly part of rest of former West Orchard Farm complex.		

St Athan						
St. Athan - Llantwit	Road - West Or	chard Farmh	ouse			
Treasure	363					
Monument			OS Gr	<b>id E</b> 30	1263	]
Listed Building 🔽	18.02.03	131	67 <b>os g</b> r	id N 16	8029	]
			House Chimneys - Myrtie Cott		Porth LLANTWITR OAD	Bord of Carlos C

Mainly C19 features but has C17 origin. One Tudor-arched doorway remains in situ along with broad chamfered beams of an early ceiling. Two-storey rubble cream-washed house with slate roof. Gabled porch, single storey projecting wing. Group value with rest of former West Orchard Farm complex.

St Athan	
St. Athan - Llantwit Road - Dyffryn Hous	e
Treasure 376	
Monument 🗆	<b>OS Grid E</b> 301074
Listed Building	<b>OS Grid N</b> 168050
	Understand OOO5 OOOS OOO5 OOO5 OOO5 OOO5 OOO5 OOOS OOO5 OOO5 OOO5 OOO5 OOO5 OOOS OOO5 OOO5 OOO5 OOOS OOOS OOOS OOOS OOO5 OOOS OOOS OOOS OOOS OOOS OOOS OOOS OOOS OOOS OOOS OOOS OOOS
Fine C19 house. Symmetrical façade, hij openings, white rendering. Addition to th	oped roof and three stacks. Five square window e rear.

St Athan			
St. Athan - Llantwit	Road - Myrtle Cottage		
Treasure	377		
Monument 🗌		OS Grid E	301216
Listed Building 🔽	18.02.01	13409 <b>OS Grid N</b>	168006
		rnov Mase Chance Higher End	Negon Barn

C18-C19 thatched cottage, whitewashed. One of the only two remaining thatched cottages in the area. To the rear of the cottage there is a smaller outbuilding with a stone fireplace which was the former cobblers shop of the village.

St Athan						
St. Athan - Llantwit	Road - West Fa	arm House				
Treasure	362					
Monument 🗌				OS Grid E	301017	]
Listed Building 🛛 🗹	18.02.02	13	168	OS Grid N	168057	]
		I III STATE	West Farm		West House Company Reserved And And And And And And And And And An	The Balance

C17 with C19 additions. Rendered, slate roof, eaves, end gables, 3 stone stacks. Twostorey: salient features are 2 full-height early/mid, C19 battlemented stone bays, 5-light with wooden casements. Central square head panelled door, hipped slate-roofed canopy hood. Interior of interest.

St Athan				
St. Athan - Rectory House)	Drive - The Old Recto	ory (aka Balfour		
Treasure	1566			
Monument		OS Gri	id E 301669	
Listed Building 🔽	18.01.04	83128 <b>OS Gr</b> i	id N 168057	
		Rectory	RECTORY DRIVE Balfour House The Green Flouse Surgery Rows	

An early/mid C19 rectory, possibly of more than one build, converted to a school in c1960 and later to flats. Stone built, with porch supported on two fluted columns. Shown on Tithe Map 1839 to a different footprint.

St Athan						
St. Athan - St	. Tath	ans Church				
Treasure		361				
Monument				OS Grid E	301699	
Listed Building	✓	18.01.01	13166	OS Grid N	167999	
		- A	Store C		RECTORY DAVE	Geened Bure Cemet

C12 origin, but mainly C14/C15. Cruciform with nave, chancel, South porch, North and South transepts, central embattled tower with diagonal buttresses.

St Athan					
St. Athan - St. Tath Railings in Churchy	nans Church - Anonyn	nous Monumer	nt and		
Treasure	2309				
Monument 🗌			OS Grid E	301673	]
Listed Building $\checkmark$	18.01.02	83109	OS Grid N	168013	
Mid C19 monumen       these are now inder	t probably dating from cipherable.	very soon after	A Altreaded	RECTORYORYE Balfour House Church Strapers Strapers Strapers Strapers Hurdens Strapers Hurdens	
St Athan					
St. Athan - St. Tath	nans Church - Berkero	olle's Tomb - Cl	hests		
Treasure	368				
Monument 🗌			OS Grid E	301691	1
Listed Building $\Box$			OS Grid N	167996	]
		Strater P.	Burgery Burgery PH Burgery	Balfour House Tourch St Tattian's Church St Tattian's Church Chur	

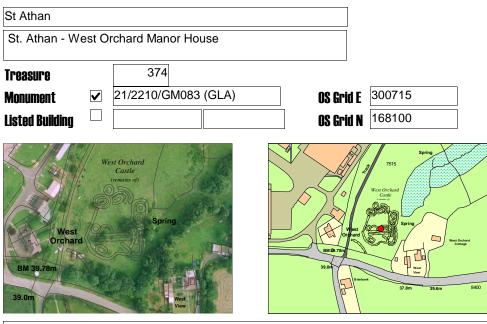
C14 stone tombs in Lady Chapel. Represent the two penultimate generations of the Berkerolles family of East Orchard, Sir William (d. 1327) and Sir Roger (d. 1351) and their ladies.

St Athan			
St. Athan - The Gre	een		
Treasure	379		
Monument		OS Grid E	301646
Listed Building $\Box$		OS Grid N	168011
		And	RECTORY ORIVE Ballour House Ballour House Strongery Strongery Children S Children S Chil

A house of circa 1700 now divided into two tenements. Both units have a stone stair built with a projection on the North side. The house to the East has an arched timber door frame at the foot of the stair and a ceiling formed of oak board supported on reed moulded joists.

St Athan					
St. Athan - War Me	morial				
Treasure	2326				
Monument 🗌			OS Grid	<b>E</b> 301766	]
Listed Building 🔽	18.01.03	8312	26 <b>OS Grid</b>	167570	
Circa 1920 of Portla	ind stone ashlar	Memorial in th	e shape of a so	nuare pillar on a mo	oulded

Circa 1920 of Portland stone ashlar. Memorial in the shape of a square pillar on a moulded base standing on three stone steps and a stone plintht. The pillar has entasis and rises to a dentil cornice and moulded projecting capping which carries a ball on a swept peak.



An undefended medieval manor house. No masonry is now above ground but undulations in the turf remain. Confused ruins of a presumed medieval manor house, set above a marsh to the E, consisting of two loose ranges of buildings, on the E and NW of a central court, c.40m N-S by 30m, which is mostly taken up by quarry pits. There is a further, apparently detached, structure on the SW, whilst c.40m to the N are the possible remains of a dovecote.

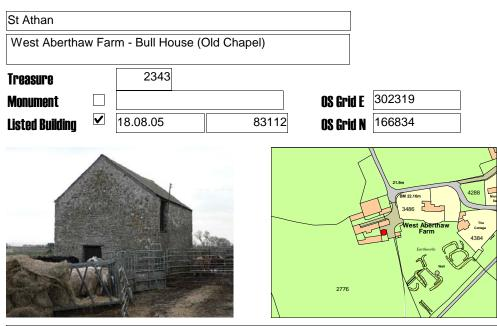
St Athan			
West Aberthaw - M	ledieval Site		
Treasure	367		
Monument 🔽	21/2766/GM297 (GLA)	OS Grid E	302390
Listed Building $\Box$		OS Grid N	166791
West Abert Earthworks	4384		West Aberthaw
Surface traces of ty	vo platform houses are visibl	e and the medieval r	pattern has been found

Surface traces of two platform houses are visible and the medieval pattern has been found nearby together with stonewalls.

St Athan						
West Abertha	w Fa	rm				
Treasure		373				
Monument				OS Grid E	302380	
Listed Building	✓	18.08.01	83130	OS Grid N	166859	
				21.9m (M.21) (M.24) (Mes		17.1m
C17, three roo					Nest of the farm	house

St Athan					
West Aberthaw Fa	rm - Barn				
Treasure	2341				
Monument			OS Grid E	302305	]
Listed Building 🔽	18.08.03	83111	OS Grid N	166834	]
			2776	21.5m West Aberthin Europeriod	4286

Early/mid C19 hay barn with some alteration for storage of grain etc. It seems to be shown on the Tithe Map of 1839.



This building is said to have been a chapel dedicated to St. Nicholas but there is no real visual evidence to support this, unless the base of the walls, where they are thicker and battered, indicates some medieval fabric. It does, however, appear to have been converted in the C19 into a bull house from an earlier building of a possibly ecclesiastical character. It seems to be shown on the Tithe Map of 1839.

St Athan		 			
West Aberthaw Fa	rm - Cartshed				
Treasure	2342	 			
Monument 🗌			OS Grid E	302320	]
Listed Building $\checkmark$	18.08.04	83113	OS Grid N	166845	]
			2776	21.6m Bat 22.16m 3486 West Aberthaw Farm Europerts West Aberthaw	428 To To 4384 Ø

An early/mid C19 cart shed which remains as built. It seems to be shown on the Tithe Map of 1839.

St Athan				]		
West Aberthaw Far	m - Garden Wall					
Treasure	2340		_			
Monument			OS Gr	<b>id E</b> 30	2383	
Listed Building 🛛 🔽	18.08.02	8312	20 <b>os gr</b> i	<b>id N</b> 16	6844	
			2776	m M 22.1em West Aberten Earthworks	4288 Bager	Viewe
Probably early to mi 1839. It is probably a farmhouse in the C1	a part of the more for					of

St Athan					
West Aberthaw Fa	arm - Heavy Hor	se Stable			
Treasure	2344				
Monument 🗌			OS G	rid E	302322
Listed Building $\checkmark$	18.08.06	83	122 <b>os g</b>	rid N	166859
			277	6	21.9m 21.9m 24.96 West Aberthaw Farm 43.84 Units of the second sec
Are early to resid C1		table which w	an automodad an	the	waat and later in the

An early to mid C19 heavy horse stable which was extended on the west end later in the C19 and has not been altered since apart from the blocking of openings. It is shown before extension on the Tithe Map of 1839.

St Athan		
Outlying - Castleton Farm		
Treasure 364		
Monument 🗆	OS Grid E	302369
Listed Building 🔽 18.03.01	13140 <b>OS Grid N</b>	168412
Thiak subble welled dwelling with median die		a f the medicual coefficient

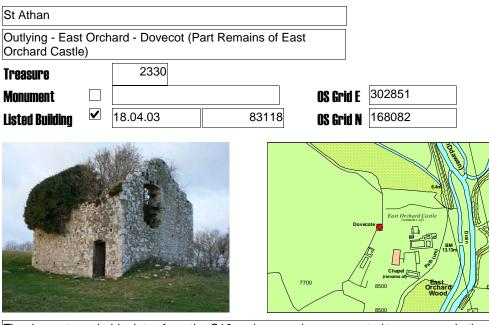
Thick rubble walled dwelling with modern slate roof, embodying parts of the medieval castle of the Nerber family. Some original features including arched stone doorframes, a spiral stone staircase, some Tudor windows and a fine carved fire bressumer.

St Athan			
Outlying - Castleton	Farm - Bakehouse an	d Donkey Stable	
Treasure	2328		
Monument 🗌		OS Grid	<b>1E</b> 302405
Listed Building 🔽	18.03.02	83110 <b>OS Gri</b>	168394
		3442 Caster Caster The Gast 27.4m Caster 33 Point Barr Point Barr	
of the property at the	at time. Many Vale farı		large scale improvement at this period. It is not
shown on the Tithe	Map of 1839.		

St Athan			
Outlying - Castle	eton Farm - Former Barns		
Treasure Monument	365	OS Grid E	302345
Listed Building	✔ 18.03.03	23222 <b>OS Grid N</b>	168434
	The second secon		28.59 28.50 27.54 27.54 27.54 7.60 7.60 7.60
	arn of medieval period with r a planned farmyard grou		loorway in dressed

St Athan			
Outlying - Deser	rted Medieval Village North Eas	t of Rock Farm	
Treasure	2346		
Monument	✓ 21/2943/GM307 (GLA)	<b>OS Grid E</b> 302068	
Listed Building		<b>OS Grid N</b> 168164	
Earthwarka auto	Adiag a 260m E. W. alang a rida	renew of the local out for	
Earthworks exte	nding c 360m E-W along a rido	representing a trackway with laid out fr	om

Earthworks extending c.360m E-W along a ridge representing a trackway with, laid out from its N side, a series of four house-sites with associated fields extending c.80m to the N (centred on ST02126814), and a possible farmstead complex, c.55m N-S by 44m (centred on ST01976813).



The dovecote probably dates from the C16 and was perhaps converted to a granary in the C19. It is one of the two most complete survivals of the East Orchard Great House (see also Retainers' Hall) owned by the Stradlings of St. Donat's Castle from 1411-1756 and was probably built by them in the early C16. The new owners, the Jones of Fonmon Castle (qv Rhoose Community) allowed East Orchard to fall into ruin, but a later owner probably converted this building to a granary in the mid C19. It is shown as being in use on the Tithe Map of 1839, but has, however, been disused for many years.

St Athan							
Outlying - East Orchard Castle		nard - Retainers	s' Hall (Par	t Remains	of East		
Treasure		2329					
Monument					OS Grid E	302869	]
Listed Building	✓	18.04.02		83125	OS Grid N	168047	]
				7700	850	0 3000 S.Sm	
Built for domes	stic us	se, and probab	lv a hall for	the East C	Irchard retai	ners but later	

Built for domestic use, and probably a hall for the East Orchard retainers but later converted to a barn It is one of the two most complete survivals of the East Orchard Great House (see also dovecote) owned by the Stradlings of St. Donat's Castle from 1411-1756 and was probably built by them in the early C16. The new owners, the Jones of Fonmon Castle (qv Rhoose Community) allowed East Orchard to fall into ruin, but a later owner reroofed this building as a barn in the C19. It is shown as being in use on the Tithe Map of 1839, but has, however, been disused for many years.

St Athan			
Outlying - East Orc	hard Castle - Remains of Ma	anor	
Treasure Monument ☑ Listed Building	366 21/1040/GM082 (GLA)	OS Grid E OS Grid N	302900
		7700 7700 8500 8500	
disposed of two cou with 2/3 storey rang other structures, inc	eval home of the de Berkero urts over an area, c.75m squ ges at either end, there are r cluding: chapel, barn, and do lditions, the house being dis	are. The principal ra emains also of a kitc ovecote. The main fa	nge comprises a hall hen, large barn and

St Athan				
Outlying - Seaview I	Farm			
Treasure	1575			
Monument 🗌		OS Grid	<b>E</b> 300440	
Listed Building $\Box$		OS Grid I	167475	

Seaview Farm compromises of six buildings, most in a damaged state. Mainly used for storage. Some appear to have been lived in at one time, as there are chimneys. Most have corrugated roof, though some have slate tiled roofs. Prominent in local landscape.