

Vale of Glamorgan

St Brides Major

Heritage Treftadaeth LOTTERY FUNDED ARIENNIR GAN Y LOTERI

VALE of GLAMORGAN







CADW



Civic Trust for Wales



Heritage Lottery Fund Suite 5A, Hodge House, Guildhall Place, Cardiff, CF10 1DY

Directorate of Economic and Environmental Regeneration, Docks Office, Barry Dock, Vale of Glamorgan, CF63 4RT

Conservation and Design Team, Docks Office, Barry Dock, Vale of Glamorgan, CF63 4RT

CADW Welsh Assembly Government Plas Carew Unit 5/7 Cefn Coed Parc Nantgarw Cardiff CF15 7QQ

Barry Community Enterprise Centre Skomer Road, Barry CF62 9DA

Civic Trust for Wales 3rd Floor, Empire House, Mount Stuart Square Cardiff CF10 5FN

The Penarth Society 3 Clive Place, Penarth, CF64 1AU

Vale of Glamorgan County Treasures

Foreword

For many years now the recording and protection afforded to the historic environment has been bound within the provisions of a number legislative Acts of Parliament. Indeed, the Vale of Glamorgan has over 100 Scheduled Ancient Monuments, over 700 Listed Buildings and 38 Conservation Areas that are afforded statutory protection by legislation.

However, this system of statutory recognition, by its nature, only takes account of items of exceptional significance. Often there are locally important buildings that although acknowledged not to be of 'national' or 'exceptional' importance, are considered key examples of vernacular architecture or buildings, which have an important local history. It is these buildings which are often the main contributors to local distinctiveness, but which have to date, remained un-surveyed and afforded little recognition or protection.

The original County Treasures project was published by the then South Glamorgan County Council in the late 1970's. It was conceived as a locally adopted inventory of 'special features' in the former County area.

However, as a result of local government restructuring, the changes to local authority boundaries, as well as changes in responsibilities and funding mechanisms the survey was never completed, and as a consequence was not comprehensive in its coverage.

In the three decades that have passed since the original survey was attempted, the loss of a number of local buildings and landmarks, and the redevelopment of unprotected sites make the County Treasures project as relevant today as it was then. This publication is the culmination of the efforts of many individuals and groups who have been generously giving of their knowledge, time and commitment over a nearly ten year period, and without whom the County Treasures project would never have been possible. To all those involved, I extend my heart felt thanks in recognition of a job well done.

We should be proud, therefore, that this version of the County Treasures survey is complete, robust and comprehensive. It is in another respect even more valuable than its predecessor, in that this Inventory has not been compiled by the local authority, but by the communities of the Vale themselves.

Each of the 27 community areas within the Vale were surveyed by a volunteer workforce of local people, teachers, history society members, local Councillors and other interested individuals, who gave willingly and freely of their time to reveal and record the very many items that could conceivably be of architectural and historic interest; and which, further to detailed scrutiny, research and qualification, were considered worthy of inclusion. This inventory, therefore, more than any other provides an account of what is considered of local importance by local people.

The complete Treasures Inventory contains some 1200 entries. It contains a schedule giving the name of each treasure, its description, its current means of statutory protection (where relevant), a grid reference, map and photograph.

This 2007 Inventory should not however be seen as a 'final product', and although it indeed provides an excellent account and record at a fixed point in time, it also provides a framework for future additions and amendments, as more or new buildings become apparent, new information or change occurs.

It is hoped that the Vale of Glamorgan County Treasures Inventory will serve several purposes:

- It will stimulate local, and wider interest, and promote care and maintenance of identified treasures.
- It will act as a valuable educational resource, perhaps allowing local schoolchildren to research locally as well as nationally significant events and buildings.
- It will ensure that treasures are fully regarded in the planning process where they are threatened by development pressures.
- It will stimulate protectionist policies within forthcoming development plans and perhaps the recognition of further areas for statutory designation.

The Vale of Glamorgan Council, Cadw, The Civic Trust for Wales, The Penarth Society, and The Vale Council for Voluntary Services have supported this project.

Every attempt has been made to ensure that this document is as accurate as possible. The survey was undertaken between 2002 and 2007.

All content is © copyright of the Vale of Glamorgan Council and all rights are reserved.

All maps are © Crown copyright and all rights are reserved. Published by the Vale of Glamorgan Council under Licence No. 100023424 2007.

Rhagair

Ers llawer o flynyddoedd bellach, mae'r gwaith o gofnodi ac amddiffyn yr amgylchedd hanesyddol yn cael ei reoli o dan amodau nifer o ddeddfau seneddol. Mae dros 100 o Henebion Rhestredig, dros 700 o Adeiladau Rhestredig a 38 o Ardaloedd Cadwraeth ym Mro Morgannwg sy'n cael eu hamddiffyn o dan y gyfraith yn y modd yma.

Serch hynny, mae'n anochel bod system fel hon sydd wedi'i seilio ar gydnabyddiaeth statudol, yn rhoi ystyriaeth i eitemau o bwysigrwydd eithriadol yn unig. Mae hynny'n golygu bod llawer o adeiladau lleol sydd, er nad oes ganddynt unrhyw statws cenedlaethol nac eithriadol, yn dal yn nodedig am eu pensaernïaeth frodorol neu'n bwysig i hanes yr ardal. Yn amlach na pheidio, dyma'r union adeiladau sy'n rhoi cymeriad i ardal er na ddaeth neb i'w hadolygu erioed ac nad oes ganddynt fawr o statws na chynlluniau ar gyfer eu gwarchod.

Hen Gyngor Sir De Morgannwg oedd yn gyfrifol am brosiect gwreiddiol Trysorau'r Sir a gyhoeddwyd ar ddiwedd y 1970au. Bwriad y prosiect oedd llunio rhestr leol o'r holl nodweddion arbennig rhwng ffiniau'r hen sir.

Serch hynny, bu ad-drefnu llywodraeth leol, newid ffiniau awdurdodau lleol a newid cyfrifoldebau staff a threfniadau nawdd yn rhwystr i'r gwaith, ac am na chafodd yr arolwg ei gwblhau erioed, mae'r rhestr yn bell o fod yn gyflawn.

Yn ystod y tri degawd ers cynnal yr arolwg gwreiddiol, mae nifer o adeiladau a nodweddion lleol amlwg wedi diflannu, a safleoedd diamddiffyn wedi'u datblygu, sy'n golygu bod y prosiect yn fwy perthnasol heddiw nag erioed. Ffrwyth ymdrech nifer o unigolion a grwpiau ymroddgar a fu'n rhoi'n hael o'u hamser a'u gwybodaeth am bron i ddeng mlynedd, yw'r cyhoeddiad hwn. Heb eu cymorth, ni fuasai'n bosibl cynnal prosiect Trysorau'r Sir o gwbl, a hoffwn ddiolch o galon i bawb am ddod i ben â'r gwaith mor dda.

Mae pob rheswm i ni fod yn falch o'r fersiwn cyflawn, cadarn a chynhwysfawr hwn o'r arolwg ar Drysorau'r Sir. Mae'n fwy gwerthfawr fyth na'r un flaenorol hefyd am mai cymunedau'r Fro eu hunain a fu'n ei lunio'n hytrach na'r awdurdod lleol.

Cafodd pob un o'r 27 cymuned yn y Fro ei hadolygu gan dîm gwirfoddol o bobl leol, athrawon, aelodau cymdeithasau hanesyddol, Cynghorwyr lleol a rhai eraill â diddordeb yn y maes. Rhoesant yn hael o'u hamser heb dâl er mwyn dod o hyd i'r holl eitemau a allai fod o ddiddordeb pensaernïol neu hanesyddol, a'u cofnodi. Cafodd y rhai teilwng eu hychwanegu at y rhestr ar ôl llawer o waith ymchwil ac archwilio manwl. Dyma'r rhestr felly sy'n adlewyrchu orau'r eitemau sydd o bwys gan bobl yn eu hardaloedd eu hunain.

Mae 1200 o eitemau i gyd ar y rhestr drysorau gyflawn. Mae pob cofnod yn cynnwys enw'r eitem, disgrifiad ohoni, y ddarpariaeth sydd ar gael o dan y gyfraith ar gyfer ei gwarchod (pan fo hynny'n berthnasol), cyfeirnod grid, map a llun.

Serch hynny, ni ddylid ystyried rhestr 2007 yn rhestr gyflawn o bell ffordd. Er ei bod yn adroddiad ardderchog ar y sefyllfa ar adeg benodol, mae'n bwysig ei gweld hefyd fel fframwaith ar gyfer addasu'r rhestr wrth i'r sefyllfa newid neu i adeiladau neu wybodaeth newydd ddod i'r golwg.

Rydym yn gobeithio y bydd rhestr Trysorau Sir Bro Morgannwg yn:

- ennyn diddordeb y gymuned leol a'r gymuned ehangach yn y trysorau hyn ac yn annog pobl i ofalu amdanynt a'u cadw mewn cyflwr da.
- helpu'n sylweddol gydag addysg plant ysgol drwy roi cyfle iddynt ymchwilio i ddigwyddiadau ac adeiladau sydd o bwys lleol yn ogystal â chenedlaethol.
- sicrhau bod pob ystyriaeth yn cael ei rhoi i'r trysorau wrth gynllunio pan fo perygl i waith datblygu amharu arnynt.
- atgyfnerthu'r polisïau gwarchod yn y cynlluniau datblygu nesaf a helpu i sicrhau bod mwy o ardaloedd yn cael eu dynodi'n statudol.

Mae Cyngor Bro Morgannwg, Cadw, Ymddiriedolaeth Ddinesig Cymru, Cymdeithas Penarth a Chyngor Gwasanaethau Gwirfoddol y Fro i gyd wedi cefnogi'r prosiect hwn..

Gwnaethpwyd pob ymgais i sicrhau bod y ddogfen hon yn fanwl gywir.

Mae pob map yn cael ei ddiogelu gan hawlfraint y Goron (H) a chedwir pob hawl. Cyhoeddwyd y ddogfen gan Gyngor Bro Morgannwg o dan Rif Trwyddedu 100023424 2007.

List of Contributors

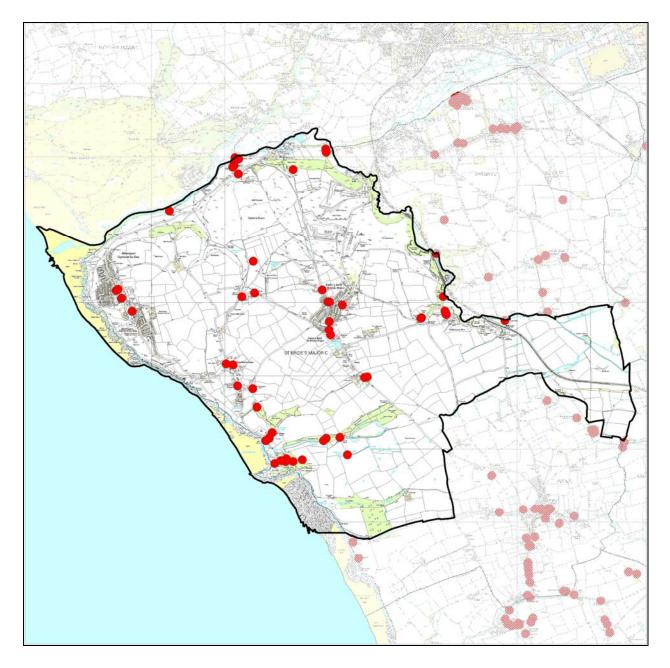
Steering Group	Ray Caple (Chairman) Audrey Poole Graham Robertson Richard Cole Nick Lloyd Gareth Kiddie
Community	Volunteer Correspondent
Barry	Alun Thomas
	Gerald Gracey-Cox
	Peta Goodwin
	Paul Goodwin
Colwinston	Robert Gwyn Thomas
Cowbridge	Stan Lane
Dinas Powys	Dr.Peter Elmes
	Betti Digby
	Robin Digby
Ewenny	Cllr.Guy Shackell
	Cllr.Lyn Ware
Llancarfan	John Gunson
Llandough	Cllr.Michael Edwards
	Cllr.Brian Hill
Llandow	Robert Gwyn Thomas
Llanfair	Hilary Thomas
Llangan	Ray Caple
Llanmaes	Nigel Williams
Llantwit Major	Vivian Kelly
	Lyn Rees
Michaelston-le-Pit	Joanne Powell
Penarth	Dr.Sam Romaya
	Audrey Poole
	Bill Simpson
	Diana Mead
	Mike Evans
Pendoylan	Dr.Edward Coles
	Dr.Lisa Coles

Penllyn	Ray Caple
	Brian Gillard
	Cathie Brooks
	Ann Jarvis
Peterston-super-Ely	Dennis Nottage
	Mike Ponting
Rhoose	Barry Atkinson
St.Athan	Barry Atkinson
St.Brides Major	Cllr.Pat Bevan Morgan
	Cllr.Kathleen Mepham
	Cllr.Peter Mepham
St.Donats	John Morgan
St.Georges & St.Brides	Maureen Glover
St.Nicholas	Wendy Lowe
	Suzanne Palmer
Sully	Cllr.Raymond Cox
	Cllr.Janice Bolland
Welsh St.Donats	Liam Ginn
	Vicky Pearce
Wenvoe	Stephen Jones
Wick	Cllr.Philip Thomas
	Pauline Thomas
Other contributors	Lindsay Cuddy
	Sue Gell
	Oliver Leonard
	Gareth Scott
	Bev Searle
	Peter D J Thomas
	Janet West
	Chris Williams

Explanation of entries

Community	
Treasure name	Treasure reference
Treasure Monument Monument Monument reference Listed Building VoG ref Cadwing	OS Grid E
Photograph	Мар
Summary description	

Community	The community in which the treasure can be found
Treasure Name	The name of the treasure. This is broken down to include the locality,
	the street and the individual building where applicable.
Treasure	Unique reference number for each treasure.
Reference	
Monument	Reference number given to scheduled monuments by Cadw.
Listed Building	Reference numbers given to listed buildings by the Vale of Glamorgan
	Council and Cadw.
OS Grid	The eastings and northings of each treasure.
Photograph	A photograph of each treasure.
Мар	A map of each treasure.
Summary Description	A brief description of each treasure.



St Brides Major



St Brides Major	
Castle Upon Alun - Castle Upon Alun House - Cartshed	
Treasure 1149	
	S Grid E 291007
Listed Building	S Grid N 174885
Castie Upon Altr	ala de la constanti de la cons
Good example of a Victorian cart shed. Long single-storey ra Rubble stone under a slate roof. Probably mid C19.	ange orientated East - West.
St Brides Major	
Castle Upon Alun - Castle Upon Alun House including Gard Walls to South and East	en
1146	

Ireasure		1140				
Monument				OS Grid E	291029	
Listed Building	✓	26.02.04	21769	OS Grid N	174837	
				ante Upon Alun		
	and the	The second			Castle	Upon Alun

A well preserved example of a Victorian gentry house of several periods. It is shown on the St. Brides Major Tithe Map of 1840 when it belonged to John Nicholl of the Merthyr Mawr Estate.

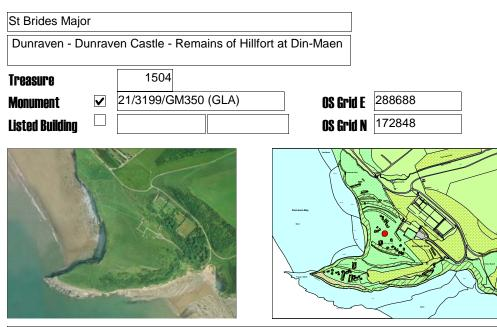
St Brides Major			
	Castle Upon Alun Outbu	uildings (Byre	
Treasure	952		
Monument		OS Grid E	291009
Listed Building 🔽	26.02.05	217700 OS Grid N	174876
to stables with a ca	byre shown on the St. Bri rriage bay to the left. The	stonework for the wide	arched opening to the
narrow two-centred as stables.Listed as	archway, perhaps from t s a good example of Victo work of the wide arched	he site of the old castle prian stables, converted	. The range is still used I from a former byre.
St Brides Major			
Dunraven - Dunrav Wall	ven Castle - Entrance Ga	teway with Flanking	
Treasure	1160		
Monument 🗌		OS Grid E	288764
Listed Building 🔽	26.03.05	21797 OS Grid N	172842
			y Durfal

The present ruins of Dunraven Castle were built in 1802-06 by Thomas Wyndham of Clearwell Castle, Gloucestershire as a hunting seat. It was remodelled in 1858 by Egbert Moxham, when the central tower was replaced by a conservatory and the North and South wings were raised. It was extended with a tower and wing on the seaward side by George Devey in 1806-08. The Castle was demolished in 1862, having been used as a hotel and only the footings survive. The entrance gateway is C19 and may be contemporary with the rebuilding. It is an important landmark.

St Brides Major					
Dunraven - Dunrav	en Castle - Gard	len Building			
Treasure	1155				
Monument			OS Grid	E 288831	
Listed Building 🛛 🔽	26.03.04	2178	8 OS Grid	N 172828	
A good example of lower wings.	a C19 garden fol	Ily. The building	Fort 0 Prillow Mounds 0 G S S O Din-maen	y central unit fla	nked by

St Brides Major						
Dunraven - Dunrav	en Castle - Gra	and Lodge				
Treasure	958					
Monument 🗌	<u>_</u>			OS Grid E	289386]
Listed Building 🛛 🗹	26.03.01	21	785	OS Grid N	173148]
			*	33 Well	am AM 40.36m	Nant y Durio

Tudor-Gothic style lodge of two storeys. The lodge is contemporary with the rebuilding of Dunraven Castle in 1802-6. It is possible that the mullioned windows come from the earlier manor house. Said to have had a Tudor-arched doorway in a lean-to to the North West. Central gatehouse flanked by low tower to the West, and link range and tall slender tower to the East. The gatehouse has a rectangular plan, whilst the towers are octagonal and are set forward into the park. Flanking masonry walls form the boundary to the park. The towers and parapets are embattled with machicolations.



An irregular headland, circa 400m E-W by 100-300m, rising 60m above the sea, is isolated by a steep-sided cwm on the NE; double banks and ditches define the landward side, obscured by Dunraven Castle on the SE and curving to meet the cliffline on the NW, where there is an additional bank. There are at least 21 possible roundhouse sites, circa 6.0m in diameter, within.

St Brides Major					
Dunraven - Dunr	raven Castle - Wa	lled Garden			
Treasure	959				
Monument			OS Grid E	288844	
Listed Building	26.03.03	21787	OS Grid N	172869	

An exceptional garden of unusually early origin, probably C16. The boundary walls of the garden may be contemporary with the medieval manorhouse at Dunraven. They are shown in an engraving of the house dated 1776. A stable block was built against the West end of the gardens in 1803, but is now demolished. The dividing walls and other features within the garden are C19, mainly later than 1877. The gardens themselves consist of a series of four square gardens in a line, orientated East - West and within a common boundary wall, they are; the Victorian kitchen garden; the fruit garden; the plant hunter's garden and the Tudor garden.

St Brides Majo	or						
Dunraven - D	unrav	en Park					
Treasure Monument Listed Building		2458			OS Grid E OS Grid N		
e danati	unravéň	Pask					0
Wider remains to the internal preserved C19 Register of La	layou towe	it. Features wer containing	/ithin it inclu a banqueti	ude an Edwang room and	ardian summ d ice-house.	erhouse and a Listed Grade I	a well
St Brides Majo							
Dunraven - Ff	ynno	n y Pant					
Treasure Monument Listed Building		1158 26.05.01		20973	OS Grid E OS Grid N	289348 173114	
				2514		39.0m BM 4	Lodge 10.36m 4305

Covered stone well, said to be C16. Possibly rebuilt later. Low, rubble stone cover slab roof, roughly rectangular plan with rounded corners.

St Brides Major				
-	an Winch (Dumn			
Dunraven - Frynr	non y Winch (Pump	House) Durvai		
Treasure	1159			
Monument]		OS Grid E 289	670
Listed Building	26.04.03	21796	OS Grid N 172	917
. Allena		-		
The second		Parties and the second		
生于马的队员	王人的意义			
18 8 1 8 1 B				
		owered pump with w al stone well with c		
mechanism is pre	served above and	is gear-driven. Pur	np house of octag	onal plan, with
partially collapsed	hipped roof. Roug	hly coursed mason	ry with quoins, sl	ate-covered roof.
St Brides Major				
Dunraven - Sean	outh Cottago			
Dulliaven - Sean	Iouin Collage			
Treasure	692			
Monument]		OS Grid E 288	578
Listed Building \Box	26.04.01	21789	OS Grid N 173	127
	The Letter	1		Llawn Dwr
	- MARIA			
			\sim	
			Seamouth Cottage	
The P				Heritage Centre
	A NOTE	m m		
A SAVALE	- CLERADANE		Pump	
			Seamouth /	
and a half storeys	. Rubble masonry	ottage in a fine histo under a thatched ro	oof with eyebrow of	dormers to front.
Still owned by the	Dunraven family a	nd recently renovation of taking a shower	ted and re-thatche	ed. Once the "Bath
I IOUSC IOI LIE CA		on taking a shower	ano banny.	

St Brides Major	
Dunraven - Seamouth Lodge - Boundary Wall nor	th
Treasure 1157 Monument □ Listed Building ✓ 26.03.08 2179	OS Grid E 288609 OS Grid N 173153
	Car Park BH 17.55m Act Car Park Single Single Sea Mouth Car Park Car Park Car Park Car Park Car Park Car Park Car Park
Rubble stone wall with high saddleback coping, pa feature of the park with distinctive character. Proba the rebuilding of the Castle in 1802-6. Possibly rep	bly early C19, and contemporary with

St Brides Major					
Dunraven Castle -	Ice Tower and Ba	anqueting Hall (F	Former)		
Treasure	960				
Monument			OS Grid	E 288935	
Listed Building 🔽	26.03.02	21786	OS Grid	N 172829	
			Durisee Part	Alexing a Reined fl	y Buarth

Round tower of rubble stone with embattled parapets and machicolations. Raised floor, with ice-house in semi-basement. Tall windows with stone dressings and trefoiled heads to North West, South East and South West. An unusual structure of great character.

St Brides Major					
Durval Farm - Dove	ecote				
Treasure Monument	1153		OS Grid E	289575]
Monument Listed Building	26.04.02	21782]
			Nant y Durrot	4770 Dovect	s il Farm Flynn
C18 or C19 dovecor masonry, rough-cas 1840. The dovecote	t, on a masonry	plinth. Shown or	n the St. Brides		of

St Brides Majo	r						
Heol y Mynydd	d - Ev	vergreen Cottage					
Treasure		965					
Monument				OS GI	id E	288233	
Listed Building	\checkmark	26.05.02	217	⁷⁹⁵ os g i	rid N	175081	
					Pleasant View Woodbine Cottage	Heol-y-Mynydd	
Originally a for	mho	ico probably of C	10 origin ob		ov of	the Duproven	Ectato

Originally a farmhouse probably of C18 origin, shown on a survey of the Dunraven Estate of circa 1779. The roof appears to have been raised, and the house remodelled in the early C19. The farmhouse itself is two-storey with single storey range to the East. Walls are rendered over masonry, slate roof, stone end stacks.

St Brides Majo	r						
Heol y Mynydd	d - He	ol y Mynydd F	Round Barrov	V			
Treasure		2348					
Monument	✓	21/0058/GM2	242 (GLA)		OS Grid E	288408	
Listed Building					OS Grid N	175131	
nydd	aug Or	C Neat		Heat-y Myrydd	Caller Response	100 Employee	
A ploughed dov common land b				ter and 0.3r	n high. It l	ies on a narro	ow strip of

St Brides Major					
Ogmore - Ogmore	Castle				
Treasure	684]		
Monument 🗸	21/1896/GM037 (GLA)	G os (rid E	288174	
Listed Building \checkmark	26.01.01	21793 OS G	rid N	176960]
		Ford Step 11 0 0 0 0 0 0 0 0 0 0 0 0 0 0 0 0 0 0	Trg of	Some Some Ogmore Cas	y castol

Norman motte and bailey castle of earth and timber established by William de Londres. The stone keep was constructed in the early C12 and is one of the earliest of its type. The Castle consists of an oval shaped ring work surmounted by masonry structures. The curtain wall, remaining internal structures, gateway and bridge were built in the early C13. The Castle was still held by the descendants and successors of de Londres, until 1298 when Maud de Chaworth married Henry Lancaster. The Castle remained in the hands of the Duchy of Lancaster until it was taken over by the crown in 1399. It was then abandoned and part demolished, to allow for the construction of a courthouse which is attributed to Lancaster. It is said to have been rebuilt in 1454-5, possibly as a chapel rather than a courthouse (it is labelled 'chapel' on the Ordnance Survey of 1885). The Castle was still in use in the 1530s, but had been in decay for many years by 1631.

St Brides Major			
Ogmore - Ogmore Farm			
Treasure689MonumentImage: Constraint of the second seco	21773	OS Grid E 288125 OS Grid N 176882	
		Des Tes Career Viewell Career Viewell Caree	Ogmore Casile (NR)
A well preserved Victorian farm Estates for the last 300 years. rendered and painted white un	Long 2-storey range with		
St Brides Major			
Ogmore - Ogmore Farm - Stal	7		
Treasure 1150			
Monument 🗌		05 Grid E 288108	

EWE (Af nore Farm

21774

OS Grid N 176859

26.01.03

Listed Building

Single storey C19 stable range constructed of rubble stone with hipped slate-covered roof.

St Brides Major			
Ogmore - Ogmore S	Steppina Stones		
Treasure	677		
Monument 🗹	21/1986/GM184 (GLA) G	OS Grid E	288122
Listed Building		OS Grid N	176973
		a Pond a Ford Kalon Evenni (Alon Evenni Gassiad cast	Sensor Sons Sons Sons Sons Sons Sons Sons Sons
	ar Ogmore Castle on the Ewo ne view of the ruined castle o		
Ogmore - Star Cotta	age		
Treasure Monument Listed Building	685 26.01.04 21	OS Grid E	288128 176922
		Pond Pond Pond Pond Pond Evenny River (Alon Evenni) (Alon Evenni) Caralizad Dathfurth Cara	Segering Septement Septement Ogmore Farm

Picturesque one-and-a-half storey thatched cottage with well preserved external details. Once used in private occupation as a dressing room for baptismal services at the steppingstones. A bell could be rung to call the attention of the inhabitants of Star Cottage who would row people across the river when the tide was in.

St Brides Major		
Ogmore - The Pelican in Her Piety Inn		
Treasure 674		
Monument	OS Grid E 288181	
Listed Building	OS Grid N 176769	
	Ognore Farm	Var Southerndown Goff
A Victorian village pub of local importance locally important Carne family.	e whose name derives from heraldry	of of the
St Brides Major		
Ogmore-by-Sea - Craig Royal Mail Post I	Box	

C	0				
Treasure	679				
Monument 🗌			OS Grid E	286540	
Listed Building \Box			OS Grid N	175183	
G.R Post Box set in	wall at top of Crai	g yr Eos Road.		Dan y Graig Dan y Graig S. Lottor S S. Cartor S. Cartor	wydd Stephan

St Brides Major						
Ogmore-by-Sea - S	Sutton Farmhouse					
Treasure	686					
Monument			OS Gri	de ²⁸⁶⁵	16	
Listed Building 🔽	26.01.07	217	778 os gr i	d n 1751	66	
				on House Surger	Dan y Graig The y Graig The second seco	

A very rare example of a one-unit house of one-and-a-half storeys with large C20 rear wing. Rubble stone under a slate roof, the rear rendered. Said to have once been used by Princess Mary (Queen Mary of Leck) when she got her feet wet on the beach at Ogmore and that 'she took Welsh cakes there'. Now a private residence. One of the few farms in the area owned by Dunraven Estates.

St Brides Major		 			
Ogmore-by-Sea - T	he Craig				
Treasure	682				
Monument 🗌		0	S Grid E	286589	
Listed Building		0	S Grid N	175075	
			Nightinga		Romy

Craig yr Eos. A fine Victorian house with stone mullion windows had the earliest storage for water. A cistern built of dressed stone. Still holds water. Once a private house, then a hotel, now after a failed attempt to preserve it, it has been extended and converted to flats.

St Brides Major				
Ogmore-by-Sea - T	usker House			
Treasure	681			
Monument		OS Grid E	286733	
Listed Building		OS Grid N	174882	
		54.6m Ef Sub Sta Pes Meve		

Now a private residence, was used as a Red Cross Hospital during World War I, run by the Booker family of Slon. One of only a few houses in Ogmore before 1900.

TCE

	ton House and The Link				
Southerndown - Clif		(The Terrace))		
Treasure	964				
Monument 🗌			OS Grid E	288111	
Listed Building 🔽	26.06.02	21779	OS Grid N	174151	
		73.4m	I Sub Sia		Postesendovi

Said to have been built in 1861 for workers on the Dunraven Estate. The style and detail suggests that the pair of houses are by, or influenced by, Seddon. The buildings are a reflected pair of houses of one-and-a half-storeys. Each house has two bays, the inner bays having paired windows. Steeply pitched roofs with high gables containing half dormers

St Brides Major					
Southerndown - Sla	ide				
Treasure Monument Listed Building	2207 26.03.09	25796	OS Grid E OS Grid N	288440 173570	
					Ţ
House in Gothic styl Built as the home fa date 1852.					
St Brides Major					
Southerndown - So	utherndown Care H	Home			
Treasure	683				
Monument 🗌			OS Grid E	288174	
Listed Building \Box			OS Grid N	173863	



Southerndown Rest Home for the Blind and Elderly now called Southerndown Care Home was built in 1890 as a hotel called The Dunraven; the twin towers were added later. It housed evacuees during World War 2.

St Brides Major			
Southerndown - Stile			
Treasure	668		I
Monument 🗆		OS Gri	id E 288391
Listed Building \Box		OS Gri	id N 173824
		ps Southerndown Park 3176	

This well constructed stile leading off main Southerndown Road, St. Brides, footpath 16 opposite Southerndown Farm and proceeds South East across fields and continues into Slade Wood and junction with footpath 18 (near Dunraven Laundry) Heritage Coast Centre (700yards). Has the unusual addition of two steps to gain height and provides access to the short footpath to Seamouth Bay.

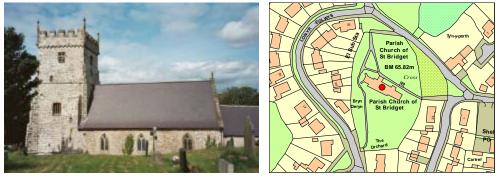
St Brides Major						
Southerndown - Su	Inshine House					
Treasure	693					
Monument 🗌				OS Grid E	288019	
Listed Building 🔽	26.06.01	21	1784	OS Grid N	174164	
					Titlephone Exchange 78.0m P148m P148m P148m Com Com Com Com Com Com Com Com Com Co	

Hotel by J. P. Seddon, his first work in Glamorgan. Constructed in 1852-3 by J. Brown of Stoke's Croft, Bristol, for £1,339. A series of perspectives, plans, elevations, sections and details are held in the Victoria and Albert Museum. Gothic-revival in style the building comprises seven-bays and is of two storeys with an attic. Originally known as the Dunraven Arms Hotel (later the Southerndown Hotel), it was purpose built for the summer visitors to Southerndown. In its early years it was a popular hotel with Southerndown Golf Club and local residents. During the C20, the hotel was sold and became the Welsh Sunshine Home for Blind Babies. Much alteration was undertaken to the interior during this period.

St Brides Major					
St. Brides Major ·	- Bryn Sion Chapel				
Treasure	945				
Monument			OS Grid E	289607	
Listed Building 🔽	26.02.01	11350	OS Grid N	174968	
			Set Print Pr	Provide a state of the state of	/
Good example of	a compact Gothic s	tvle chapel in its	own enclosure	e, aabled entrance fro	n

Good example of a compact Gothic style chapel in its own enclosure, gabled entrance front faces North. The Calvinistic Methodists are said to have first met at St. Bride's Major in 1794 at Pen Ucha Dre Farm. A chapel was erected in the village in 1824, though it is not clear whether it was on the same site as the current chapel, which was built in 1859 at a cost of £400 through the endeavours of the Rev. Edward Matthews. It would seem that the first full-time minister was the Rev. Charles Williams who was inducted to the pastorate in 1883.

St Brides Majo	or					
St. Brides Ma	jor - C	hurch of St. Brid	dget			
Treasure		940				
Monument					OS Grid E	289414
Listed Building	✓	26.02.02		11226	OS Grid N	175008



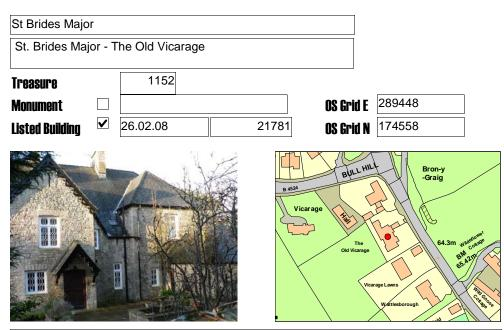
Imposing church of mainly perpendicular style with some surviving Norman features. Church comprises nave, chancel, North porch, two-stage West tower, embattled parapet, pinnacles, and two-light bell-chamber openings. Established in 1141 and given to Ewenny Priory by the Lord of Ogmore, the Church was heavily restored by Egbert Moxham of Neath in 1854 at a cost of £1,000. This included replacement windows, the addition of the vestry and porch, a new nave roof, and new furnishings. The rood screen was removed at this time. The Church contains an exceptional group of memorials and effigies, many associated with Dunraven.

St Brides Major	
St. Brides Major -	Church of St. Bridget - Preaching Cross
Treasure	941
Monument 🔽	21/1984/GM174 (GLA) OS Grid E 289431
Listed Building 🔽	26.02.07 21767 OS Grid N 175012
polygonal shaft ar knelt in prayer on	well preserved example of a C16 medieval preaching cross, with the head, hipped square socket on high base of 6 square steps. Pilgrims the stone steps, and farm workers are said to have sharpened their Said to have been damaged during Cromwell's time. Restored in 1985.
St Brides Major	
St. Brides Major -	Old School Bell Tower
Treasure Monument	946 OS Grid E 289428 OS Grid N 174742
	Source and source
Removed from the the current St Brid	e old school before it was demolished. The bell tower is in the grounds of les School.

St Brides Major			
St. Brides Major - P	'en Ucha Dre		
Treasure	967		
Monument		OS Grid	E 289910
Listed Building 🔽	26.02.03	11225 OS Grid	N 173975
		77.1m Pitcot Farm Tank St Brin (Saint-y Pitcot	Penuchadre or -brid)

Late C16 single-unit end-entry house situated off Wick Road heading South-east from the village of St Brides Major. Two storeys with a slate roof, three stone stacks, one on large exposed chimney breast with off-sets. The house has early dressed masonry windows and doorways.

St Dridge Maio	~				
St Brides Major					
St. Brides Maje	or - Pen Ucha Dre -	Barn and Cow Ho	uses		
Treasure	1151				
				000047	1
Monument			OS Grid E	289947	
Listed Building	≤ 26.02.13	21780	OS Grid N	173986	
Farm building g	group, probably mid	C19. Three range	St Brides Major (Sant-y-brid) Pitcot	Peruchadre e stock yard.	



Said to be by John Prichard, and purpose-built as a vicarage. Main range of two storeys and an attic, of rubble stone with quoins under a half-hipped asymmetrical slate roof. Dated 1848. The attics were school rooms, and this use was resumed in WWII. A lower range to the West was a cart shed and stables, the former now used as a tack room.

ar Memorial		
969		
	OS Grid E	
	OS Grid N	174628
the second secon	A 252 A 200 A	Arring Arring
		969 OS Grid E OS Grid N

St Brides Major				
Outlying - Blackhall	Farm			
Treasure	953			
Monument			OS Grid E	290688
Listed Building 🛛 🗹	26.02.09	217	72 OS Grid N	174794
			rigins. Five-windo	ow, 2 storey farmhouse rubble masonry, slate

St Brides Major						
Outlying - Blackhall	Farm - Bee Bole	S				
Treasure	2206]		
Monument 🗌			OS Gr	id E	290670]
Listed Building 🔽	26.02.10	2179	8 OS Gri	id N	174770]
			63.7m	Track	BM 61.63m Bischall Per	

Prior to the development of bee hives in the late C19, bees were kept in skeps made of wicker-work or coiled straw. In exposed areas the skips were given some protection from the elements by placing them in purpose built recesses known as bee boles. The majority of surviving bee boles in Wales are built of stone and are very difficult to date. It is thought that these at Blackhall Farm are probably C18. There are three tiers of four bee boles, each designed to take a single skep. Built of stone on a random rubble base, with stone slab sills.

St Brides Major					
Outlying - Clapper I	Bridge				
Treasure	1147				
Monument			OS Grid E	290990	
Listed Building 🔽	26.02.11	21768	OS Grid N	175078	
			Cool yBut		
An unusual and we construction. Low, I	Il preserved exampl rubble stone clappe				de.

St Brides Majo	or					
Outlying - Gro	es An	itoni		1		
Treasure		942				
Monument	✓	21/3111/GM333 (GLA)	OS Gri	d E	289332	
Listed Building			OS Gri	id N	175171	
			Catle Grid	Croes (rema	Ante	Sheep Nash
		oss-socket stone with cha ow extends to the edge o				I

St Brides Major	r						
Outlying - Pont	Gro	es Gwta					
Treasure		1154					7
Monument					OS Grid E	291830	
Listed Building	✓	26.02.12		21783	OS Grid N	174754]
						Z7.1m Pont Gross Gwa BM 28.7m 27.7m	OOSS
Two-span bridg	ge wi	th slightly ram	ped deck.	Probably (C18. Restored	in 1996.	nnen

St Brides Majo	or			
Outlying - Pror	monto	ory Fort on Fleming's Down	I	
Treasure		2349		
Monument	✓	21/6539/GM466 (GLA)	OS Grid I	288919
Listed Building			OS Grid I	176814
		Bigs + Kost	Codesh Co	Noga Nood
A promontory	defen	ded by a substantial bank	and ditch c. 90m lon	g built across its E side.

St Brides Major						
Outlying - Religio	ous Ruins					
Treasure	678					
Monument				OS Grid E	288389	
Listed Building				OS Grid N	175570	
Penance building story handed dow time became too banished to this	wn through time well acquainted	describes how	the monk men. Wher	s of Marga n caught, fo	m Abbey from t	ime to
St Brides Major						
Outlying - Stepsa	au Duon					
Treasure	2347					
Monument	✓ 21/1988/GN	/185 (GLA)		OS Grid E	290893	1
Listed Building					175677	
					3772 Nago Street	

Cwm Alun

Crossing the Afon Alun, 16 stones are visible. Those at each end of the line are overgrown. They are set on the N side of a ford.

St Brides Major	
Outlying - Ty Maen Barn	
Treasure 973	
Monument 🗆	OS Grid E 289385
Listed Building	776 OS Grid N 177061
	Case Oris De 7.076 De 7.0767 DE 7.07767 DE 7.07767 DE 7.07767 DE 7.07777 DE 7.077777777777777777777777777777777777
Large well preserved agricultural building consistir	ng of a long range of rubble stone under

Large well preserved agricultural building consisting of a long range of rubble stone under a slate roof. One storey and attic. Probably C17-C18.

St Brides Major					
Outlying - Ty Maen Fa	arm				
Treasure	688				
Monument 🗌		OS G	rid E	289385	
Listed Building \checkmark 2	6.01.05	21775 OS G	rid N	177106	
		00 7 2010		And	

Ty Maen Farm is on the furthest boundary of the parish of St. Brides Major and although modernised the original fireplace can be seen in the living room and kitchen. The stone staircase rises above the fireplace. The entrance from outside is a narrow passage. Early C17 in origin the farmhouse comprises a three-unit, chimney-backing-on-the-entry house.