

Vale of Glamorgan County Treasures

Wenvoe



Heritage Lottery Fund Suite 5A, Hodge House, Guildhall Place, Cardiff, CF10 1DY



Directorate of Economic and Environmental Regeneration, Docks Office, Barry Dock, Vale of Glamorgan, CF63 4RT



Conservation and Design Team, Docks Office, Barry Dock, Vale of Glamorgan, CF63 4RT



CADW
Welsh Assembly Government
Plas Carew
Unit 5/7 Cefn Coed
Parc Nantgarw
Cardiff
CF15 7QQ



Barry Community Enterprise Centre Skomer Road, Barry CF62 9DA

Civic Trust for Wales

Civic Trust for Wales 3rd Floor, Empire House, Mount Stuart Square Cardiff CF10 5FN



The Penarth Society 3 Clive Place, Penarth, CF64 1AU

Vale of Glamorgan County Treasures

Foreword

For many years now the recording and protection afforded to the historic environment has been bound within the provisions of a number legislative Acts of Parliament. Indeed, the Vale of Glamorgan has over 100 Scheduled Ancient Monuments, over 700 Listed Buildings and 38 Conservation Areas that are afforded statutory protection by legislation.

However, this system of statutory recognition, by its nature, only takes account of items of exceptional significance. Often there are locally important buildings that although acknowledged not to be of 'national' or 'exceptional' importance, are considered key examples of vernacular architecture or buildings, which have an important local history. It is these buildings which are often the main contributors to local distinctiveness, but which have to date, remained un-surveyed and afforded little recognition or protection.

The original County Treasures project was published by the then South Glamorgan County Council in the late 1970's. It was conceived as a locally adopted inventory of 'special features' in the former County area.

However, as a result of local government restructuring, the changes to local authority boundaries, as well as changes in responsibilities and funding mechanisms the survey was never completed, and as a consequence was not comprehensive in its coverage.

In the three decades that have passed since the original survey was attempted, the loss of a number of local buildings and landmarks, and the redevelopment of unprotected sites make the County Treasures project as relevant today as it was then. This publication is the culmination of the efforts of many individuals and groups who have been generously giving of their knowledge, time and commitment over a nearly ten year period, and without whom the County Treasures project would never have been possible. To all those involved, I extend my heart felt thanks in recognition of a job well done.

We should be proud, therefore, that this version of the County Treasures survey is complete, robust and comprehensive. It is in another respect even more valuable than its predecessor, in that this Inventory has not been compiled by the local authority, but by the communities of the Vale themselves.

Each of the 27 community areas within the Vale were surveyed by a volunteer workforce of local people, teachers, history society members, local Councillors and other interested individuals, who gave willingly and freely of their time to reveal and record the very many items that could conceivably be of architectural and historic interest; and which, further to detailed scrutiny, research and qualification, were considered worthy of inclusion. This inventory, therefore, more than any other provides an account of what is considered of local importance by local people.

The complete Treasures Inventory contains some 1200 entries. It contains a schedule giving the name of each treasure, its description, its current means of statutory protection (where relevant), a grid reference, map and photograph.

This 2007 Inventory should not however be seen as a 'final product', and although it indeed provides an excellent account and record at a fixed point in time, it also provides a framework for future additions and amendments, as more or new buildings become apparent, new information or change occurs.

It is hoped that the Vale of Glamorgan County Treasures Inventory will serve several purposes:

- It will stimulate local, and wider interest, and promote care and maintenance of identified treasures.
- It will act as a valuable educational resource, perhaps allowing local schoolchildren to research locally as well as nationally significant events and buildings.
- It will ensure that treasures are fully regarded in the planning process where they are threatened by development pressures.
- It will stimulate protectionist policies within forthcoming development plans and perhaps the recognition of further areas for statutory designation.

The Vale of Glamorgan Council, Cadw, The Civic Trust for Wales, The Penarth Society, and The Vale Council for Voluntary Services have supported this project.

Every attempt has been made to ensure that this document is as accurate as possible. The survey was undertaken between 2002 and 2007.

All content is © copyright of the Vale of Glamorgan Council and all rights are reserved.

All maps are © Crown copyright and all rights are reserved. Published by the Vale of Glamorgan Council under Licence No. 100023424 2007.

Rhagair

Ers llawer o flynyddoedd bellach, mae'r gwaith o gofnodi ac amddiffyn yr amgylchedd hanesyddol yn cael ei reoli o dan amodau nifer o ddeddfau seneddol. Mae dros 100 o Henebion Rhestredig, dros 700 o Adeiladau Rhestredig a 38 o Ardaloedd Cadwraeth ym Mro Morgannwg sy'n cael eu hamddiffyn o dan y gyfraith yn y modd yma.

Serch hynny, mae'n anochel bod system fel hon sydd wedi'i seilio ar gydnabyddiaeth statudol, yn rhoi ystyriaeth i eitemau o bwysigrwydd eithriadol yn unig. Mae hynny'n golygu bod llawer o adeiladau lleol sydd, er nad oes ganddynt unrhyw statws cenedlaethol nac eithriadol, yn dal yn nodedig am eu pensaernïaeth frodorol neu'n bwysig i hanes yr ardal. Yn amlach na pheidio, dyma'r union adeiladau sy'n rhoi cymeriad i ardal er na ddaeth neb i'w hadolygu erioed ac nad oes ganddynt fawr o statws na chynlluniau ar gyfer eu gwarchod.

Hen Gyngor Sir De Morgannwg oedd yn gyfrifol am brosiect gwreiddiol Trysorau'r Sir a gyhoeddwyd ar ddiwedd y 1970au. Bwriad y prosiect oedd llunio rhestr leol o'r holl nodweddion arbennig rhwng ffiniau'r hen sir.

Serch hynny, bu ad-drefnu llywodraeth leol, newid ffiniau awdurdodau lleol a newid cyfrifoldebau staff a threfniadau nawdd yn rhwystr i'r gwaith, ac am na chafodd yr arolwg ei gwblhau erioed, mae'r rhestr yn bell o fod yn gyflawn.

Yn ystod y tri degawd ers cynnal yr arolwg gwreiddiol, mae nifer o adeiladau a nodweddion lleol amlwg wedi diflannu, a safleoedd diamddiffyn wedi'u datblygu, sy'n golygu bod y prosiect yn fwy perthnasol heddiw nag erioed. Ffrwyth ymdrech nifer o unigolion a grwpiau ymroddgar a fu'n rhoi'n hael o'u hamser a'u gwybodaeth am bron i ddeng mlynedd, yw'r cyhoeddiad hwn. Heb eu cymorth, ni fuasai'n bosibl cynnal prosiect Trysorau'r Sir o gwbl, a hoffwn ddiolch o galon i bawb am ddod i ben â'r gwaith mor dda.

Mae pob rheswm i ni fod yn falch o'r fersiwn cyflawn, cadarn a chynhwysfawr hwn o'r arolwg ar Drysorau'r Sir. Mae'n fwy gwerthfawr fyth na'r un flaenorol hefyd am mai cymunedau'r Fro eu hunain a fu'n ei lunio'n hytrach na'r awdurdod lleol.

Cafodd pob un o'r 27 cymuned yn y Fro ei hadolygu gan dîm gwirfoddol o bobl leol, athrawon, aelodau cymdeithasau hanesyddol, Cynghorwyr lleol a rhai eraill â diddordeb yn y maes. Rhoesant yn hael o'u hamser heb dâl er mwyn dod o hyd i'r holl eitemau a allai fod o ddiddordeb pensaernïol neu hanesyddol, a'u cofnodi. Cafodd y rhai teilwng eu hychwanegu at y rhestr ar ôl llawer o waith ymchwil ac archwilio manwl. Dyma'r rhestr felly sy'n adlewyrchu orau'r eitemau sydd o bwys gan bobl yn eu hardaloedd eu hunain.

Mae 1200 o eitemau i gyd ar y rhestr drysorau gyflawn. Mae pob cofnod yn cynnwys enw'r eitem, disgrifiad ohoni, y ddarpariaeth sydd ar gael o dan y gyfraith ar gyfer ei gwarchod (pan fo hynny'n berthnasol), cyfeirnod grid, map a llun.

Serch hynny, ni ddylid ystyried rhestr 2007 yn rhestr gyflawn o bell ffordd. Er ei bod yn adroddiad ardderchog ar y sefyllfa ar adeg benodol, mae'n bwysig ei gweld hefyd fel fframwaith ar gyfer addasu'r rhestr wrth i'r sefyllfa newid neu i adeiladau neu wybodaeth newydd ddod i'r golwg.

Rydym yn gobeithio y bydd rhestr Trysorau Sir Bro Morgannwg yn:

- ennyn diddordeb y gymuned leol a'r gymuned ehangach yn y trysorau hyn ac yn annog pobl i ofalu amdanynt a'u cadw mewn cyflwr da.
- helpu'n sylweddol gydag addysg plant ysgol drwy roi cyfle iddynt ymchwilio i ddigwyddiadau ac adeiladau sydd o bwys lleol yn ogystal â chenedlaethol.
- sicrhau bod pob ystyriaeth yn cael ei rhoi i'r trysorau wrth gynllunio pan fo perygl i waith datblygu amharu arnynt.
- atgyfnerthu'r polisïau gwarchod yn y cynlluniau datblygu nesaf a helpu i sicrhau bod mwy o ardaloedd yn cael eu dynodi'n statudol.

Mae Cyngor Bro Morgannwg, Cadw, Ymddiriedolaeth Ddinesig Cymru, Cymdeithas Penarth a Chyngor Gwasanaethau Gwirfoddol y Fro i gyd wedi cefnogi'r prosiect hwn..

Gwnaethpwyd pob ymgais i sicrhau bod y ddogfen hon yn fanwl gywir.

Mae pob map yn cael ei ddiogelu gan hawlfraint y Goron (H) a chedwir pob hawl. Cyhoeddwyd y ddogfen gan Gyngor Bro Morgannwg o dan Rif Trwyddedu 100023424 2007.

List of Contributors

Steering Group Ray Caple (Chairman)

Audrey Poole

Graham Robertson

Richard Cole Nick Lloyd Gareth Kiddie

Community Volunteer Correspondent

Barry Alun Thomas

Gerald Gracey-Cox

Peta Goodwin
Paul Goodwin

Colwinston Robert Gwyn Thomas

Cowbridge Stan Lane

Dinas Powys Dr.Peter Elmes

Betti Digby

Robin Digby

Ewenny Cllr.Guy Shackell

Cllr.Lyn Ware

Llancarfan John Gunson

Llandough Cllr.Michael Edwards

Cllr.Brian Hill

Llandow Robert Gwyn Thomas

LlanfairHilary ThomasLlanganRay CapleLlanmaesNigel WilliamsLlantwit MajorVivian Kelly

Lyn Rees

Michaelston-le-Pit Joanne Powell
Penarth Dr.Sam Romaya

Audrey Poole
Bill Simpson
Diana Mead
Mike Evans

Pendoylan Dr.Edward Coles

Dr.Lisa Coles

Penllyn Ray Caple

Brian Gillard Cathie Brooks

Ann Jarvis

Peterston-super-Ely Dennis Nottage

Mike Ponting

Rhoose Barry Atkinson St.Athan Barry Atkinson

St.Brides Major Cllr.Pat Bevan Morgan

Cllr.Kathleen Mepham
Cllr.Peter Mepham

St.Donats John Morgan
St.Georges & St.Brides Maureen Glover
St.Nicholas Wendy Lowe

Suzanne Palmer

Sully Cllr.Raymond Cox

Cllr.Janice Bolland

Welsh St.Donats Liam Ginn

Vicky Pearce

Wenvoe Stephen Jones

Wick Cllr.Philip Thomas

Pauline Thomas

Other contributors Lindsay Cuddy

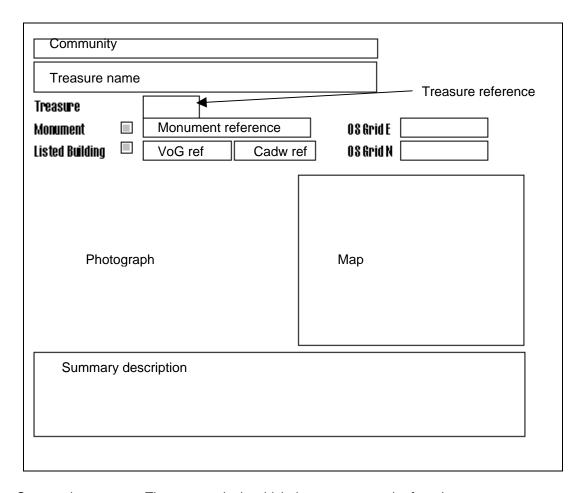
Sue Gell

Oliver Leonard Gareth Scott Bev Searle

Peter D J Thomas

Janet West Chris Williams

Explanation of entries



Community The community in which the treasure can be found

Treasure Name The name of the treasure. This is broken down to include the locality,

the street and the individual building where applicable.

Treasure Unique reference number for each treasure.

Reference

Monument Reference number given to scheduled monuments by Cadw.

Listed Building Reference numbers given to listed buildings by the Vale of Glamorgan

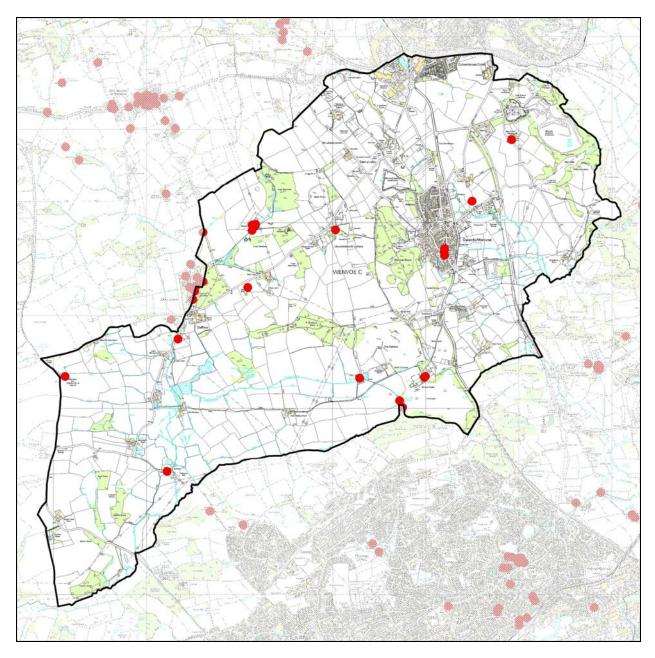
Council and Cadw.

OS Grid The eastings and northings of each treasure.

Photograph A photograph of each treasure.

Map A map of each treasure.

Summary A brief description of each treasure. Description



Wenvoe

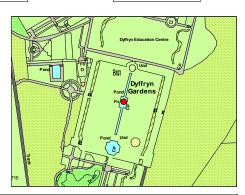


Wenvoe	
Dyffryn - Dyffryn Gardens - Fountain to South (Partly in St. Nicholas and Bonvilston Community)	

Treasure 2215
Monument

 OS Grid E 309516 **OS Grid N** 172260





Oriental-style ornamental fountain. Large, Chinese style, bronze fountain. Scalloped cup with dragon, from whose mouth water flows, and lion's faces below. The whole has a gadrooned base.

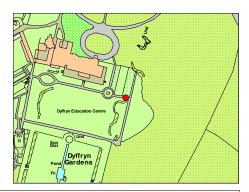
Wenvoe

Dyffryn - Dyffryn Gardens - Lion Steps

Treasure 2217

OS Grid E 309600 **OS Grid N** 172350





A flight of 10 concrete steps leading from the formal terrace and lawns immediately South of the house, in particular the Panel Garden and Shrubbery South East of the house, to the more informal East garden, with its woodland, rock and heather gardens. Steps are shallow, with side kerbs, and flanked at top by recumbent lions in artificial stone.

Wenvoe

Dyffryn - Dyffryn Gardens - Lower South Terrace (Partly in St. Nicholas and Bonvilston Community)

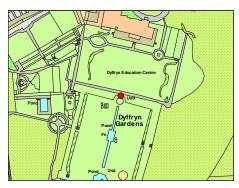
Treasure 2216

Monument

 OS Grid E 309520







Terrace, mainly of limestone, some reconstituted stone, comprising a low coursed rubble retaining wall with balustrade, either side of a central exedra.

Wenvoe

Listed Building

Dyffryn - Dyffryn Gardens - Vine Walks and Kiosks

Treasure 2218

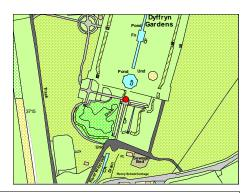
Monument ___

⊻ 24.18.00 26990

OS Grid E 309500

OS Grid N 172180

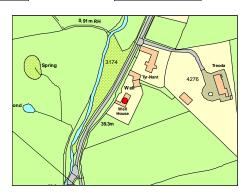




Vine Walk or Pergola consists of nine pairs of concrete piers on plinths on East side, six on West side with intersecting iron hoops arranged diagonally and supported by imposts.

Wenvoe						
Dyffryn - Well	Hous	se				
Treasure		2219				
Monument					OS Grid	E 309330
Listed Building	✓	24.13.00		26991	OS Grid	N 171740





An C18 cottage retaining it's historic fabric including a thatched roof. Of limewashed and painted stone rubble; steep-pitched roof with end stacks.

Wenvoe				
St. Lythans - F	Burial	Chamber		
Treasure		2377		
Monument	✓	21/2030/GM008 (GLA) G	OS Grid E	310087
Listed Building			OS Grid N	172299



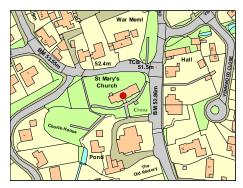


A long cairn, or barrow, c.27m by 11m and 1m high. At the East end, immediately behind a presumed forecourt area, is a megalithic structure composed of a 'cove' of three uprights, open to a presumed forecourt to the East, capped by a further megalith.

Wenvoe						
	Churc	h of St. Lythan				
-						
Treasure		1172				044000
Monument					OS Grid E	311029
Listed Building	✓	24.01.00		13635	OS Grid N	172921
Train .				Ponds Note that the state of t	9500 g	St Lythans (Church St Lythans (Liwyneliddon)
including porc	h, beli		nd E windo	w. List of inc	umbents fr	and Seddon c 1861, rom 1400. Large Tudor e.
Wenvoe						
Wenvoe - Alp	s Farı	m				
Treasure Monument Listed Building		1495			OS Grid E OS Grid N	312920 173890
					BM 67.97m	Alpa Court (mana) Figs Farm 66.4m
Alps Farm, a r	egion	al house with c	entral and	gable chimn	eys and lo	bby-entry.

Wenvoe					
Wenvoe - Chu	ırch c	of St. Mary			
Treasure		1497			
Monument				OS Gri	JE 312195
Listed Building	✓	24.02.00	13643	OS Gri	172689





Medieval church, thought to be C13, but very heavily restored in 1869, and main fabric and fittings mostly of this date. John Wesley is recorded as preaching in the church nine times in the mid C18 at the invitation of the then rector. The fine monuments are to the families of Wenvoe Castle, the Thomas family in the C17 and early C18, the Birt and Jenner families in the later C18 and C19. According to John Newman, the C17 Thomas monument, of especially fine quality, is strongly influenced by Nicholas Stone. Three generations of Jenners were rectors in C19. The churchyard gateway was erected in 1930 in memory of Laura Jenner the last inhabitant of Wenvoe Castle; it was designed by diocesan architect Harry Teather.

Wenvoe
Wenvoe - Telephone Call-Box on the Village Green

1171 **Treasure OS Grid E** 312201 Monument 24.03.00 13429 172720 **Listed Building**





K6 type square, red kiosk of cast-iron construction to the standard design of Giles Gilbert Scott.

Wenvoe
Wenvoe - The Old Rectory (Nursing Home)

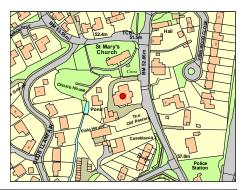
 Treasure
 2220

 Monument
 □

 Listed Building
 ✓
 24.08.00
 26992

OS Grid E 312186 **OS Grid N** 172623





Large former rectory in Regency style. Formerly the home of Professor Richard Atkinson, the eminent C20 archaeologist. Converted to a residential care home late C20. Walls of main range of unpainted roughcast with ashlar and stucco dressings; shallow-pitched hipped Welsh slate roof with overhanging eaves and tall, narrow, rendered lateral and other stacks.

Wenvoe

Wenvoe - Wenvoe Castle - Former Coach House and Stables
(Now Golf Club)

 Treasure
 2221

 Monument
 □

 Listed Building
 ✓

 24.10.00
 26993

 OS Grid F
 311980

 OS Grid N
 171330





A quadrangular stable yard with buildings on three sides and an alcove terrace built into the hillside on the fourth. Built of coursed dressed stone with ashlar dressings. The main house was built to designs of Robert Adam for Peter Birt in 1776-7 but it was mostly demolished in C20 (though the surviving East pavilion forms the centre bay of the present club-house for Wenvoe Castle Golf Club). The stable courtyard, which is North of the house and attached to the rear of the former East pavilion, is attributed to Henry Holland, who was working at Cardiff Castle in the late 1770s and is contemporary with the Adam house of 1776-7.

Wenvoe					
Wenvoe - Wenvoe Wall, West Range	Castle - Former Walled	Kitchen Garde	en		
Treasure	2222				
Monument			OS Grid E	311990	
Listed Building 🔽	24.11.00	26994	OS Grid N	171360	
		W	Club House envoe Castle	he Walled Garden	

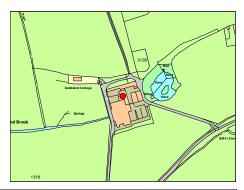
A walled garden was associated with the original C16-17 house under Edmund Thomas. Sir Edmund Thomas, third baronet, further developed this area between 1733 and 1767, and it was again remodelled during the occupancy of the Birts and Jenners during C19, the original walled compartments being replaced by one large kitchen garden as depicted on the 1878 OS map. Wall of coursed rubble with flat coping with mostly brick inner face extending opposite stable entrance frontage. Some low blocked openings visible on inner face and one segmental brick arched doorway. Some of the former kitchen garden buildings have been converted to housing.



The survival of the bones of a landscape park and gardens of the mid to late C18. The mid C18 rococo landscaping in Bears Wood, where the remains of a grotto and serpentine canal survive, is of particular interest. Earlier remains include the house platform and probably the terrace behind it, known as the 'Green'. The mid C18 shrubbery, nursery, walled gardens and long walk may also be adaptions of earlier garden features. Listed Grade II in Register of Landscapes, Parks and Gardens of Special Interest in Wales.

Wenvoe					
Outlying - Gol	dslan	d Farm - Barn			
Treasure		2224			
Monument				OS Grid E	311280
Listed Buildina	✓	24.12.00	26996	OS Grid N	171330





A planned early-mid C19 farmyard which reflects current theories of agricultural improvement. The large scale of the barn indicates the prosperity of the area which resulted from increased crop yields. The barn is orientated North / South with double doors East / West in the centre of a large farmyard surrounded by contemporary low farm ranges. Of narrow stone rubble with dressed stone voussoirs and quoins and Welsh slate roof.

Wenvoe					
Outlying - Gre	ave R	ound Barrow			
Treasure		2375			
Monument	✓	21/2207/GM183	(GLA)	OS Grid E	312496
Listed Building				OS Grid N	173226





A sub-rectangular mound, 17m NE-SW by 14m & 1.0m high, possibly set in the SE part of a sub-rectangular enclosure, c.30m square. The hummocky nature of this vicinity is suggestive of quarrying activity. 50m to the S are the apparent remains of a rectangular structure.

Wenvoe						
Outlying - Lidn	nore F	armhouse				
Treasure		2223				
Monument					OS Grid E	309220
Lieted Ruildina	✓	24.14.00		26995	N hira 20	170320





Farmhouse probably with an early C18 origin, refurbished in C19. Also known as Lydmore. Former farm ranges on other side of lane, shown on Tithe Map of 1842, now converted to dwellings. Walls of limewashed rubble, Welsh slate roof with four corniced brick ridge and end stacks.

Wenvoe					
Outlying - Nan	t Brai	n Farmhouse			
Treasure		1173			
Monument				OS Grid E	310164
Listed Building	✓	24.04.00	19890	OS Grid N	172964





Two-storey farmhouse, rendered over local stone, slate roofs, rectangular rendered chimneys. The house has probably late C18 / early C19 origins.

Wenvoe					
Outlying - Nant Brai	n Farmhouse - Ag	ıricultural Rar	nge		
Treasure	1174				
Monument			OS Gric	dE 310134	
Listed Building 🔽	24.05.00	198	91 OS Gri c	d N 172976	
	MI				Pond Missran arm

Long range of agricultural buildings in four sections stepping down slope of farmyard. Built of local grey rubble. Probably C18 and early C19. Converted to residential use.

Wenvoe

Outlying - Nant Bran Farmhouse - Former Bull Shed

Treasure
1176

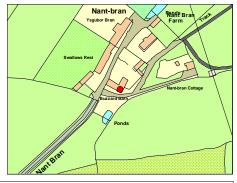
Monument
□

Listed Building
24.07.00

19893
0S Grid N

172915





Single storey agricultural building, local rubble, and slate roof. Early-to-mid C19. Said to have formerly been bull shed. Converted to residential use.

Wenvoe		
Outlying - Nant Bran	Farmhouse - Outbuilding to North	
Traccura	1175	

 Treasure
 1175

 Monument
 □

 Listed Building
 ✓
 24.06.00
 19892

OS Grid E 310170 **OS Grid N** 172982





Lofted agricultural building in local rubble (partly rendered), slate roof. Early-to-mid C19. Converted to residential use.

Wenvoe

Listed Building

Outlying - Roman Site 340m SE of Whitton Crossroad

Treasure 2376

OS Grid E 308124 **OS Grid N** 171328

Settlement and ROMAN VILLA (sites of)



A sub-rectangular ditched & banked enclosure, about 65m square, having an East facing entrance: excavation between 1956-70 revealed a complex structural sequence, opening with circular & rectangular timber structures, these being superceded by a sequence of stone-founded rectangular buildings; the material assemblage pointed to occupation from around 50BC to the 4th century AD. The central enclosure was set within a round-angled rectilinear ditched circuit, at least about 175m north-south by 110m, possibly fronted by further ditch-lines before the entrance on the East.